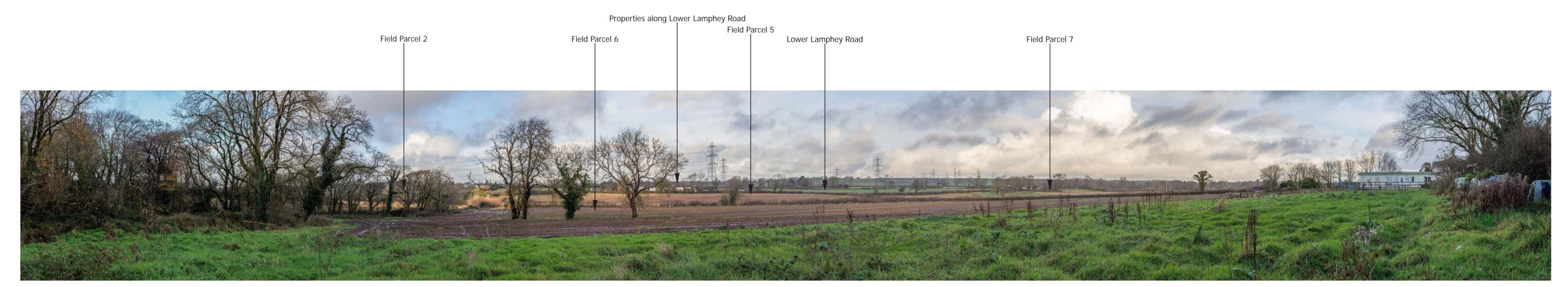
APPENDIX 7.2 SITE APPRAISAL PHOTOGRAPHS



Site Appraisal Photograph A: View northwest from Alleston Farm towards Lower Lamphey Road




Site Appraisal Photograph B: View north from Alleston Farm towards Lower Lamphey Road



Site Appraisal Photograph C: View east from PRoW 32/52/1 towards Alleston Farm





Site Appraisal Photograph D: View east from PRoW 32/51/2 towards Alleston Farm



Site Appraisal Photograph E: View north west from PRoW 32/51/1 towards Merlin's Cross



Site Appraisal Photograph F (i): View east from PRoW 32/51/1 towards Alleston Farm


Project number: Project Name: 333100437 Alleston Solar Farm



Site Appraisal Photograph F (ii): View north west from PRoW 32/52/1 towards Merlin's Cross



Site Appraisal Photograph G:View north east from PRoW 32/52/1



Site Appraisal Photograph H: View east from Field 1

Project number: Project Name:

333100437 Alleston Solar Farm Date Taken:

Visualisation Type:






Site Appraisal Photograph I: View south east off from PRoW 32/51/1 towards Alleston Farm



Site Appraisal Photograph J: View south east from PRoW 32/51/1 towards Alleston Farm



Site Appraisal Photograph K: View west from PRoW 32/51/2

Project number: Project Name:

333100437 **Alleston Solar Farm** Date Taken:

Visualisation Type:



Site Appraisal Photograph L: View north from PRoW 32/51/2

