


Extent of 53.5° planar panorama

Drum Hollistan 2 - 3.17km

OS reference:



Wireline Drawing - Proposed Ackron Turbines Shown In Red

Figure: 6.14a Viewpoint 3: A836 Reay

Ackron Wind Farm Environmental Impact Assessment Report







Date and time:





Dounreay Tri - 11.22km



Wireline Drawing



OS reference:
Eye Level:
Direction of view:
Distance to Development:

296635 964825 22m AOD 336° 4.91km

Horizontal field of view: Principal distance: (90° cylindrical projection) Camera: 812.5mm Lens:

 Camera:
 Nikon D610

 Lens:
 50mm (Nikon AF 50mm f/1.4)

 Camera height:
 1.5m AGL

 Date and time:
 18/04/2019 09:47







Hill of Lybster - 7.43km

Forss I - 7.13km

Forss II - 7.08km

Baillie - 5.35km

hhhhhh hu , hu

Wireline Drawing

Figure: 6.14c Viewpoint 3: A836 Reay









OS reference: Eye Level: Direction of view:





Limekiln Exension - 3.97km

Limekiln Resubmission - 3.40km



Wireline Drawing



OS reference:
Eye Level:
Direction of view:
Distance to Development:

296635 964825 22m AOD 156° 4.91km Horizontal field of view: Principal distance: (90° cylindrical projection) Camera: 812.5mm Lens: Camera h

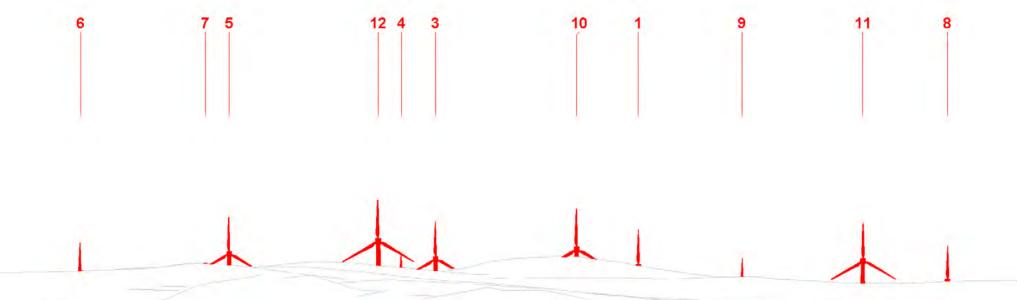
Date and time:

Nikon D610 50mm (Nikon AF 50mm f/1.4) 1.5m AGL 18/04/2019 09:47





Figure: 6.14d Viewpoint 3: A836 Reay



Wireline

Figure: 6.14e Viewpoint 3: A836 Reay

**Ackron Wind Farm Environmental Impact Assessment Report** 



Camera height:

Date and time:

View flat at a comfortable arm's length



OS reference:
Eye Level:
Direction of view:
Distance to Development:

296635 964825 22m AOD 246° 4.91km

Correct printed image size:

Horizontal field of view:
Principal distance:
Paper size:

53.5° (planar projection) Camera: 812.5mm Lens: 841 x 297 mm Camera he 820 x 260 mm Date and t

Camera height:

Date and time:

Nikon D610 50mm (Nikon AF 50mm f/1.4) 1.5m AGL 18/04/2019 09:47



Figure: 6.14f Viewpoint 3: A836 Reay