



Wireline Drawing



OS reference:
Eye Level:
Direction of view:
Distance to Development:


315559 960082 Horizontal field of view: 66m AOD Principal distance: 278° 23.48km (90° cylindrical projection) Camera: 812.5mm Lens:


n) Camera: Lens: Camera height: Date and time: Nikon D610 50mm (Nikon AF 50mm f/1.4) 1.5m AGL 15/07/2020 09:51

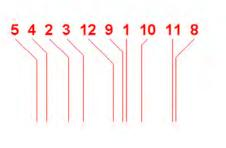


Wind Farm Status Turbine Colour Key









Wireline

Figure: 6.23e
Viewpoint 12: A9 A822 Junction, Georgemas

Ackron Wind Farm Environmental Impact Assessment Report



View flat at a comfortable arm's length



Eye Level:
Direction of view:
Distance to Development:

315559 960082 66m AOD 275.8° 23.48km

Horizontal field of view:
Principal distance:
Paper size: Correct printed image size:

53.5° (planar projection) Camera: 812.5mm Lens: 841 x 297 mm Camera he 820 x 260 mm Date and t Camera height: Date and time: Nikon D610 50mm (Nikon AF 50mm f/1.4) 1.5m AGL 15/07/2020 09:51



Figure: 6.23f
Viewpoint 12: A9 A822 Junction, Georgemas