
	8	11
		1
Vireline		
Vireline		
	SARCUS Statkraft MVGLA	



OS reference: Eye Level: Direction of view: Distance to Development: 1.70km

289341 963084 11.25m AOD 105°

Horizontal field of view: Principal distance: Paper size: Correct printed image size: 820 x 260 mm

90° (planar projection) 812.5mm 841 x 297 mm

View flat at a comfortable arm's length

OS reference: Eye Level: Direction of view: Distance to Development: 289027 961914 12.25m AOD 75.91° 1.94km Horizontal field of view: Principal distance: Paper size: Correct printed image size:

90° (planar projection) 812.5mm 841 x 297 mm 820 x 260 mm

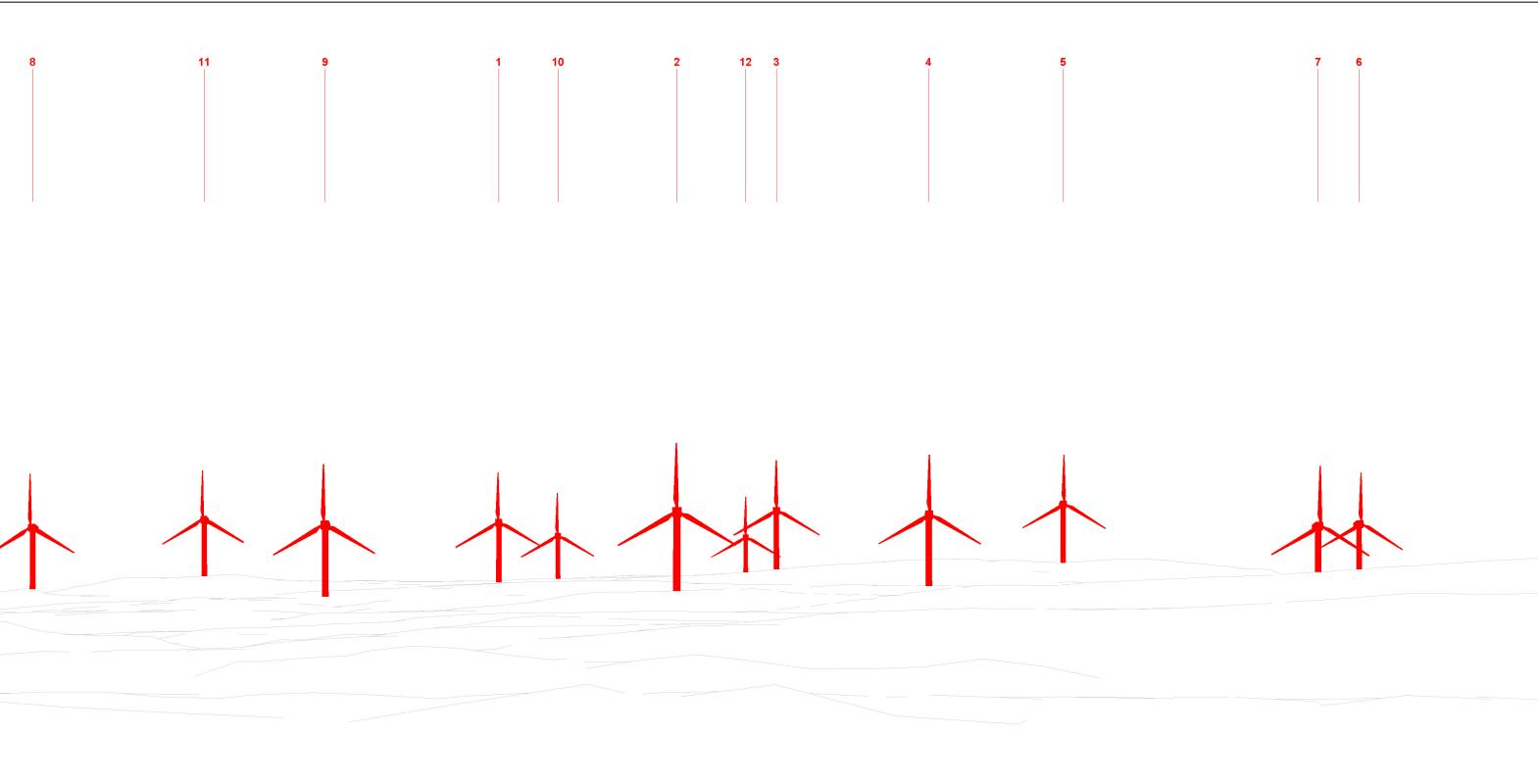




Figure: 6.28b Property 2: Kirkton Farm

Ackron Wind Farm Environmental Impact Assessment Report

OS reference: Eye Level: Direction of view: Distance to Development: 289027 961708 9.5m AOD 71.52° 2.01km Horizontal field of view: Principal distance: Paper size: Correct printed image size: 90° (planar projection) 812.5mm 841 x 297 mm 820 x 260 mm






Figure: 6.28c Property 4: Ar Dachaidh

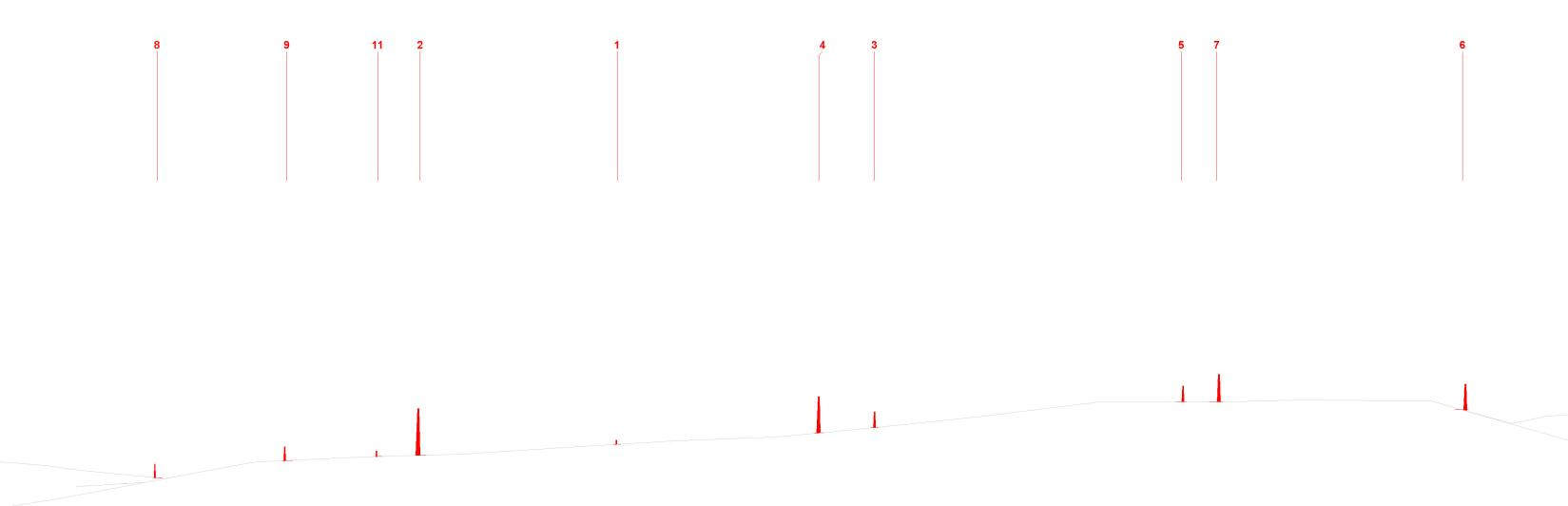
Ackron Wind Farm Environmental Impact Assessment Report



Figure: 6.28d Property 5: Hew House by Loch Earacha



Ackron Wind Farm Environmental Impact Assessment Report



OS reference: Eye Level: Direction of view: Distance to Development:

289850 960940 21.5m AOD 45.59° 1.62km

Horizontal field of view: Principal distance: Paper size: Correct printed image size: 820 x 260 mm

90° (planar projection) 812.5mm 841 x 297 mm

View flat at a comfortable arm's length