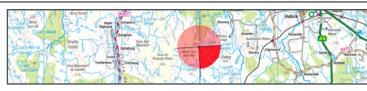





Ackron Wind Farm Environmental Impact Assessment Report



Distance to Development:





Wireline Drawing

OS reference: Eye Level: Direction of view: Distance to Development:

299851 955055 292m AOD 221° 10.57km

Horizontal field of view: Principal distance:

(90° cylindrical projection) Camera:

Date and time:

Nikon D610 50mm (Nikon AF 50mm f/1.4) 1.5m AGL 07/07/2020 12:31



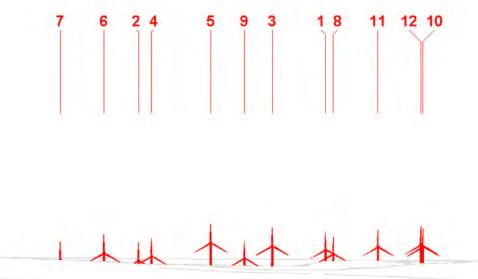
Wind Farm Status Turbine Colour Key





Figure: 6.30d
Viewpoint 19: Beinn nam Bad Mor - Wild Land Area

Ackron Wind Farm Environmental Impact Assessment Report



Wireline

Figure: 6.33e Viewpoint D: Beinn nam Bad Mor - Wild Land Area

Ackron Wind Farm Environmental Impact Assessment Report



View flat at a comfortable arm's length



OS reference:
Eye Level:
Direction of view:
Distance to Development:

299851 955055 292m AOD 311° 10.57km

Nikon D610 50mm (Nikon AF 50mm f/1.4) 1.5m AGL 07/07/2020 12:31

SARCUS Statkraft MVGLA

Figure: 6.33f
Viewpoint D: Beinn nam Bad Mor - Wild Land Area

Ackron Wind Farm Environmental Impact Assessment Report