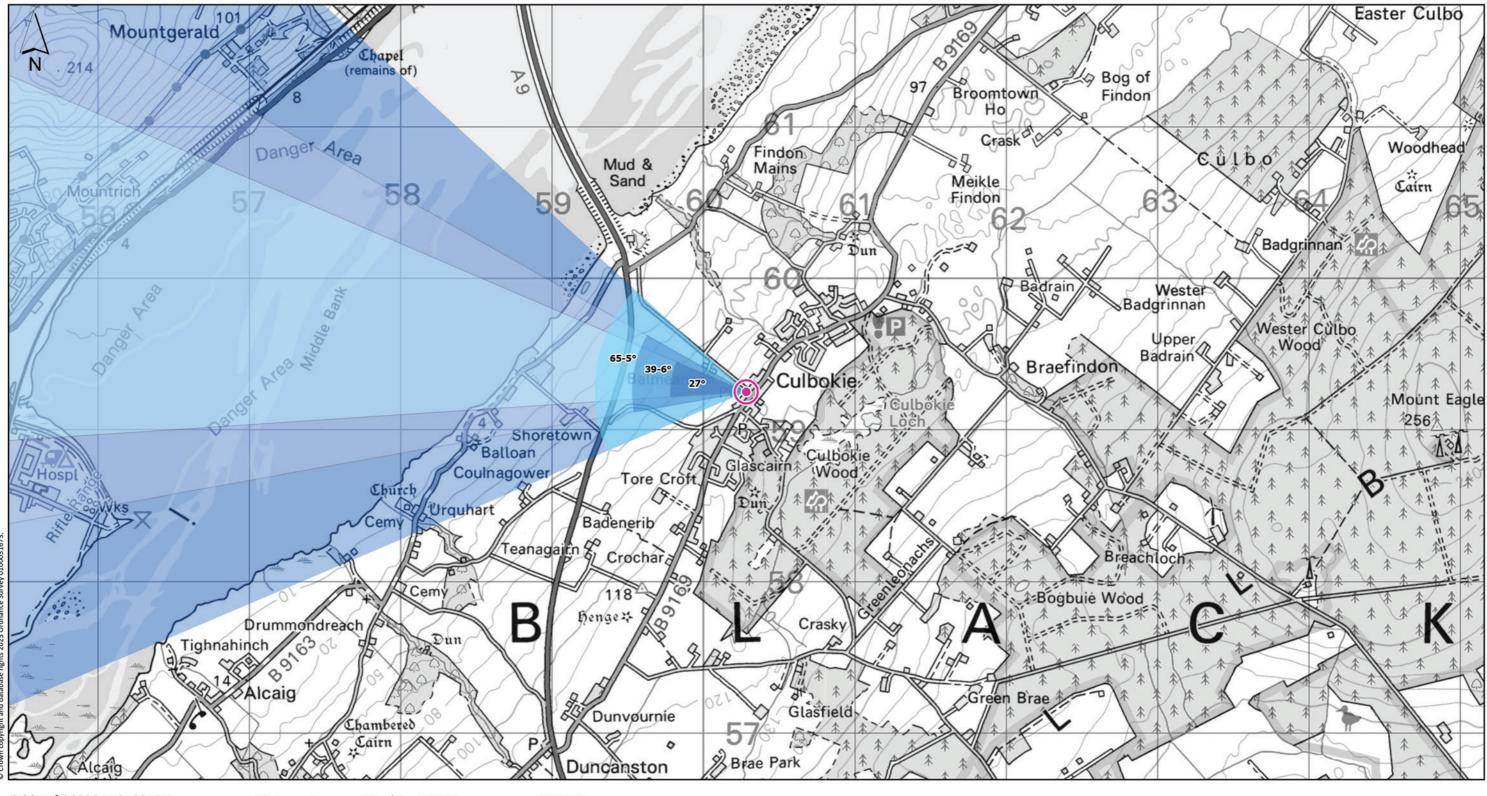
VIEWPOINT 14: Culbokie



Grid Ref:260284E 859249N

Distance to nearest turbine:16966m

AOD:93m

Viewpoint description: This viewpoint is located in the rear car park of the Culbokie Inn.

THC Figure 7.62: Viewpoint 14: Culbokie

Carn Fearna Wind Farm

- Extent of 50mm single frame image -



Viewpoint 14: Culbokie


Distance to nearest turbine: 16.97km Camera: Canon EOS 6D Focal length: 50mm vertical (27°) x 28mm horizontal (65.5°) Camera height: 1.5m Date: 07.03.2024 Time: 11:20

The images contained on this page and the following two pages are not representative of scale and distance from the actual Viewpoint and show the wind farm development in its wider landscape context only.

IMAGES FOR LANDSCAPE ASSESSMENT




Viewpoint 14: Proposed Wireline





Viewpoint 14: Cumulative Wireline. Application turbines in red, operational / under construction in blue, consented in purple and application in orange. Proposed Development (17km)

Fairburn (18.9km)





Viewpoint 14: Culbokie

Distance to nearest turbine: 16.97km Camera: Canon EOS 6D

When viewed at a comfortable arm's length (approx. 500mm), this printed image is representative of our detailed central vision, but is not representative of scale and distance.

IMAGES FOR VISUAL IMPACT ASSESSMENT

Focal length: 50mm Camera height: 1.5m Date: 07.03.2024 Time: 11:20



Viewpoint 14: Culbokie This image should be viewed at a comfortable arm's length (approx. 500mm).

Distance to nearest turbine: 16.97km Camera: Canon EOS 6D Focal length: 75mm Camera height: 1.5m Date: 07.03.2024 Time: 11:20

IMAGES FOR VISUAL IMPACT ASSESSMENT