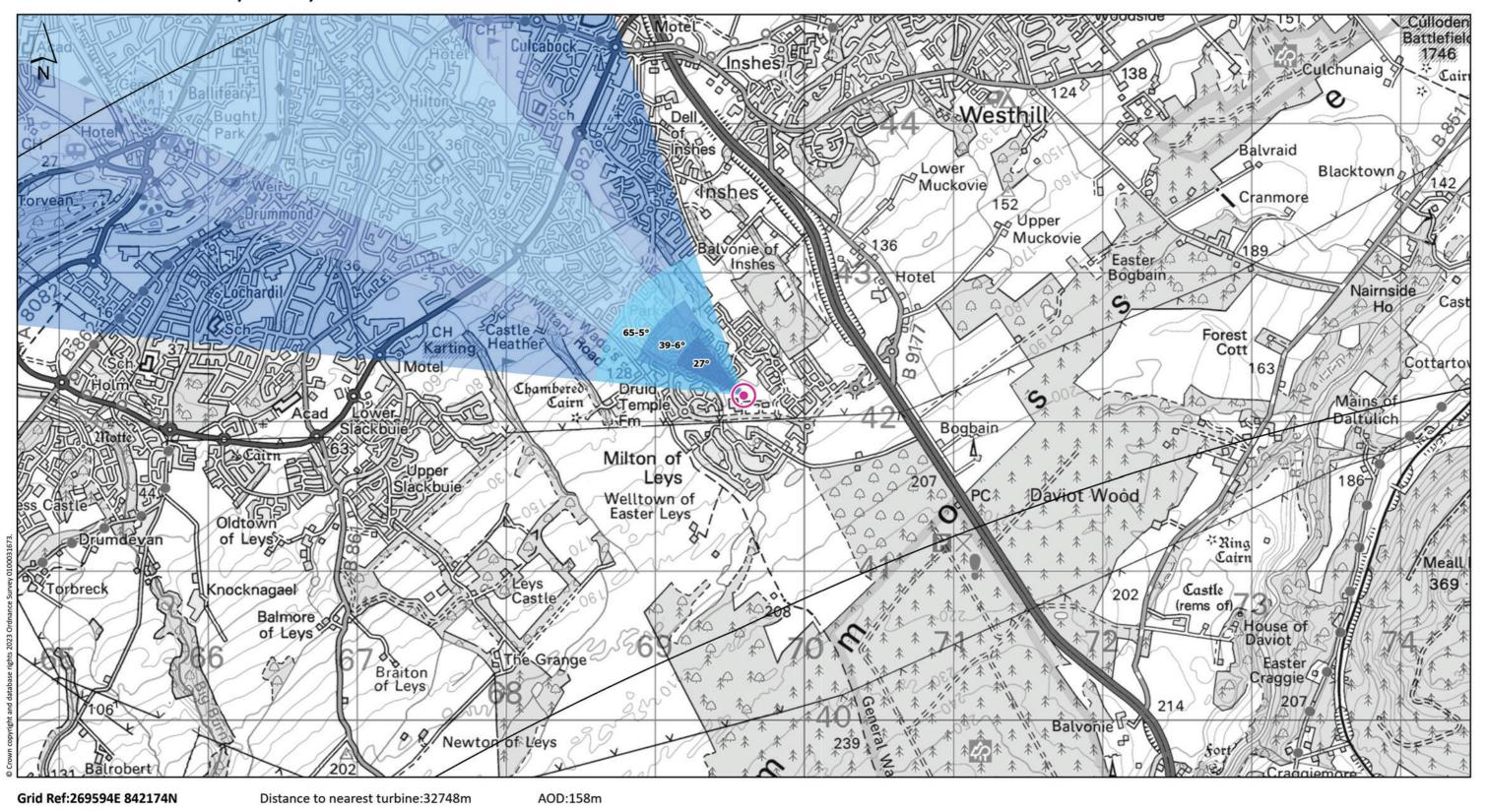
VIEWPOINT 18: Milton of Leys Primary School



Viewpoint description: This viewpoint is located in the parking area immediately to the north of Milton of Leys Primary School on the southern edge of Inverness.

THC Figure 7.66: Viewpoint 18: Milton of Leys Primary School

Carn Fearna Wind Farm

- Extent of 50mm single frame image -



Viewpoint 18: Milton of Leys Primary School

Distance to nearest turbine: 32.75km

Camera: Canon EOS 6D Focal length: 50mm vertical (27°) x 28mm horizontal (65.5°) Camera height: 1.5m


Date: 06.03.2024

Time: 12:05

The images contained on this page and the following two pages are not representative of scale and distance from the actual Viewpoint and show the wind farm development in its wider landscape context only.



Viewpoint 18: Proposed Wireline





Viewpoint 18: Cumulative Wireline. Application turbines in red, operational / under construction in blue, consented in purple and application in orange.

Fairburn (28.5km)
Auchmore (23.2km)
Auchmore 2 (22.9km)

Proposed Development (32.7km)

Corriemoillie (42.4km)


Lochluichart (43.6km) Kirkan (41km)

Lochluichart Extension (44.7km)

Lochluichart Extension II Variation (44.4km)

Abhainn Dubh (28.2km)

Novar (31.8km)
Novar Extension (32km)





Viewpoint 18: Milton of Leys Primary School



Viewpoint 18: Milton of Leys Primary School