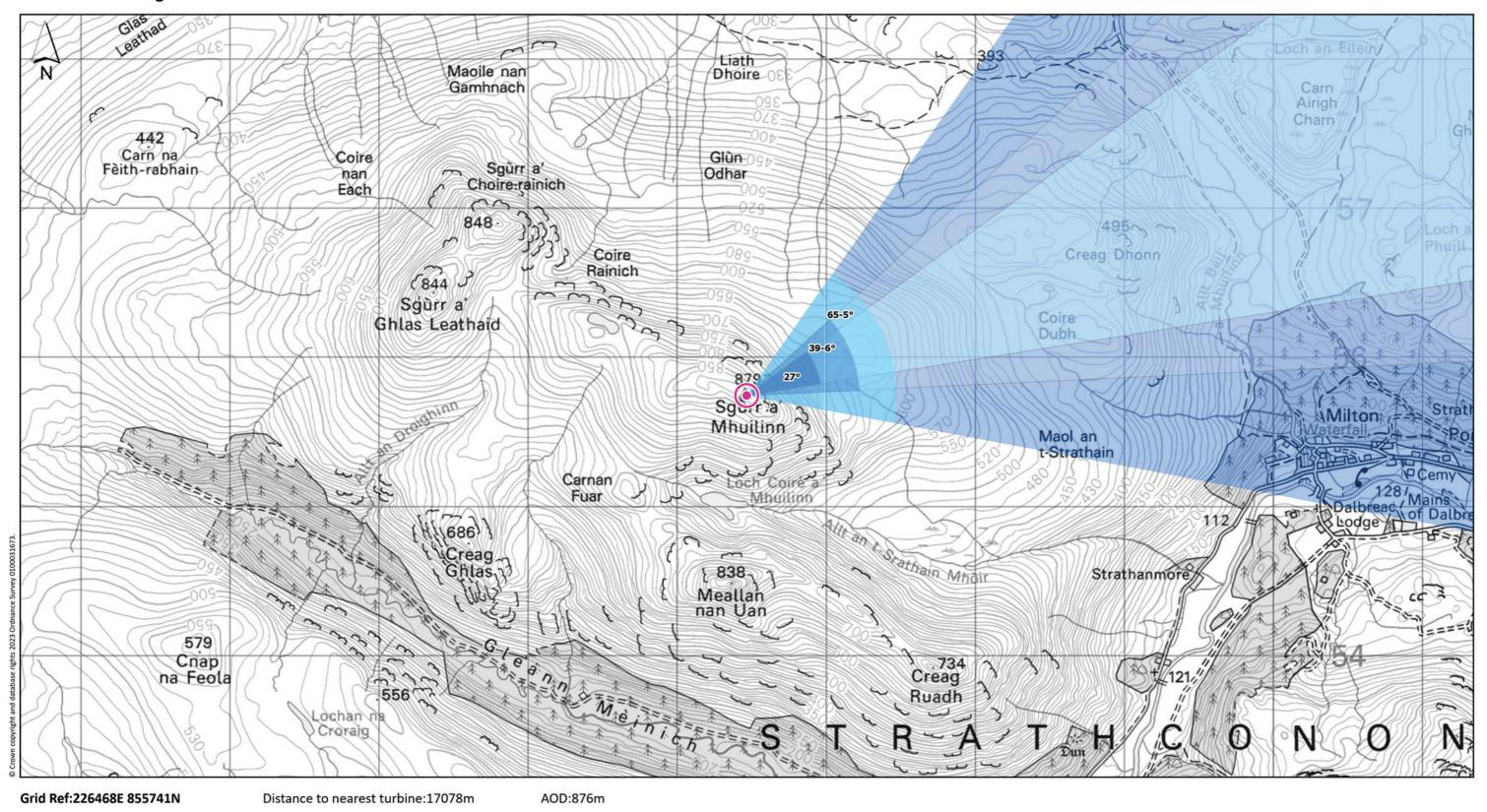
VIEWPOINT 29: Sgùrr a' Mhuilinn



Viewpoint description: This viewpoint is located at the summit of Sgùrr a' Mhuilinn, on the northern side of Strathconon. The route can be found on https://www.walkhighlands.co.uk

THC Figure 7.77: Viewpoint 29: Sgùrr a' Mhuilinn

Carn Fearna Wind Farm

-Extent of 50mm single frame image -



Viewpoint 29: Sgùrr a' Mhuilinn

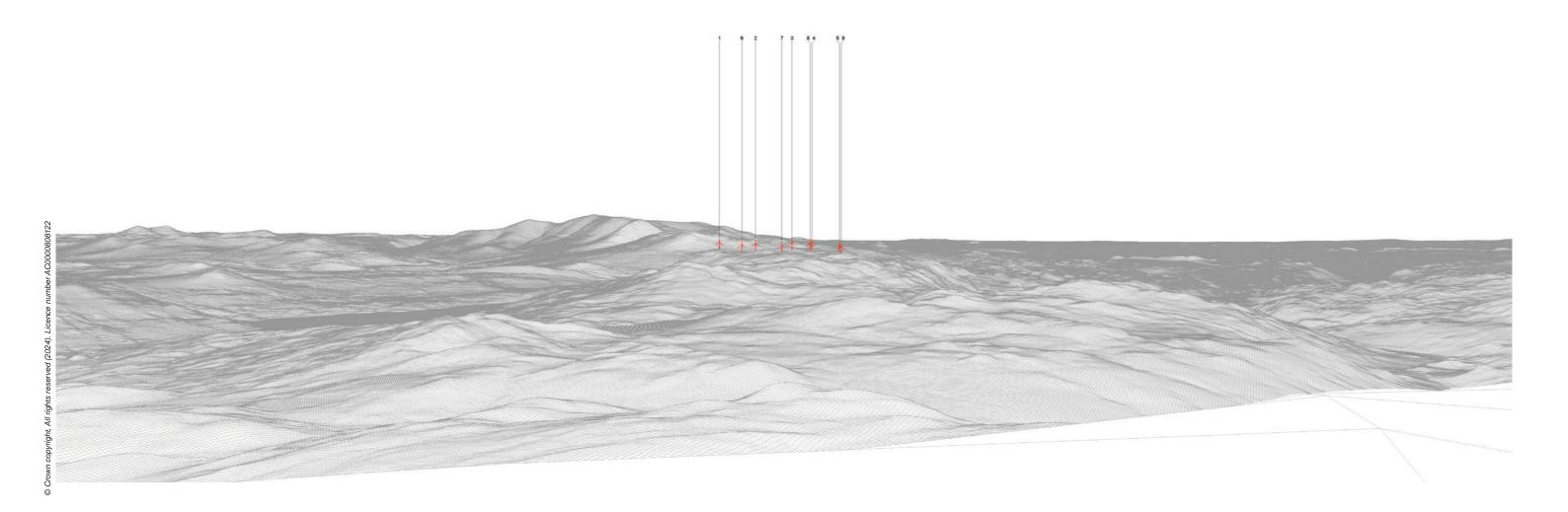
Distance to nearest turbine: 17.08km Camera: NIKON Z 6\_2 Focal length: 50mm vertical (27°) x 28mm horizontal (65.5°) Camera height: 1.5m

Date: 16.09.2024 Time: 10:45

The images contained on this page and the following two pages are not representative of scale and distance from the actual Viewpoint and show the wind farm development in its wider landscape context only.



Viewpoint 29: Proposed Wireline






Viewpoint 29: Cumulative Wireline. Application turbines in red, operational / under construction in blue, consented in purple and application in orange.

Kirkan (14.8km)

Corriemoillie (12.7km)

Proposed Development (17.1km)

Abhainn Dubh (28.8km)





Viewpoint 29: Sgùrr a' Mhuilinn



Viewpoint 29: Sgùrr a' Mhuilinn