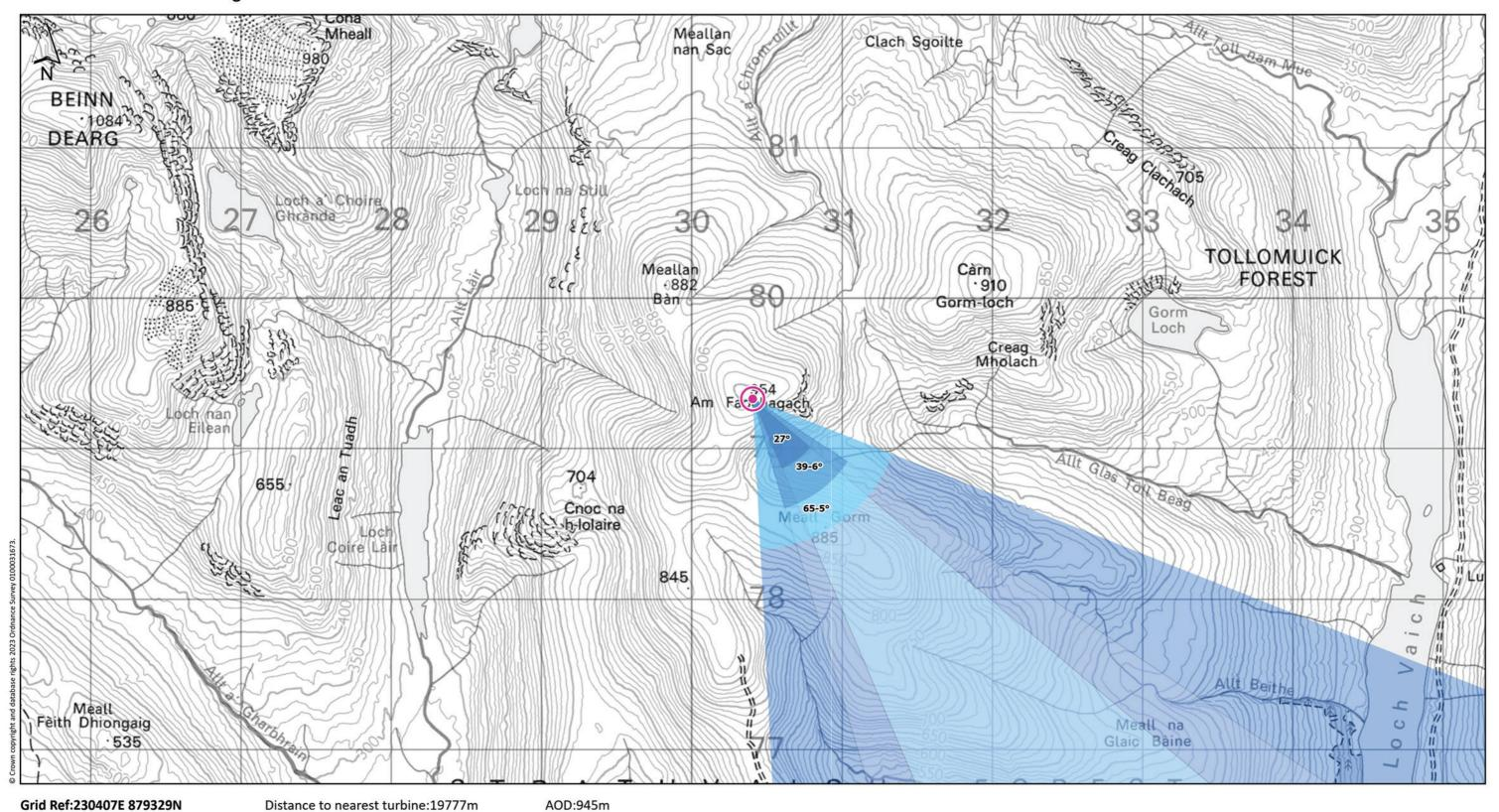
VIEWPOINT 32: Am Faochagach



Viewpoint description: This viewpoint is located close to the summit of Am Faochagach, which is north of Loch Glascarnoch. The viewpoint has been located slightly to the south-east of the summit in order to allow a clear and open view in the direction of the Proposed Development without screening by landform in the foreground. The route can be found on https://www.walkhighlands.co.uk

THC Figure 7.80: Viewpoint 32: Am Faochagach

Carn Fearna Wind Farm

-Extent of 50mm single frame image —



Viewpoint 32: Am Faochagach

Distance to nearest turbine: 19.78km

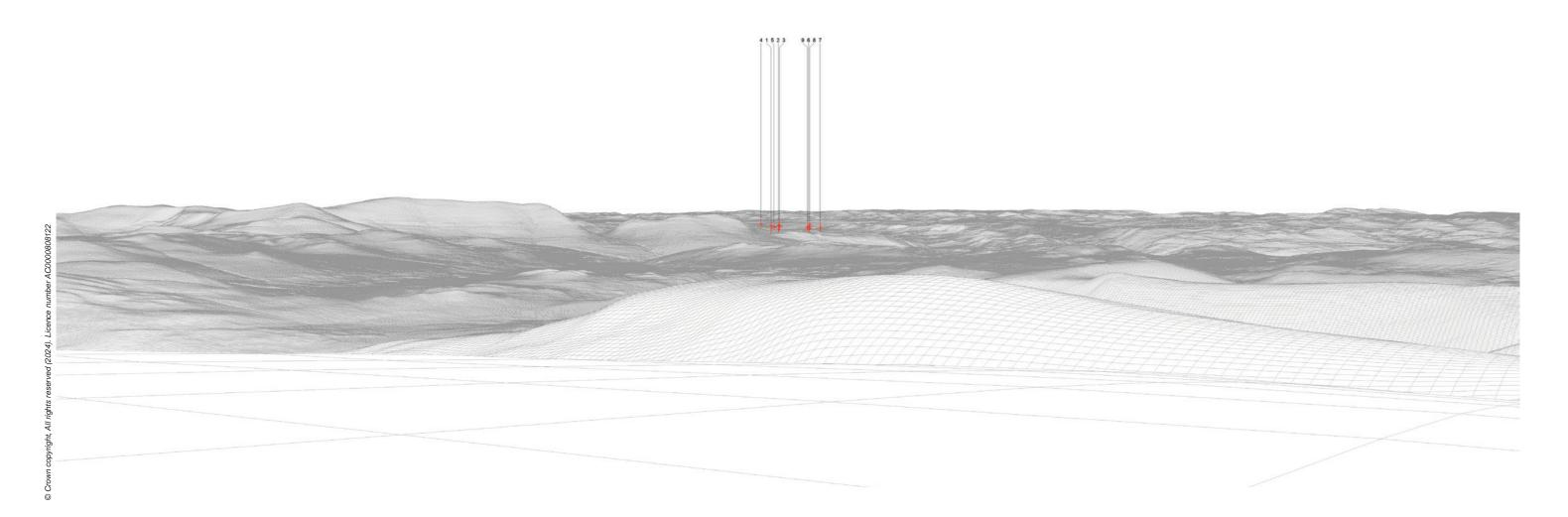
Camera: NIKON Z 6_2 Focal length: 50mm vertical (27°) x 28mm horizontal (65.5°) Camera height: 1.5m

Date: 14.08.2024 Time: 16:15

The images contained on this page and the following two pages are not representative of scale and distance from the actual Viewpoint and show the wind farm development in its wider landscape context only.



Viewpoint 32: Proposed Wireline





Viewpoint 32: Cumulative Wireline. Application turbines in red, operational / under construction in blue, consented in purple and application in orange.

Proposed Development (19.8km

Farr (64.5km) Glen Kyllachy (65.2km) Auchmore (34.8km) Auchmore 2 (35.1km)

Kirkan (12.4km)

Fairburn (28.2km)

Corriemoillie (11.4km) Lochluichart Extension (11.2km)

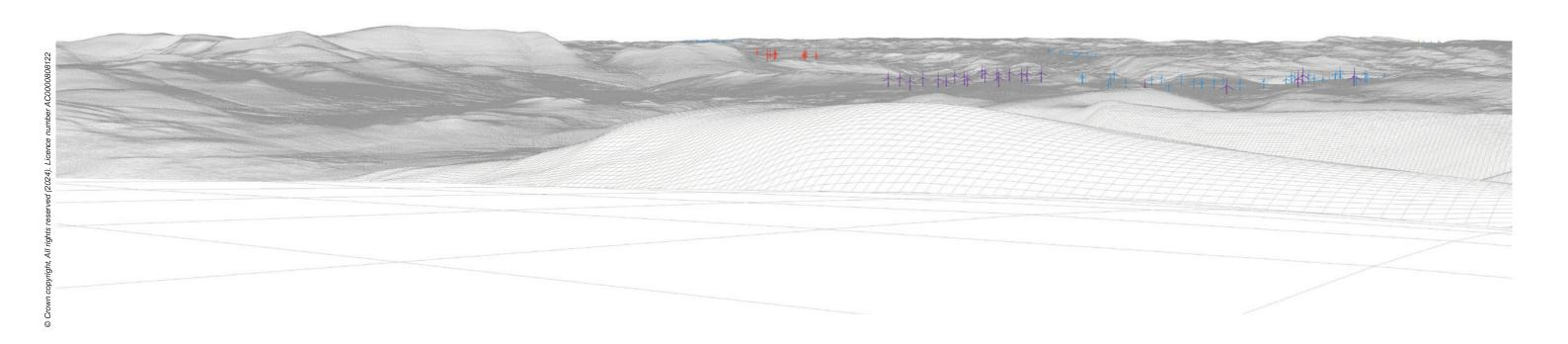
Bhlaraidh (57.7km)

Lochluichart (12.6km)

luichart Extension II Variation (10.5km)

Chrathaich (5

Loch Liath (54.8km)





Viewpoint 32: Am Faochagach



Viewpoint 32: Am Faochagach

Distance to nearest turbine: 19.78km Camera: NIKON Z 6_2 Focal length: 75mm Camera height: 1.5m

Date: 14.08.2024 Time: 16:15