


🧐 S ⁴	tatkraft	t	N A						
Wire Wire	line (90° HFOV)								
 Wireline (53.5° HFOV) Proposed Turbine Location Viewpoint 10km Radii 45km Study Area 									
					Cumulative V	Wind Farm Statu	IS:		
					Operational / Under Construction Consented				
					Scoping				
Blade Tip ZTV									
	Blade Tips Theor	etically Visible							
1 - 2									
3 - 4									
5 - 6									
7 - 9									
Blade Tip:	180/200m OS T5/T50 DTM	Observer height: Surface features:	2m Excluded						
DTM resolution:	10m	Earth curvature:	Included						
Produced By: GG		Version	: 2						
Checked By: AW		Date: 1	Date: 19/03/2025						

Figure 11.5a

Cultural Heritage Viewpoint 2: Knock Farril, fort (SM1672)

Carn Fearna Wind Farm

Environmental Impact Assessment Report



 OS reference:
 250480 E 858541 N

 Eye level:
 210.0 mAOD

 Direction of view:
 297.5°

 Nearest turbine:
 7.76 km

Paper size: Correct printed image size: 820 x 130 mm

Horizontal field of view:90° (cylindrical projection)Principal distance:522 mm 522 mm 841 x 297 mm (half A1)

Camera: N/A N/A Lens: Camera height: 1.5 m Date and time: N/A No Photography Wireline View Only

— Extent of 53.5° planar wireline –

Proposed Development (7.8km)




Figure: 11.5b Viewpoint 2: Knock Farril, fort (SM1672) **Carn Fearna Wind Farm** © Crown copyright, All rights reserved (2024). Licence number AC0000808122


Wireline drawing

OS reference: 250480 E 858541 N Eye level:210.0 mAODDirection of view:297.5°Nearest turbine:7.76 km

Horizontal field of view: 53.5° (planar projection) Principal distance: Paper size: Correct printed image size: 820 x 260 mm

812.5 mm 841 x 297 mm (half A1)

Camera: N/A Lens: N/A Camera height: 1.5 m Date and time: N/A



View flat at a comfortable arm's length

and the second second

Figure: 11.5c Viewpoint 2: Knock Farril, fort (SM1672) **Carn Fearna Wind Farm** © Crown copyright, All rights reserved (2024). Licence number AC0000808122