

Predicted Views

Zone of Theoretical Visibility (ZTV)



PROPOSED TURBINE - 200m tip

5KM RADII

1 - 3 tips visible

4 - 5 tips visible

6 - 7 tips visible 8 - 9 tips visible

10 - 11 tips visible

A832 TORRIEGORRIE

HEIGHTS OF KEPPOCH

A835, CONTIN

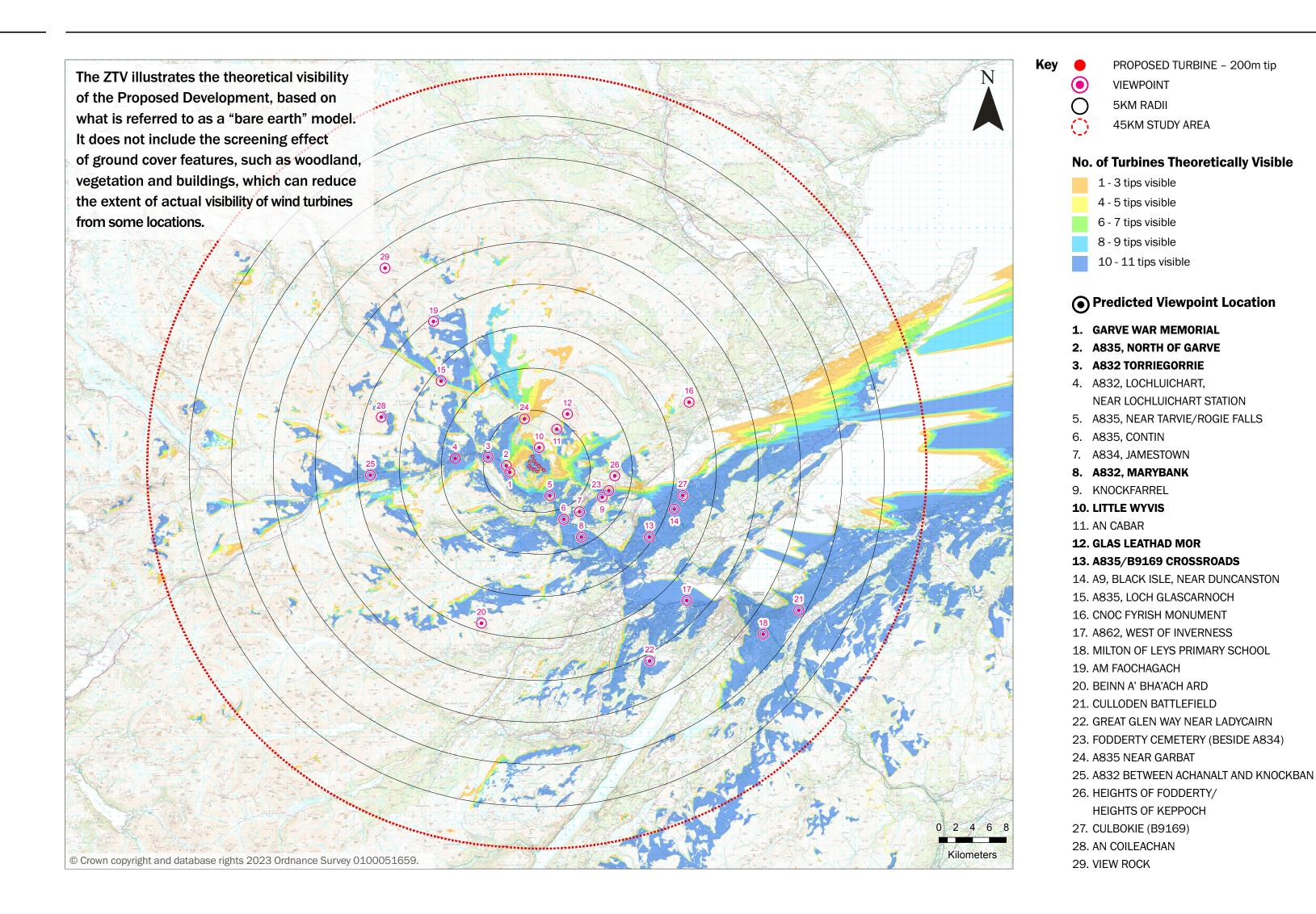
NEAR LOCHLUICHART STATION

45KM STUDY AREA

We have agreed a range of viewpoints with The Highland Council and NatureScot to ensure the most suitable locations are selected to illustrate the visibility of the wind farm. These have helped to inform our decisions on siting turbines.

Seven visualisations have been provided to demonstrate how the proposed wind farm would look at its proposed size of 11 turbines at 200m to blade tip.

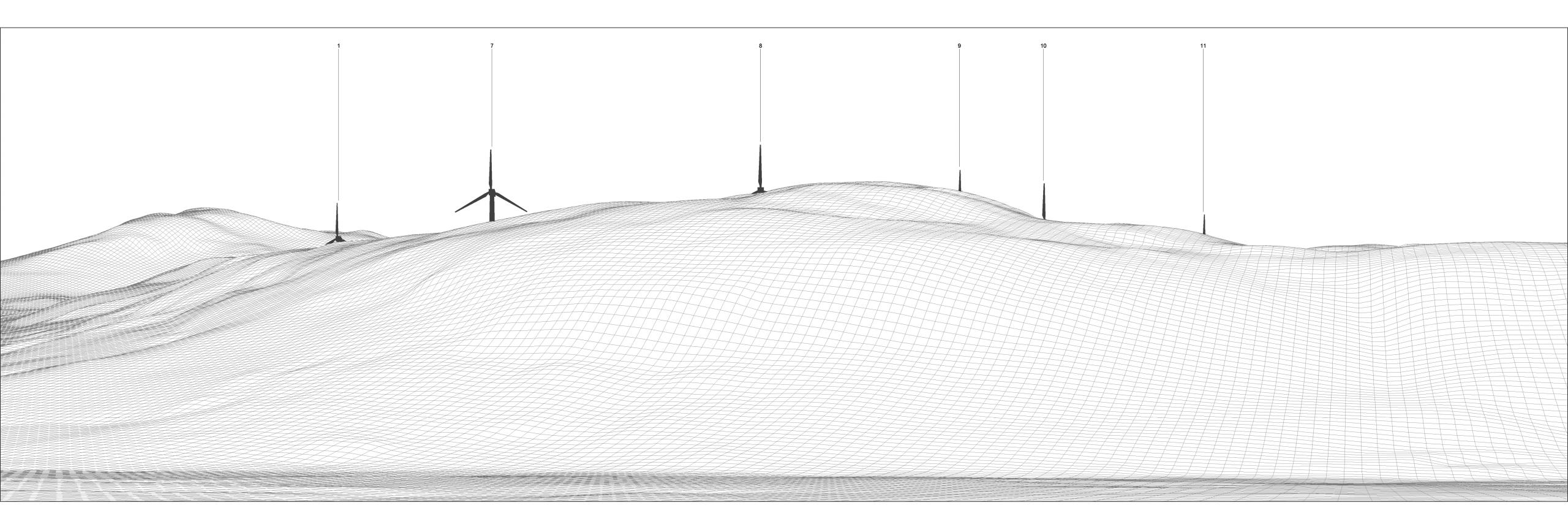
All illustrations have been created to comply with NatureScot guidance on the visual representation of wind farms. Illustrations of all agreed viewpoints will be available as part of our application submission in 2024.



Viewpoint 1: Garve War Memorial



WIREFRAME



Viewpoint 1: Garve War Memorial



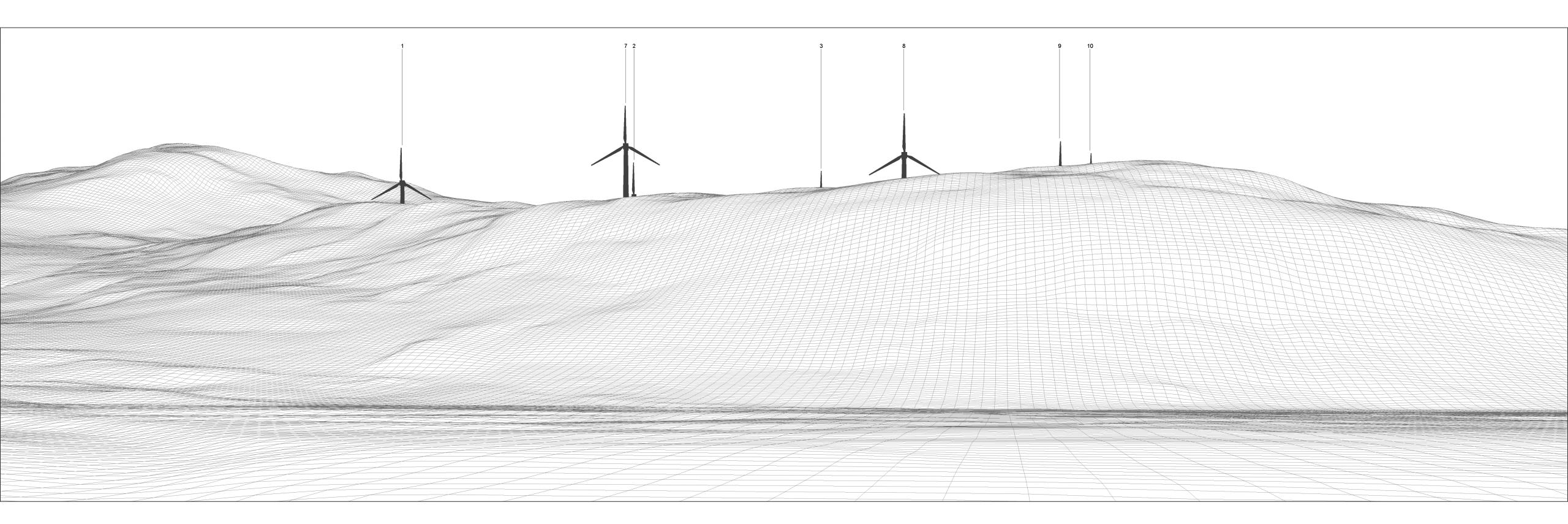
PREDICTED VIEW



Viewpoint 2: A835, north of Garve



WIREFRAME



Viewpoint 2: A835, north of Garve




PREDICTED VIEW



Viewpoint 3: A832 Torriegorrie



WIREFRAME



Viewpoint 3: A832 Torriegorrie



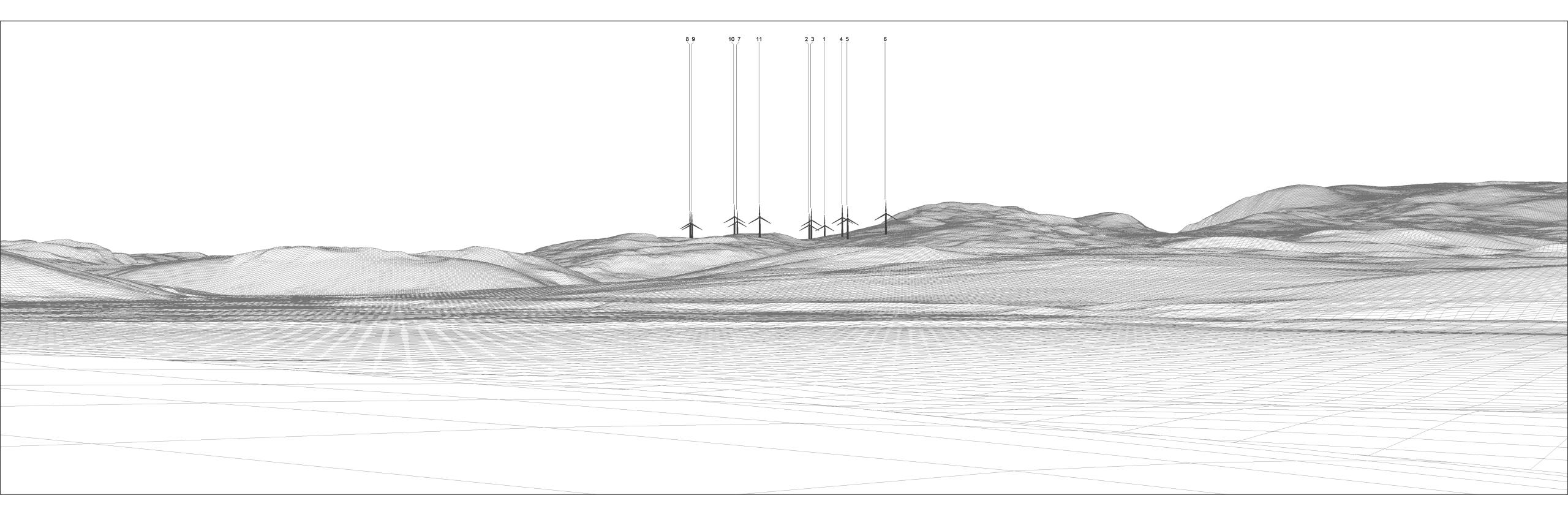
PREDICTED VIEW



Viewpoint 8: A832 Marybank



WIREFRAME



Viewpoint 8: A832 Marybank




PREDICTED VIEW



Viewpoint 10: Little Wyvis



WIREFRAME



Viewpoint 10: Little Wyvis




PREDICTED VIEW



Viewpoint 12: Glas Leathad Mor



WIREFRAME



Viewpoint 12: Glas Leathad Mor




PREDICTED VIEW



Viewpoint 13: A835/B9169 Crossroads



WIREFRAME



Viewpoint 13: A835/B9169 Crossroads



PREDICTED VIEW

