

OS reference: 239446 E 861466 N
Eye level: 84.9 mAOD
Direction of view: 70°
Nearest turbine: 2.71 km

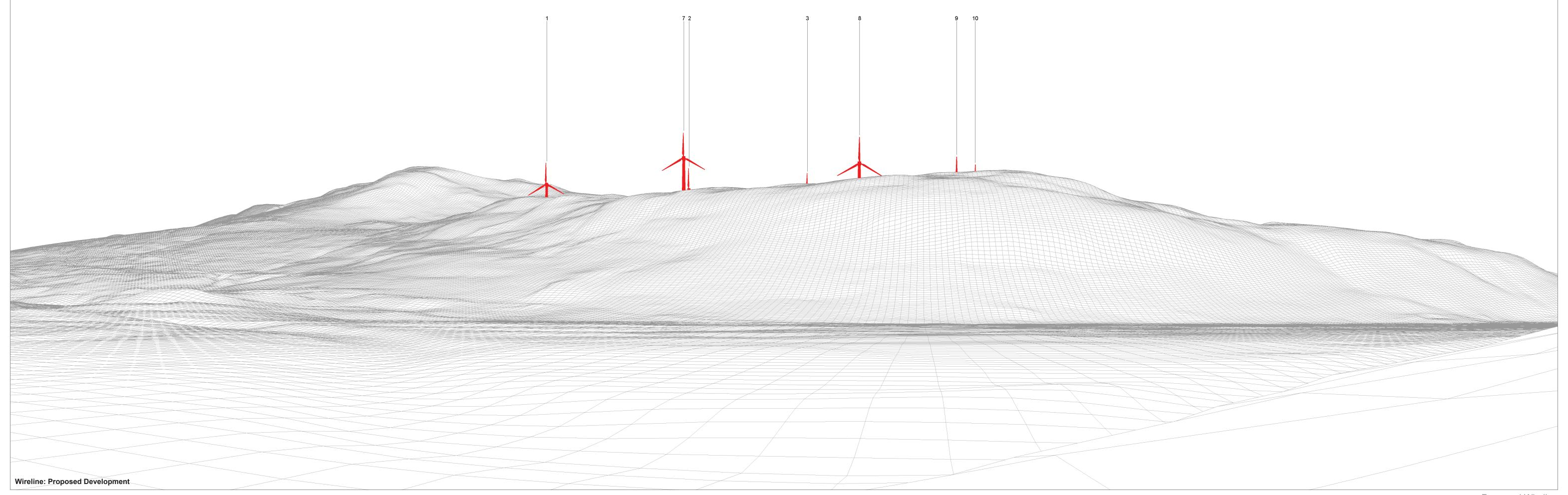
Horizontal field of view: 90° (cylindrical projection)
Principal distance: 522 mm
Paper size: 841 x 297 mm (half A1)
Correct printed image size: 820 x 260 mm

Proposed Wireline

Viewpoint 1: Garve War Memorial

Public Exhibition | Carn Fearna Wind Farm

© Crown copyright, All rights reserved (2023). Licence number 0100031673



OS reference: 239008 E 862243 N
Eye level: 85.4 mAOD
Direction of view: 82°
Nearest turbine: 2.97 km

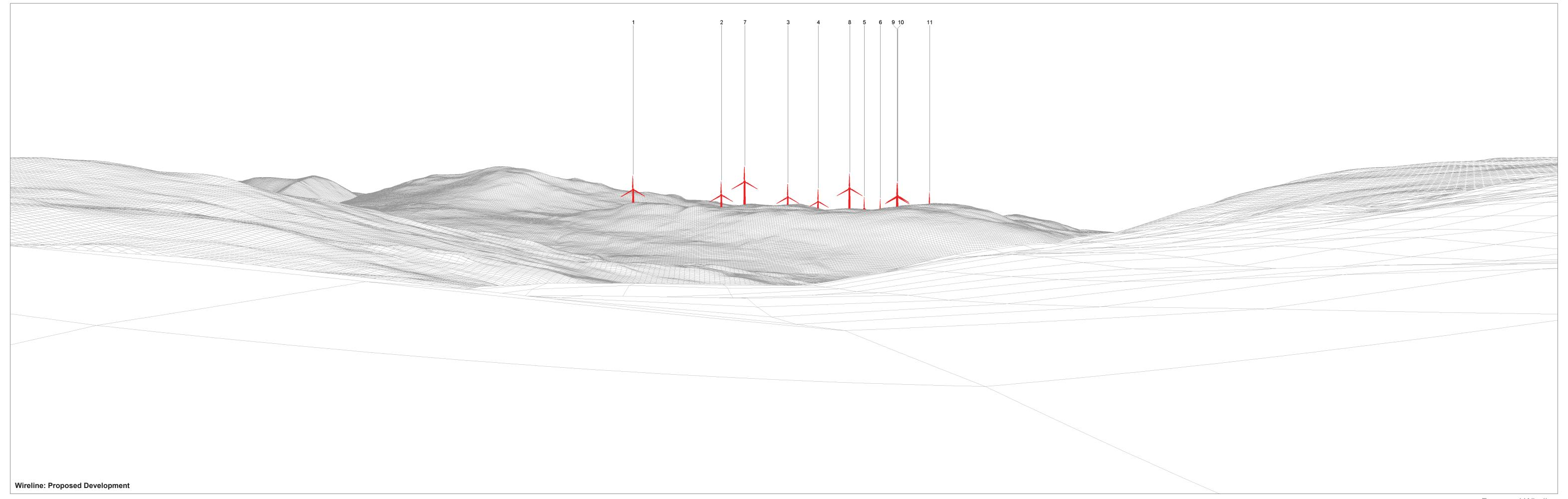
Horizontal field of view: 90° (cylindrical projection)
Principal distance: 522 mm
Paper size: 841 x 297 mm (half A1)
Correct printed image size: 820 x 260 mm

Proposed Wireline

Viewpoint 2: A835, north of Garve

Public Exhibition | Carn Fearna Wind Farm

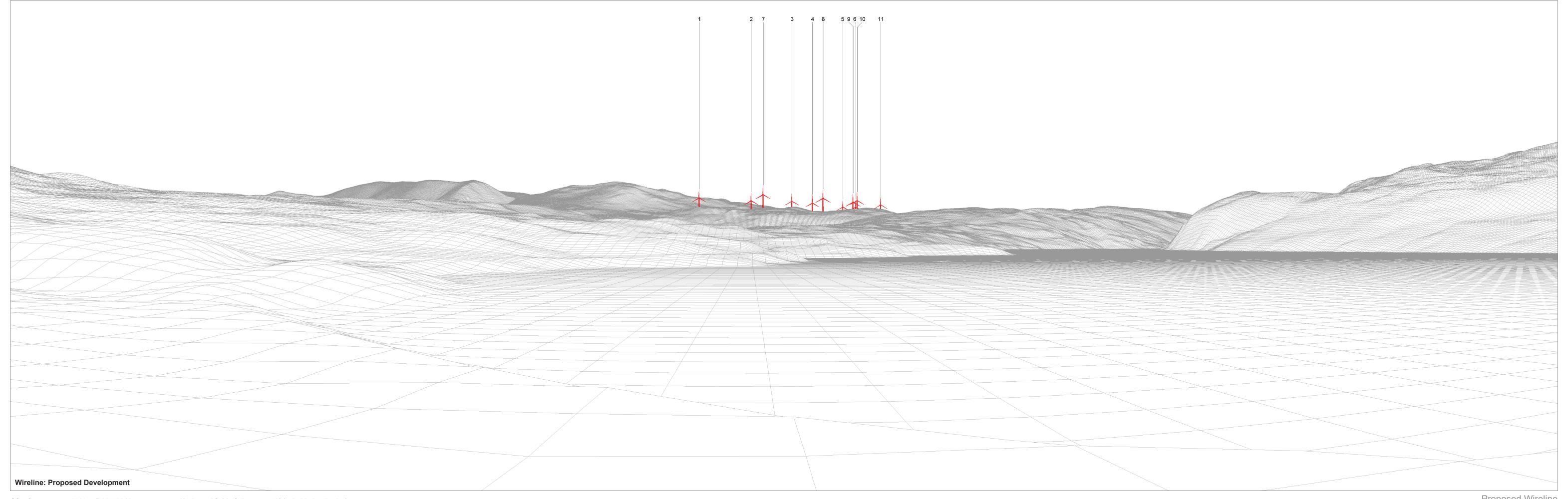
© Crown copyright, All rights reserved (2023). Licence number 0100031673



OS reference: 236860 E 863223 N
Eye level: 130.8 mAOD
Direction of view: 95°
Nearest turbine: 5.15 km

Horizontal field of view: 90° (cylindrical projection)
Principal distance: 522 mm
Paper size: 841 x 297 mm (half A1)
Correct printed image size: 820 x 260 mm

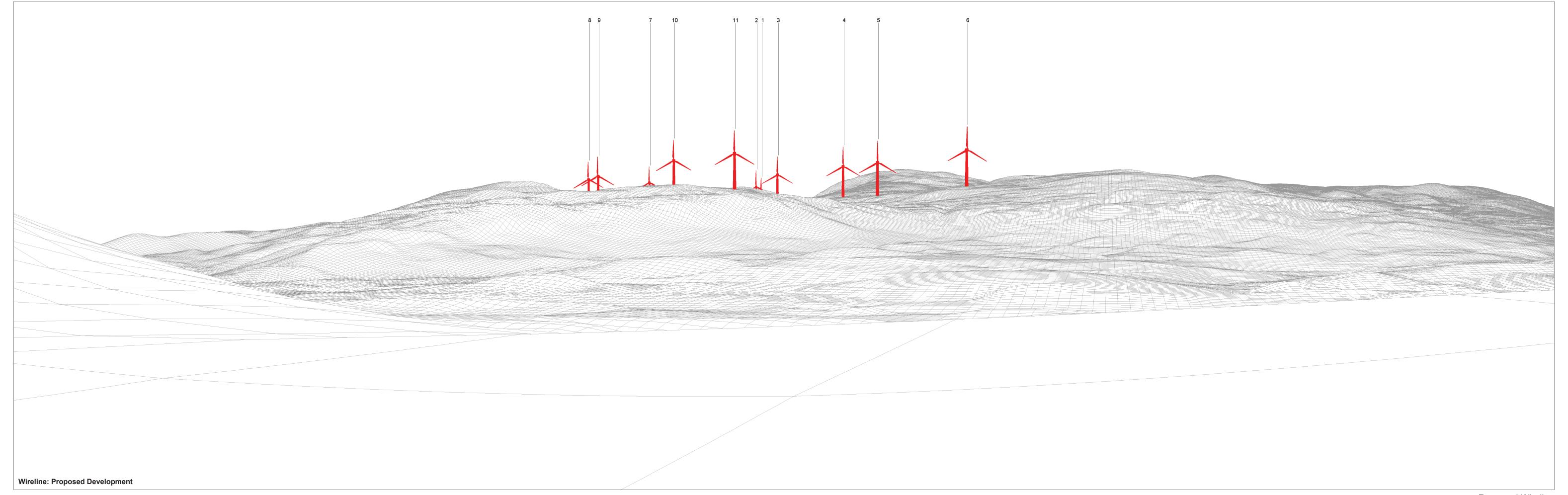
Proposed Wireline
Viewpoint 3: A832 Torriegorrie
Public Exhibition | Carn Fearna Wind Farm
© Crown copyright, All rights reserved (2023). Licence number 0100031673



OS reference: 232955 E 863102 N
Eye level: 99.1 mAOD
Direction of view: 92°
Nearest turbine: 9.04 km

Horizontal field of view: 90° (cylindrical projection)
Principal distance: 522 mm
Paper size: 841 x 297 mm (half A1)
Correct printed image size: 820 x 260 mm

Proposed Wireline
Viewpoint 4: A832, Lochluichart, near Lochluichart Station
Public Exhibition | Carn Fearna Wind Farm
© Crown copyright, All rights reserved (2023). Licence number 0100031673



OS reference: 244193 E 858651 N
Eye level: 88.6 mAOD
Direction of view: 341°
Nearest turbine: 3.33 km


Horizontal field of view: 90° (cylindrical projection)
Principal distance: 522 mm
Paper size: 841 x 297 mm (half A1)
Correct printed image size: 820 x 260 mm

Proposed Wireline

Viewpoint 5: A835, near Tarvie/Rogie Falls

Public Exhibition | Carn Fearna Wind Farm


© Crown copyright, All rights reserved (2023). Licence number 0100031673



OS reference: 245849 E 855859 N
Eye level: 25.8 mAOD
Direction of view: 335°
Nearest turbine: 6.45 km

Horizontal field of view: 90° (cylindrical projection)
Principal distance: 522 mm
Paper size: 841 x 297 mm (half A1)
Correct printed image size: 820 x 260 mm

Proposed Wireline
Viewpoint 6: A835, Contin
Public Exhibition | Carn Fearna Wind Farm
© Crown copyright, All rights reserved (2023). Licence number 0100031673



OS reference: 247727 E 856742 N
Eye level: 96.3 mAOD
Direction of view: 318°
Nearest turbine: 6.57 km


Horizontal field of view: 90° (cylindrical projection)
Principal distance: 522 mm
Paper size: 841 x 297 mm (half A1)
Correct printed image size: 820 x 260 mm

Proposed Wireline

Viewpoint 7: A834, Jamestown

Public Exhibition | Carn Fearna Wind Farm


© Crown copyright, All rights reserved (2023). Licence number 0100031673



OS reference: 247940 E 853746 N
Eye level: 25.5 mAOD
Direction of view: 329°
Nearest turbine: 9.22 km

Horizontal field of view: 90° (cylindrical projection)
Principal distance: 522 mm
Paper size: 841 x 297 mm (half A1)
Correct printed image size: 820 x 260 mm

Proposed Wireline
Viewpoint 8: A832, Marybank
Public Exhibition | Carn Fearna Wind Farm
© Crown copyright, All rights reserved (2023). Licence number 0100031673



OS reference: 250427 E 858486 N
Eye level: 211.1 mAOD
Direction of view: 298°
Nearest turbine: 7.55 km

Horizontal field of view: 90° (cylindrical projection)

Principal distance: 522 mm

Paper size: 841 x 297 mm (half A1)

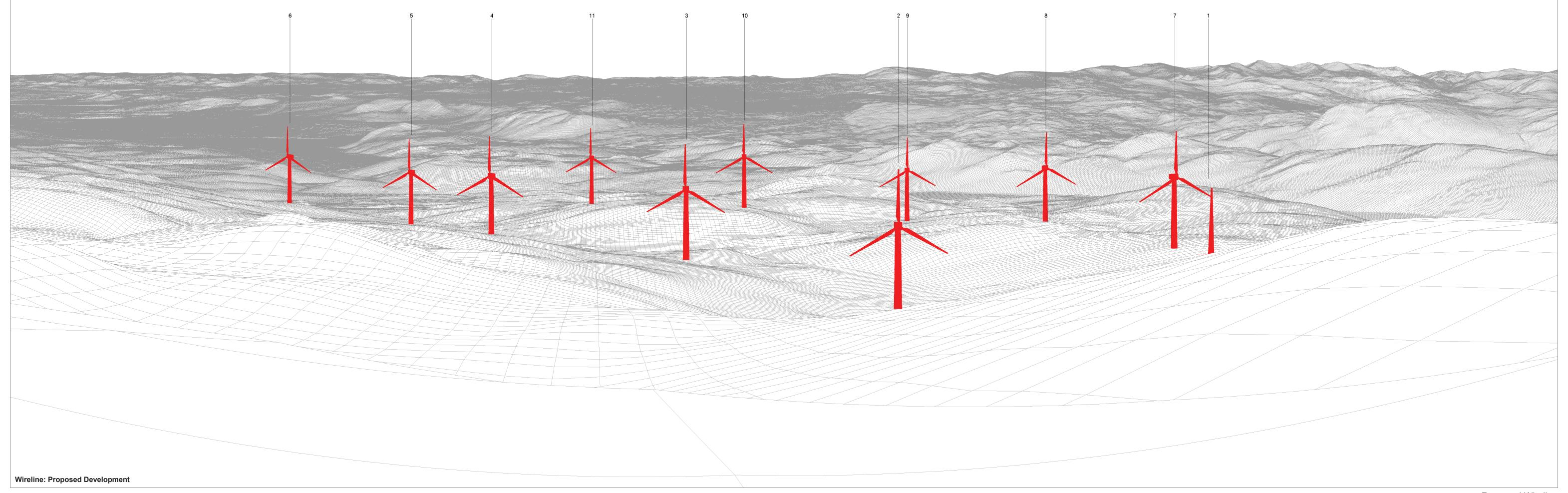
Correct printed image size: 820 x 260 mm

Proposed Wireline

Viewpoint 9: Knockfarrel

Public Exhibition | Carn Fearna Wind Farm


© Crown copyright, All rights reserved (2023). Licence number 0100031673



OS reference: 242931 E 864377 N
Eye level: 752.3 mAOD
Direction of view: 191°
Nearest turbine: 0.97 km

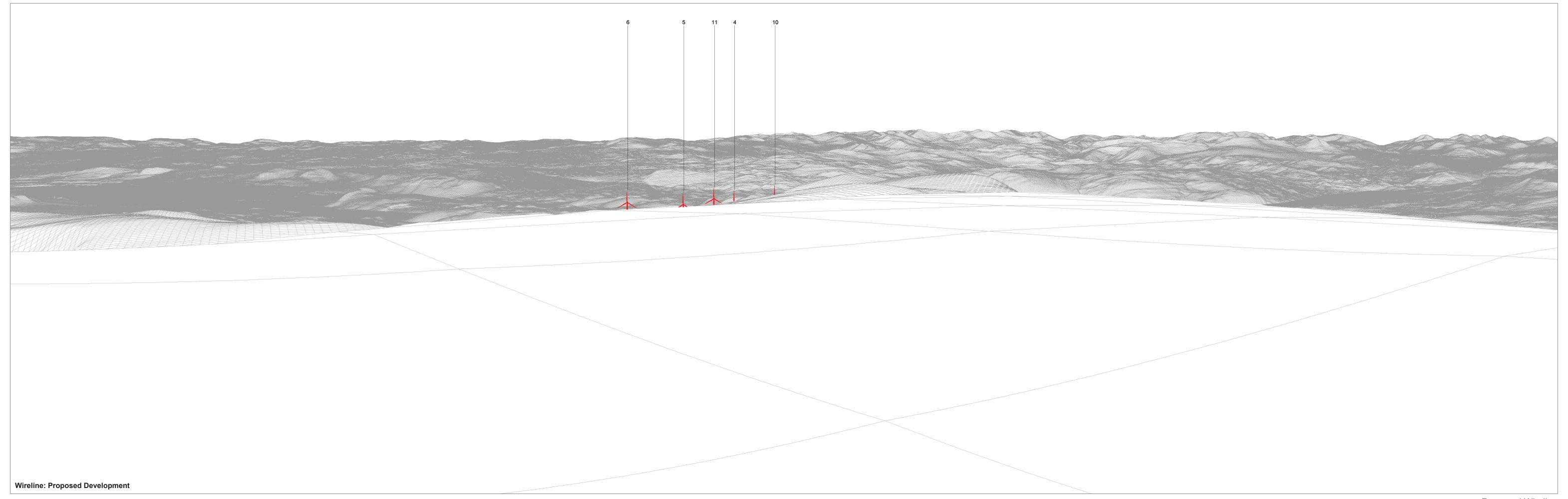
Horizontal field of view: 90° (cylindrical projection)
Principal distance: 522 mm
Paper size: 841 x 297 mm (half A1)
Correct printed image size: 820 x 260 mm

Proposed Wireline
Viewpoint 10: Little Wyvis
Public Exhibition | Carn Fearna Wind Farm
© Crown copyright, All rights reserved (2023). Licence number 0100031673



OS reference: 245040 E 866574 N
Eye level: 947.8 mAOD
Direction of view: 209°
Nearest turbine: 4.01 km

Horizontal field of view: 90° (cylindrical projection)
Principal distance: 522 mm
Paper size: 841 x 297 mm (half A1)
Correct printed image size: 820 x 260 mm



OS reference: 246293 E 868374 N
Eye level: 1047.0 mAOD
Direction of view: 211°
Nearest turbine: 6.19 km


Horizontal field of view: 90° (cylindrical projection)
Principal distance: 522 mm
Paper size: 841 x 297 mm (half A1)
Correct printed image size: 820 x 260 mm

Proposed Wireline

Viewpoint 12: Glas Leathad Mor

Public Exhibition | Carn Fearna Wind Farm


© Crown copyright, All rights reserved (2023). Licence number 0100031673



OS reference: 256018 E 853765 N
Eye level: 111.8 mAOD
Direction of view: 303°
Nearest turbine: 14.78 km

Horizontal field of view: 90° (cylindrical projection)
Principal distance: 522 mm
Paper size: 841 x 297 mm (half A1)
Correct printed image size: 820 x 260 mm

Proposed Wireline
Viewpoint 13: A835/B9169 Crossroads
Public Exhibition | Carn Fearna Wind Farm
© Crown copyright, All rights reserved (2023). Licence number 0100031673




OS reference: 259001 E 857063 N
Eye level: 110.5 mAOD
Direction of view: 289°
Nearest turbine: 16.05 km

Horizontal field of view: 90° (cylindrical projection)
Principal distance: 522 mm
Paper size: 841 x 297 mm (half A1)
Correct printed image size: 820 x 260 mm

Proposed Wireline
Viewpoint 14: A9, Black Isle, near Duncanston
Public Exhibition | Carn Fearna Wind Farm

© Crown copyright, All rights reserved (2023). Licence number 0100031673



OS reference: 231271 E 872295 N
Eye level: 260.5 mAOD
Direction of view: 131°
Nearest turbine: 14.10 km


Horizontal field of view: 90° (cylindrical projection)
Principal distance: 522 mm
Paper size: 841 x 297 mm (half A1)
Correct printed image size: 820 x 260 mm

Proposed Wireline

Viewpoint 15: A835, Loch Glascarnoch

Public Exhibition | Carn Fearna Wind Farm

© Crown copyright, All rights reserved (2023). Licence number 0100031673



OS reference: 260754 E 869776 N
Eye level: 453.3 mAOD
Direction of view: 248°
Nearest turbine: 18.76 km


Horizontal field of view: 90° (cylindrical projection)
Principal distance: 522 mm
Paper size: 841 x 297 mm (half A1)
Correct printed image size: 820 x 260 mm

Proposed Wireline

Viewpoint 16: Cnoc Fyrish monument

Public Exhibition | Carn Fearna Wind Farm

© Crown copyright, All rights reserved (2023). Licence number 0100031673



OS reference: 260472 E 846197 N
Eye level: 6.3 mAOD
Direction of view: 312°
Nearest turbine: 23.00 km


Horizontal field of view: 90° (cylindrical projection)
Principal distance: 522 mm
Paper size: 841 x 297 mm (half A1)
Correct printed image size: 820 x 260 mm

Proposed Wireline

Viewpoint 17: A862, west of Inverness

Public Exhibition | Carn Fearna Wind Farm

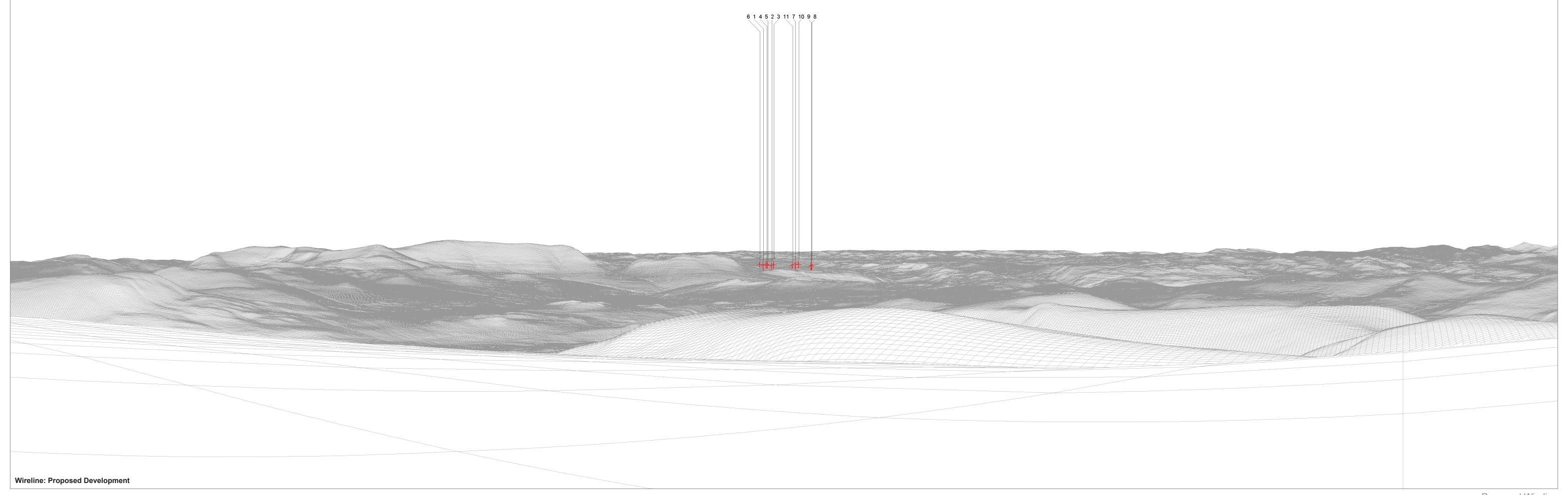
© Crown copyright, All rights reserved (2023). Licence number 0100031673



OS reference: 269570 E 842180 N
Eye level: 160.4 mAOD
Direction of view: 307°
Nearest turbine: 32.55 km

Horizontal field of view: 90° (cylindrical projection)
Principal distance: 522 mm
Paper size: 841 x 297 mm (half A1)
Correct printed image size: 820 x 260 mm

Proposed Wireline
Viewpoint 18: Milton of Leys Primary School
Public Exhibition | Carn Fearna Wind Farm
© Crown copyright, All rights reserved (2023). Licence number 0100031673



OS reference: 230370 E 879377 N
Eye level: 952.1 mAOD
Direction of view: 144°
Nearest turbine: 19.83 km


Horizontal field of view: 90° (cylindrical projection)
Principal distance: 522 mm
Paper size: 841 x 297 mm (half A1)
Correct printed image size: 820 x 260 mm

Proposed Wireline

Viewpoint 19: Am Faochagach

Public Exhibition | Carn Fearna Wind Farm

© Crown copyright, All rights reserved (2023). Licence number 0100031673



OS reference: 236079 E 843499 N
Eye level: 856.5 mAOD
Direction of view: 20°
Nearest turbine: 19.52 km


Horizontal field of view: 90° (cylindrical projection)
Principal distance: 522 mm
Paper size: 841 x 297 mm (half A1)
Correct printed image size: 820 x 260 mm

Proposed Wireline

Viewpoint 20: Beinn a' Bha'ach Ard

Public Exhibition | Carn Fearna Wind Farm

© Crown copyright, All rights reserved (2023). Licence number 0100031673



OS reference: 273823 E 845039 N
Eye level: 147.7 mAOD
Direction of view: 299°
Nearest turbine: 34.53 km


Horizontal field of view: 90° (cylindrical projection)
Principal distance: 522 mm
Paper size: 841 x 297 mm (half A1)
Correct printed image size: 820 x 260 mm

Proposed Wireline

Viewpoint 21: Culloden battlefield

Public Exhibition | Carn Fearna Wind Farm

© Crown copyright, All rights reserved (2023). Licence number 0100031673



OS reference: 256050 E 838998 N
Eye level: 315.0 mAOD
Direction of view: 330°
Nearest turbine: 26.05 km

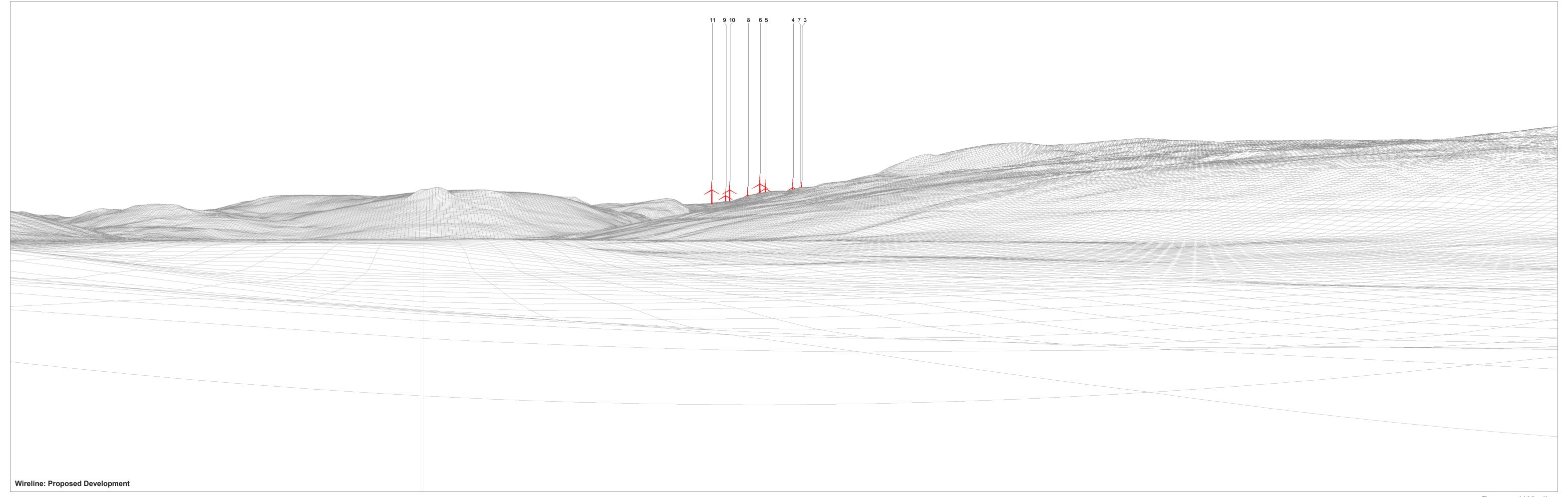
Horizontal field of view: 90° (cylindrical projection)

Principal distance: 522 mm

Paper size: 841 x 297 mm (half A1)

Correct printed image size: 820 x 260 mm

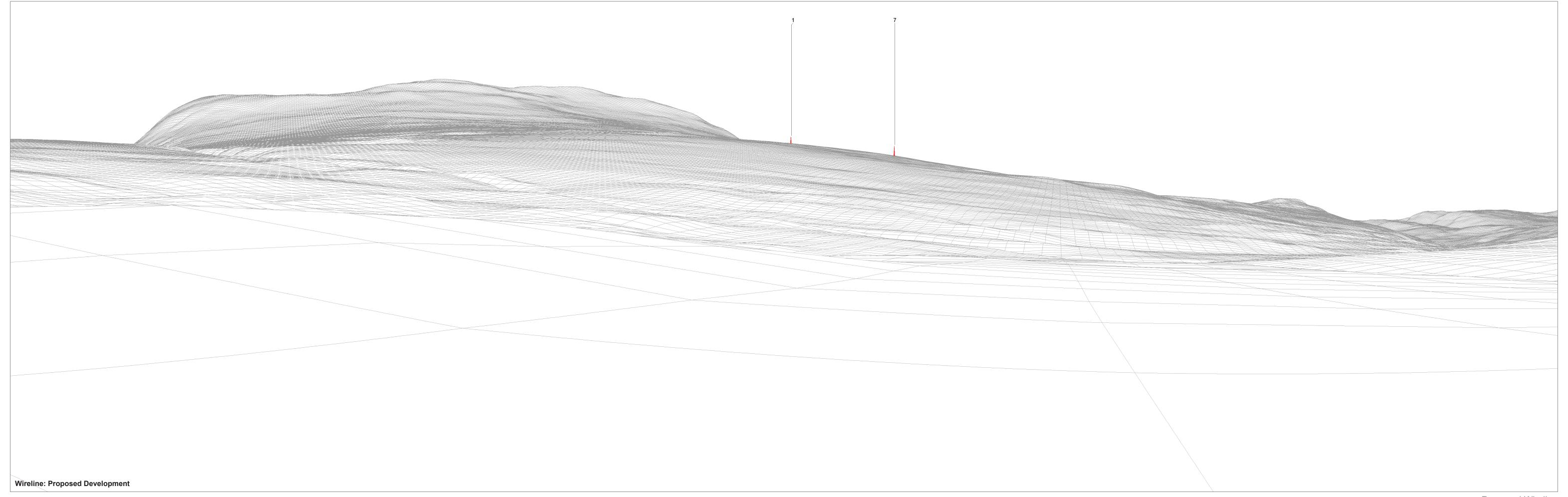
Proposed Wireline
Viewpoint 22: Great Glen Way near Ladycairn
Public Exhibition | Carn Fearna Wind Farm
© Crown copyright, All rights reserved (2023). Licence number 0100031673



OS reference: 251221 E 859270 N
Eye level: 19.7 mAOD
Direction of view: 291°
Nearest turbine: 7.97 km

Horizontal field of view: 90° (cylindrical projection)
Principal distance: 522 mm
Paper size: 841 x 297 mm (half A1)
Correct printed image size: 820 x 260 mm

Proposed Wireline
Viewpoint 23: Fodderty Cemetery (beside A834)
Public Exhibition | Carn Fearna Wind Farm
© Crown copyright, All rights reserved (2023). Licence number 0100031673



OS reference: 241181 E 867823 N
Eye level: 148.5 mAOD
Direction of view: 164°
Nearest turbine: 4.40 km


Horizontal field of view: 90° (cylindrical projection)
Principal distance: 522 mm
Paper size: 841 x 297 mm (half A1)
Correct printed image size: 820 x 260 mm

Proposed Wireline

Viewpoint 24: A835 near Garbat

Public Exhibition | Carn Fearna Wind Farm

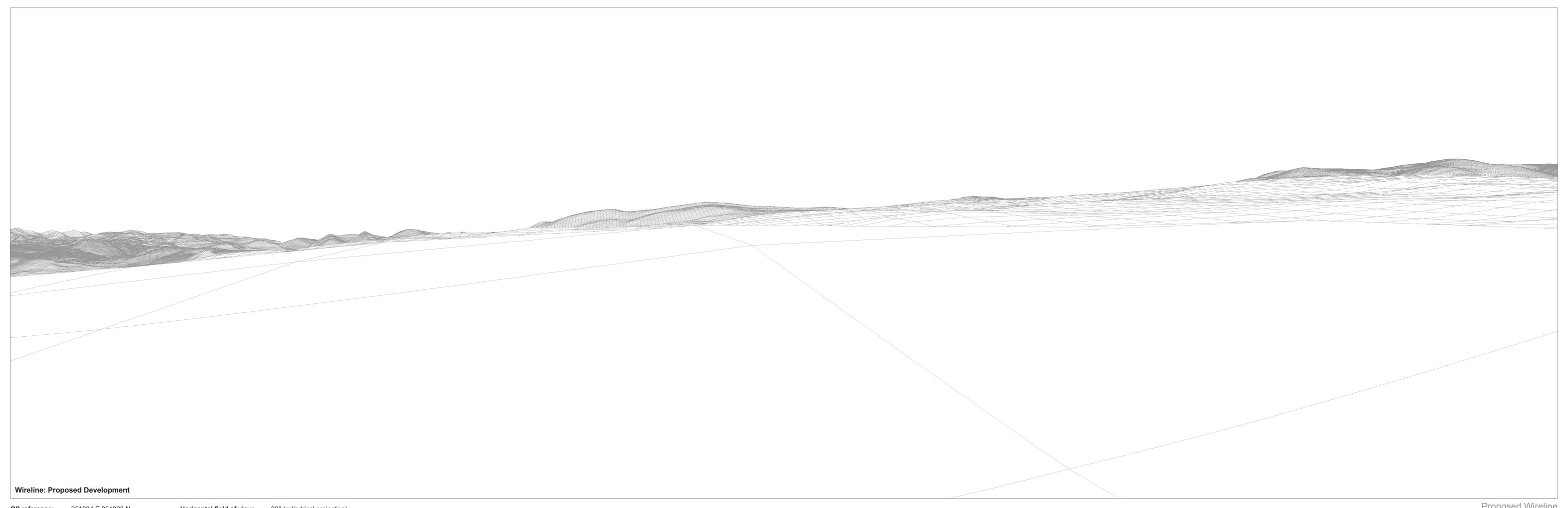
© Crown copyright, All rights reserved (2023). Licence number 0100031673



OS reference: 222879 E 861099 N
Eye level: 125.7 mAOD
Direction of view: 85°
Nearest turbine: 19.14 km

Horizontal field of view: 90° (cylindrical projection)
Principal distance: 522 mm
Paper size: 841 x 297 mm (half A1)
Correct printed image size: 820 x 260 mm

Proposed Wireline
Viewpoint 25: A832 between Achanalt and Knockban
Public Exhibition | Carn Fearna Wind Farm
© Crown copyright, All rights reserved (2023). Licence number 0100031673




OS reference: 251934 E 861028 N
Eye level: 200.7 mAOD
Direction of view: 280°
Nearest turbine: 8.27 km

Horizontal field of view: 90° (cylindrical projection)
Principal distance: 522 mm
Paper size: 841 x 297 mm (half A1)
Correct printed image size: 820 x 260 mm

Proposed Wireline
Viewpoint 26: Heights of Fodderty/ Heights of Keppoch
Public Exhibition | Carn Fearna Wind Farm

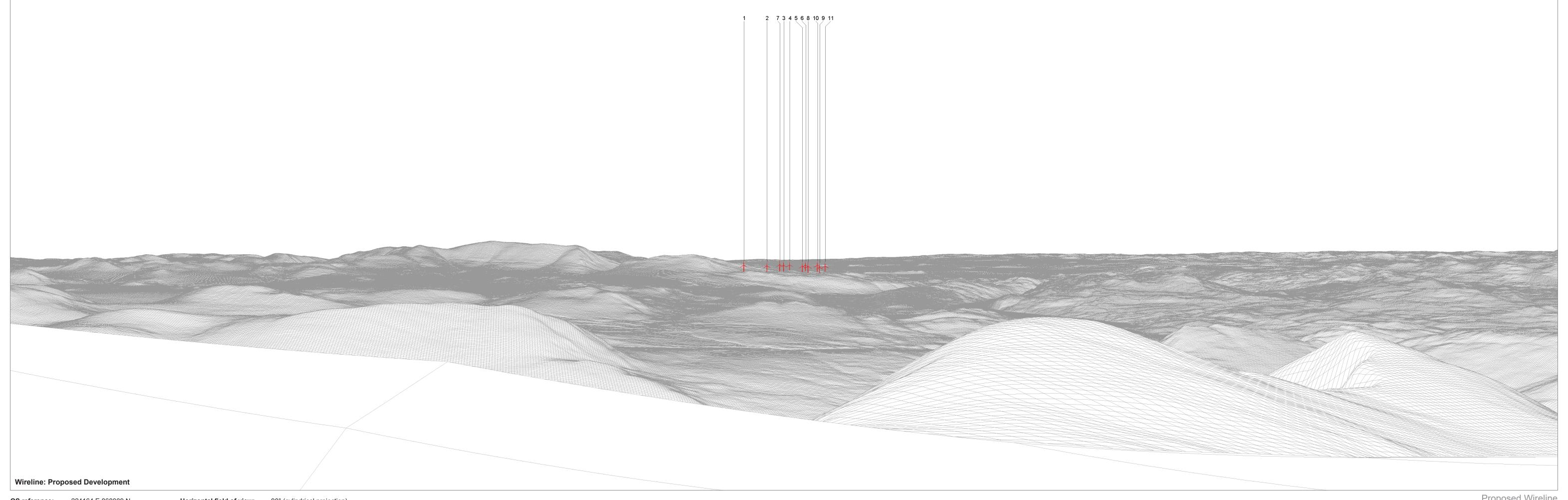
© Crown copyright, All rights reserved (2023). Licence number 0100031673



OS reference: 260024 E 858706 N
Eye level: 107.1 mAOD
Direction of view: 283°
Nearest turbine: 16.63 km

Horizontal field of view: 90° (cylindrical projection)
Principal distance: 522 mm
Paper size: 841 x 297 mm (half A1)
Correct printed image size: 820 x 260 mm

Proposed Wireline
Viewpoint 27: Culbokie (B9169)
Public Exhibition | Carn Fearna Wind Farm
© Crown copyright, All rights reserved (2023). Licence number 0100031673



OS reference: 224164 E 868009 N
Eye level: 922.4 mAOD
Direction of view: 106°
Nearest turbine: 18.53 km


Horizontal field of view: 90° (cylindrical projection)
Principal distance: 522 mm
Paper size: 841 x 297 mm (half A1)
Correct printed image size: 820 x 260 mm

Proposed Wireline

Viewpoint 28: An Coileachan

Public Exhibition | Carn Fearna Wind Farm

© Crown copyright, All rights reserved (2023). Licence number 0100031673



OS reference: 224594 E 885735 N
Eye level: 613.5 mAOD
Direction of view: 143°
Nearest turbine: 28.40 km

Horizontal field of view: 90° (cylindrical projection)
Principal distance: 522 mm
Paper size: 841 x 297 mm (half A1)
Correct printed image size: 820 x 260 mm

Proposed Wireline
Viewpoint 29: View Rock
Public Exhibition | Carn Fearna Wind Farm
© Crown copyright, All rights reserved (2023). Licence number 0100031673