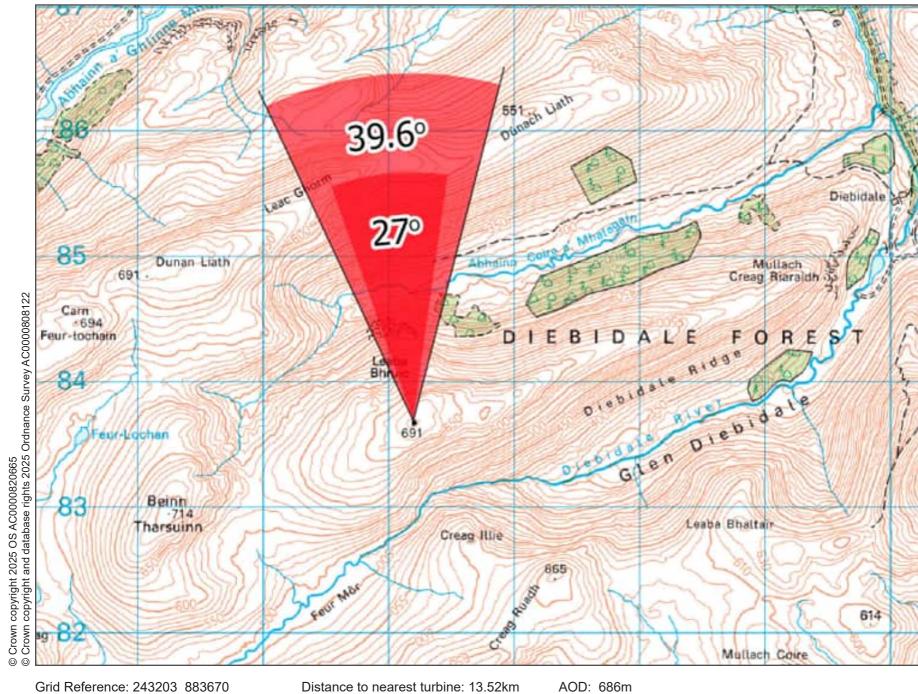
Figure 4.25g - Viewpoint 13: Diebidale Ridge.





Distance to nearest turbine: 13.52km

This viewpoint is located approximately 19.5km Southwest of Bonar Bridge.

From Bonar Bridge and Ardgay, travel west towards Amatnatua. Head south out of Amatnatua to Glencalvie Lodge. There is a parking area just before the entrance to the Glencalvie Estate at grid reference 246432, 889146. Park here.

From this point on it is strongly recommended that the user sources designated mapping for this walk. There are several websites detailing walks to the Diebidale Ridge and the summit of Beinn Tharsuinn.

The camera location is by the cairn on the ridge as shown in the adjacent photograph.

Extent of 50mm single frame image





Figure 4.25h Viewpoint 13 Diebidale Ridge


Distance to nearest turbine: 13.52km Camera: Nikon Z6

Focal Length: 50mm vertical (27°) x 28mm horizontal (65.5°) Camera height: 1.5m Date: 05/09/2024 12:04

The images contained on this page and the following page are not representative of scale and distance from the actual viewpoint and show the wind farm development in its wider landscape context only.

For empirical testing, the wireline image on the next page can be accurately assessed in the field when converted to a transparency. If viewed with one eye at a distance of 300mm from exactly the same location and height as the original camera lens, the image will fit the real landscape cues.







Viewpoint 13 (Figure 4.25j) Diebidale Ridge



Viewpoint 13 (Figure 4.25k) Diebidale Ridge