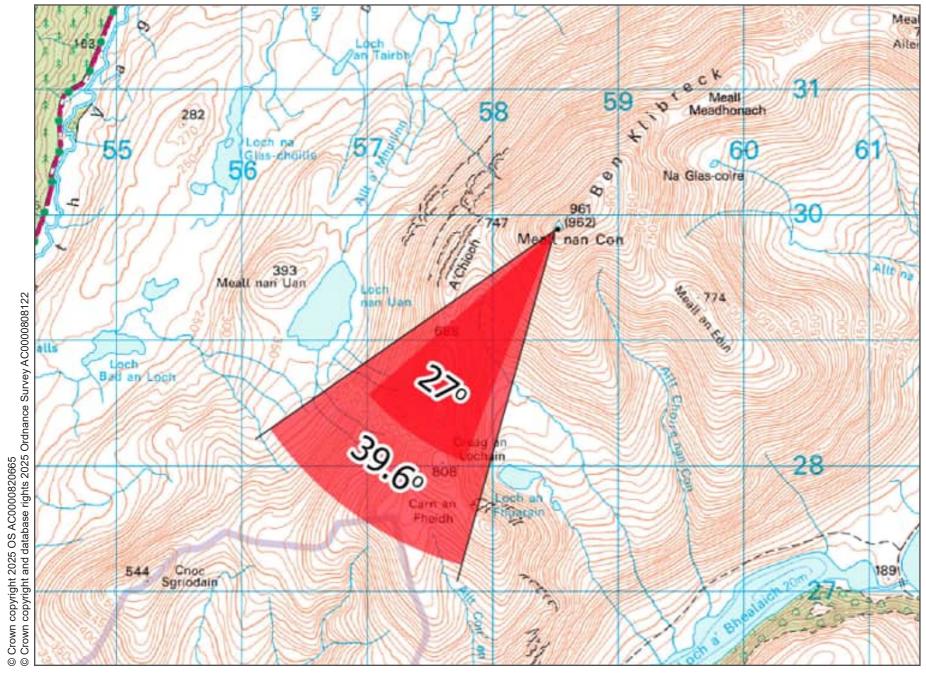
Figure 4.30g - Viewpoint 18: Ben Kilbreck Summit.





Grid Reference: 258517 929881

Distance to nearest turbine: 34.53km

AOD: 961m

This viewpoint is located approximately 24km due North of Lairg.

From Lairg, travel north on the A836 passing the Crask Inn. Shortly after the Crask Inn you will come to the entrance for the Creag Riabhach Wind Farm. Find a suitable location here on the verge to park.

From this point on it is strongly recommended that the user sources designated mapping for this walk. There are several websites detailing walks to the summit of Ben Kilbreck.

The camera location is at the summit just down from the stone cairn as shown in the adjacent photograph.




Figure 4.30h Viewpoint 18 Ben Kilbreck Summit


Distance to nearest turbine: 34.53km


Camera: Canon EOS 5D Mk3

Focal Length: 50mm vertical (27°) x 28mm horizontal (65.5°) Camera height: 1.5m Date: 18/09/2024 12:24

The images contained on this page and the following page are not representative of scale and distance from the actual viewpoint and show the wind farm development in its wider landscape context only.

For empirical testing, the wireline image on the next page can be accurately assessed in the field when converted to a transparency. If viewed with one eye at a distance of 300mm from exactly the same location and height as the original camera lens, the image will fit the real landscape cues.







Viewpoint 18 (Figure 4.30j) Ben Kilbreck Summit



Viewpoint 18 (Figure 4.30k) Ben Kilbreck Summit