

Reproduced from Ordnance Survey digital map data © Crown copyright 2022. All rights reserved. Licence number 0100031673.



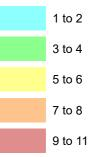
Site Boundary

- Proposed Turbine
- 1 3.5 km Radius from Outer _I Turbines

Assessed Residential Properties

Assessed Groups of Properties

Number of Turbines Visible at Blade Tip Level (200m)



RVAA	ID Desciption	RVAA Group ID	Desciption
1	South Badchier	Group 01	Ardluie
2	Todholes		Ardluie Bungalow Newton of Corinacy
3	Rhinturk	Group 02	Pyke Cottage
4	Burntredle	Group 03	Succoth
5	Bridgend		Craiglewie Greenloan Farmhouse
6	Bridgend Cottage	Group 04	Belcherrie
7	Shenval	Group 04	Greenloan Farmhouse Belcherrie
8	Dalriach		Lynebain
9	Miltown House	Group 05	Mill of Lynebain
10	Tombain	-	Waterside
		-	Little Gouls
11	Mains of Lesmurdie	Group 06	Meikle Gouls
12	Oldtown of Corinacy		Gouls Farm
13	Hillock	Group 07	Backside Farmhouse Craig Dorney Lodge
14	Easteron	Group 08	Tighnaird
15	Tomnaven	Group oo	The Old School House
		Group 09	Howemill Croft
16	Auchinhandoch	Group oo	Howemill
17	Newton of Glenmarkie	Group 10	Beldorney Castle
		0.00p 10	Dumeath
		Group 11	Easter Braetown Wester Braetown

Figure Title

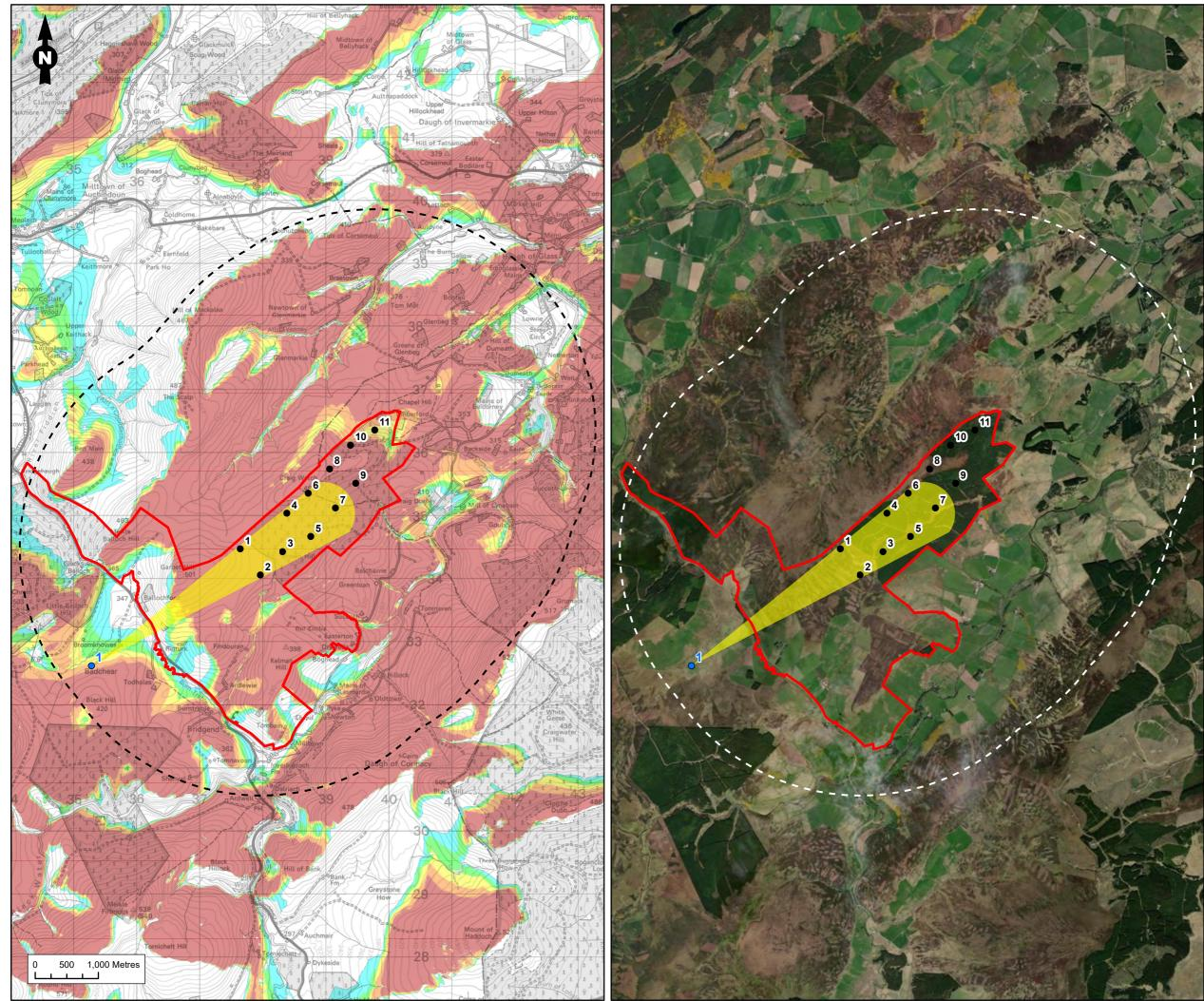
Figure 5.7.0: Residential Visual Amenity

Project Name

Craig Watch Wind Farm EIA Report

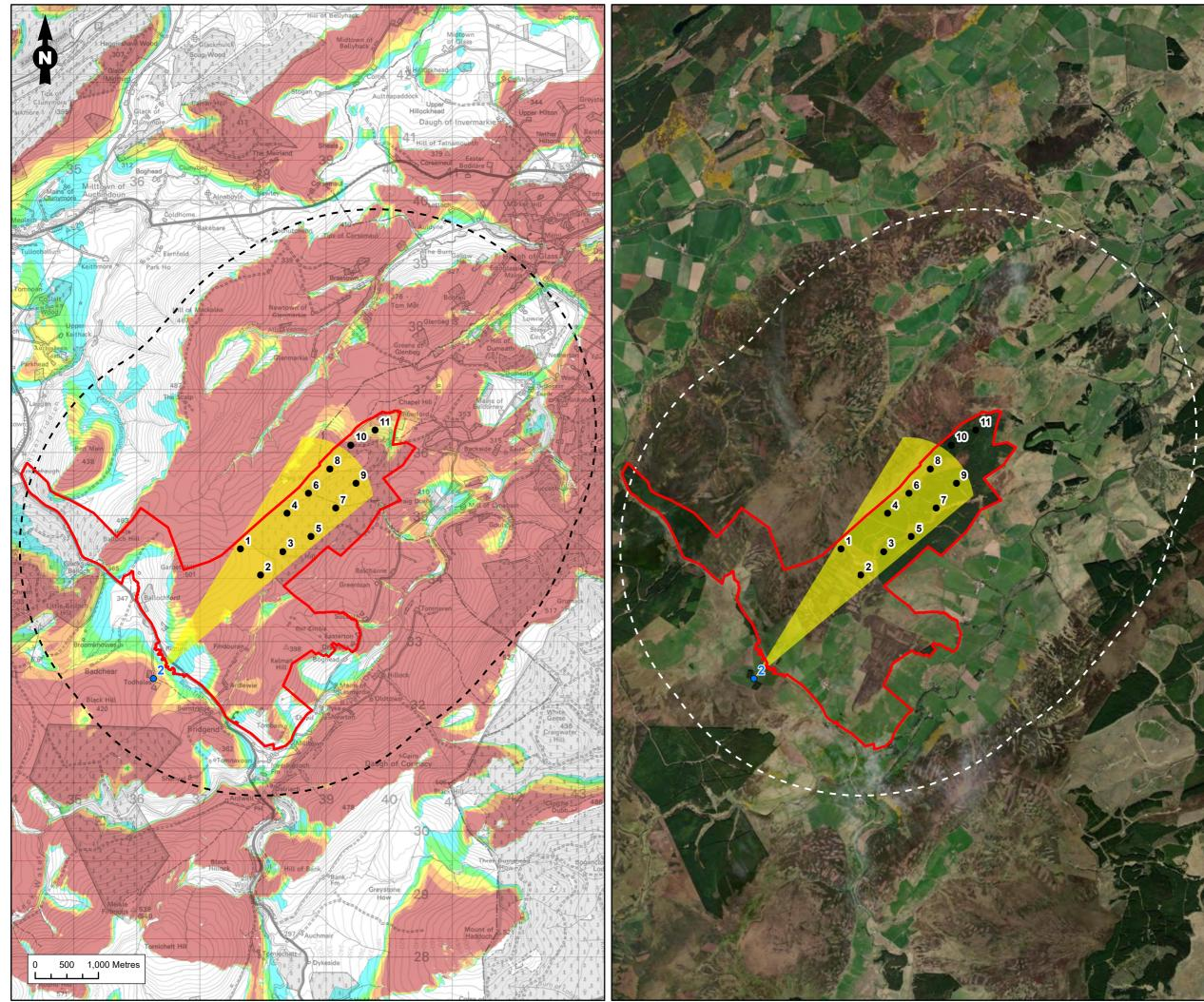
Project Number	Figure No.	
1620010178	5.7.0	
Date	Prepared By	
May 2022	AB	
Scale	Issue	
1:35,000 @A3	1	
Client Craig Watch Wind Farm Limited		
RAMBOLL		

Coordinate System: British National Grid. Projection: Transverse Mercator. Datum: OSGB 1936.



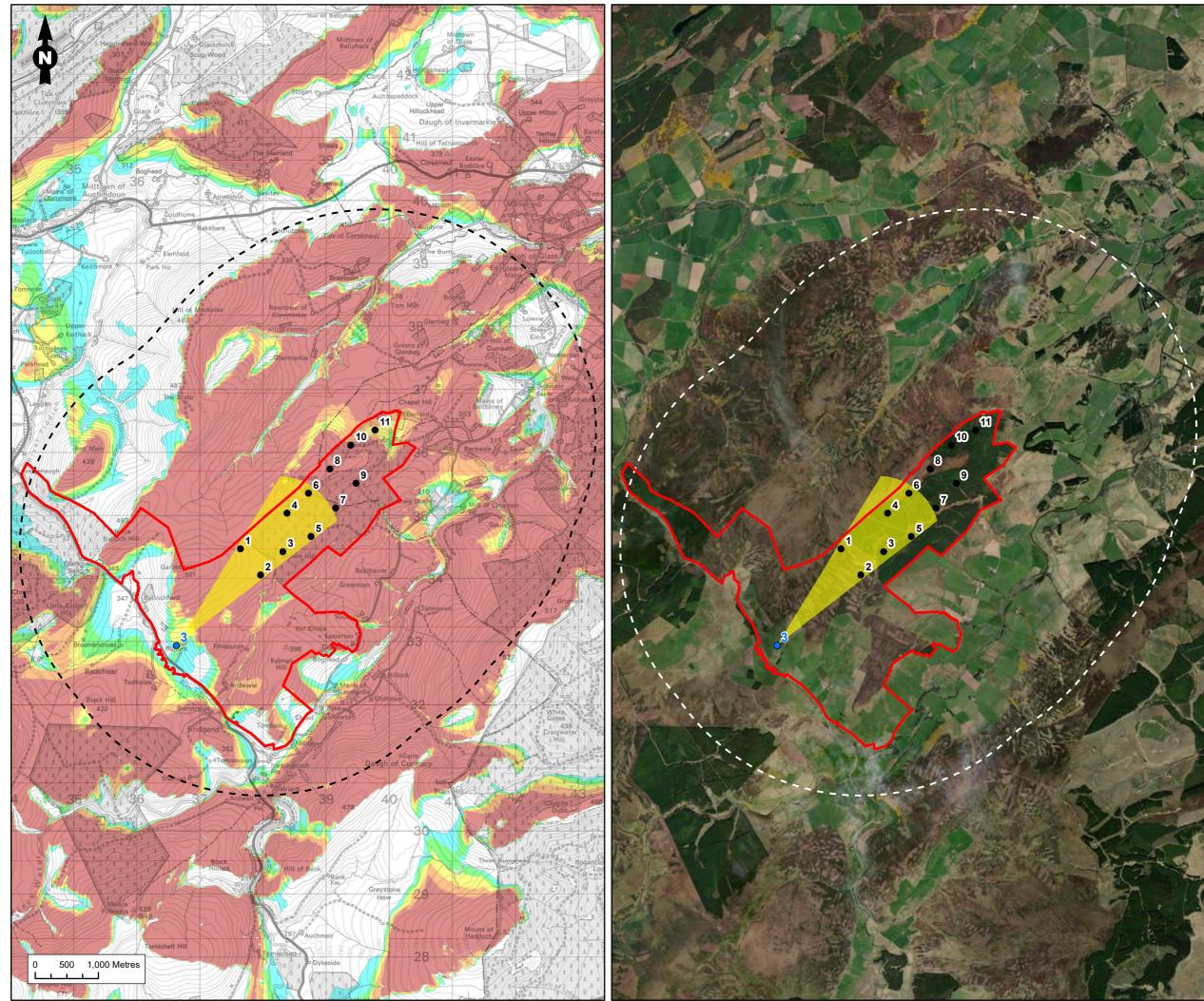
Reproduced from Ordnance Survey digital map data © Crown copyright 2022. All rights reserved. Licence number 0100031673.

Legend			
	Site Boundary		
•	Proposed Turbine		
	3.5 km Radius from O Turbines	uter	
•	Assessed Residential	Properties	
	Theoretical Horizontal View Occupied by Pro Turbines		
Number o Level (20	of Turbines Visible at I 0m)	Blade Tip	
	1 to 2		
	3 to 4		
	5 to 6		
	7 to 8		
	9 to 11		
Figure Title	5.7.1f: RVA Prope	ertv 1	
5	•	,	
Project Nam			
Craig Watch Wind Farm EIA Report			
Project Number Figure No.			
1620010178 5.7.1f		-	
May 202	22	Prepared By DP	
Scale Issue			
1:57,000 @A3 1 Client			
Craig Watch Wind Farm Limited			
RAMBOLL			
RAMBOLL			



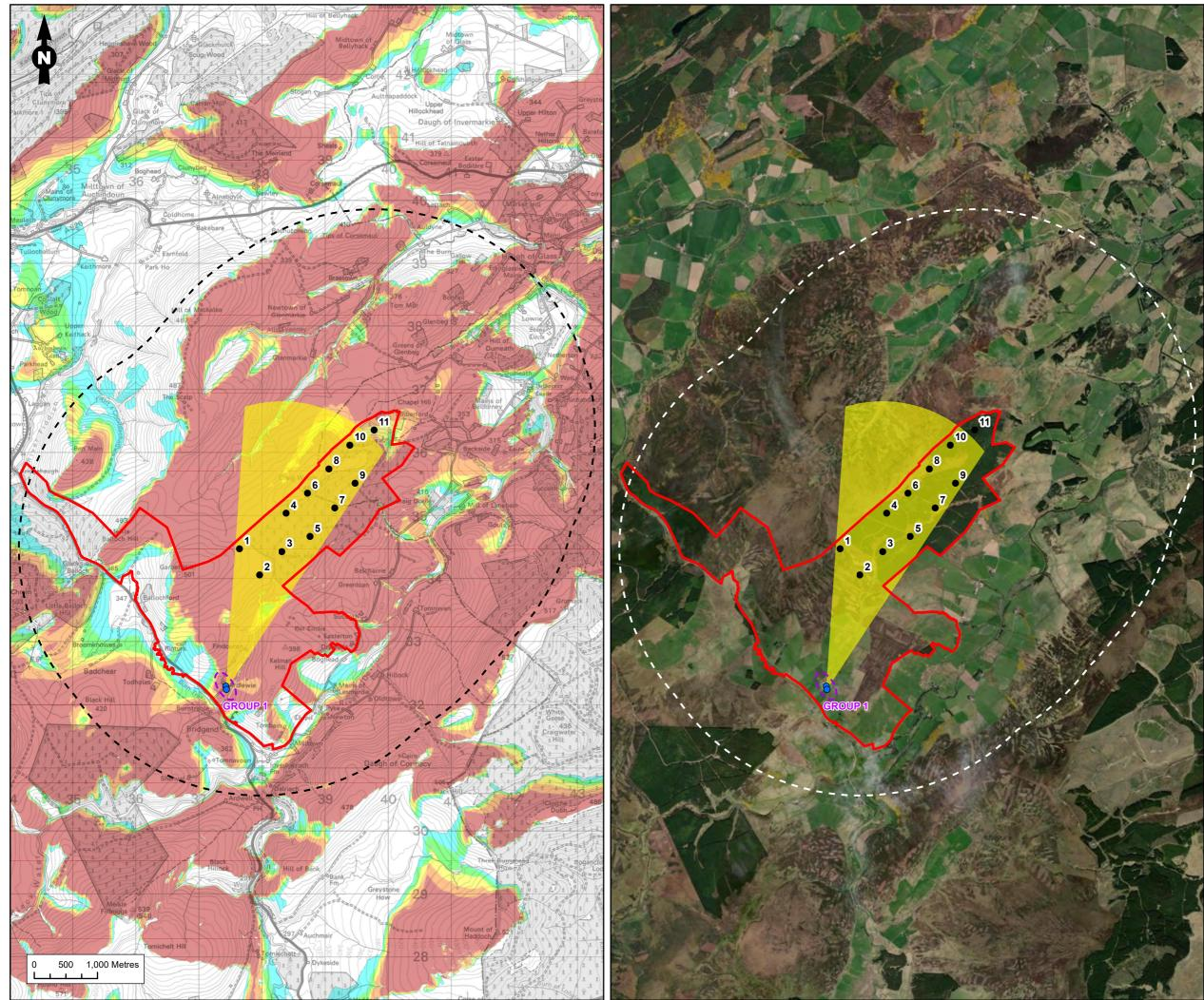
Reproduced from Ordnance Survey digital map data © Crown copyright 2022. All rights reserved. Licence number 0100031673.

Legend			
	Site Boundary		
•	Proposed Turbine		
	 3.5 km Radius from Outer Turbines 		
•	Assessed Residential	Properties	
	Theoretical Horizontal View Occupied by Pro Turbines		
Number o Level (20	of Turbines Visible at I 0m)	Blade Tip	
	1 to 2		
	3 to 4		
	5 to 6		
	7 to 8		
	9 to 11		
Figure Title			
Figure	5.7.2f: RVA Prope	erty 2	
Project Nan	ne .		
Craig Watch Wind Farm EIA Report			
Project Number Figure No.			
1620010178		5.7.2f	
DatePrepared BMay 2022DP			
Scale Issue 1.57 000 @∆3 1			
Client			
Craig Watch Wind Farm Limited			
	RAMBOLL		




Reproduced from Ordnance Survey digital map data © Crown copyright 2022. All rights reserved. Licence number 0100031673.

Legend			
	Site Boundary		
•	Proposed Turbine		
	 3.5 km Radius from Outer I Turbines 		
•	Assessed Residential	Properties	
	Theoretical Horizontal View Occupied by Pro Turbines		
Number o Level (20	of Turbines Visible at I 0m)	Blade Tip	
	1 to 2		
	3 to 4		
	5 to 6		
	7 to 8		
	9 to 11		
Figure Title			
•	5.7.3f: RVA Prope	erty 3	
Project Nam	20		
Project Name Craig Watch Wind Farm			
EIA Report			
Project Num 162001		Figure No. 5.7.3f	
Date Prepared			
May 2022 DP Scale Issue			
1:57,000 @A3 1			
Client Craig Watch Wind Farm Limited			
DAMPOLI			
RAMBOLL			

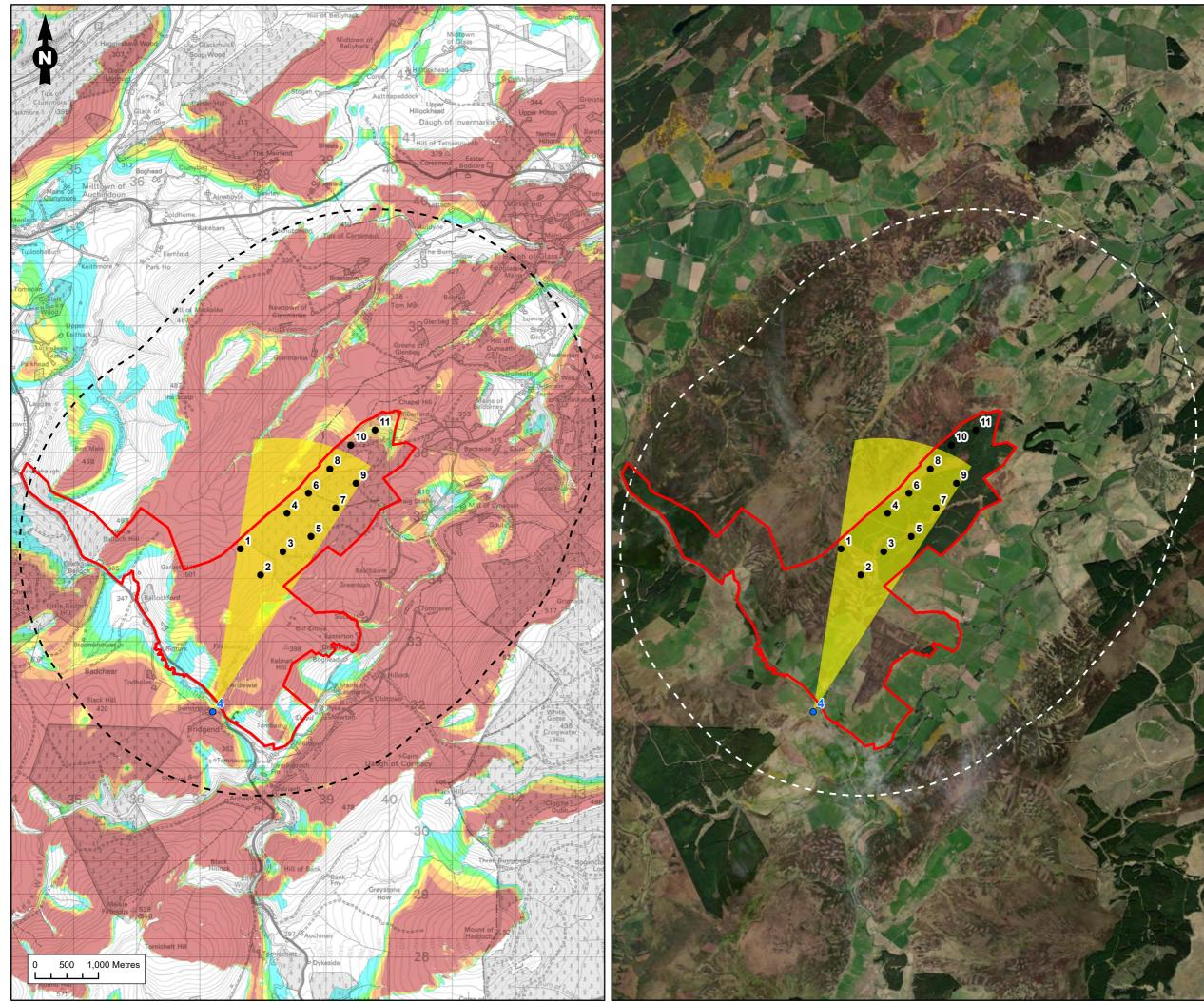


Reproduced from Ordnance Survey digital map data © Crown copyright 2022. All rights reserved. Licence number 0100031673.

Legend

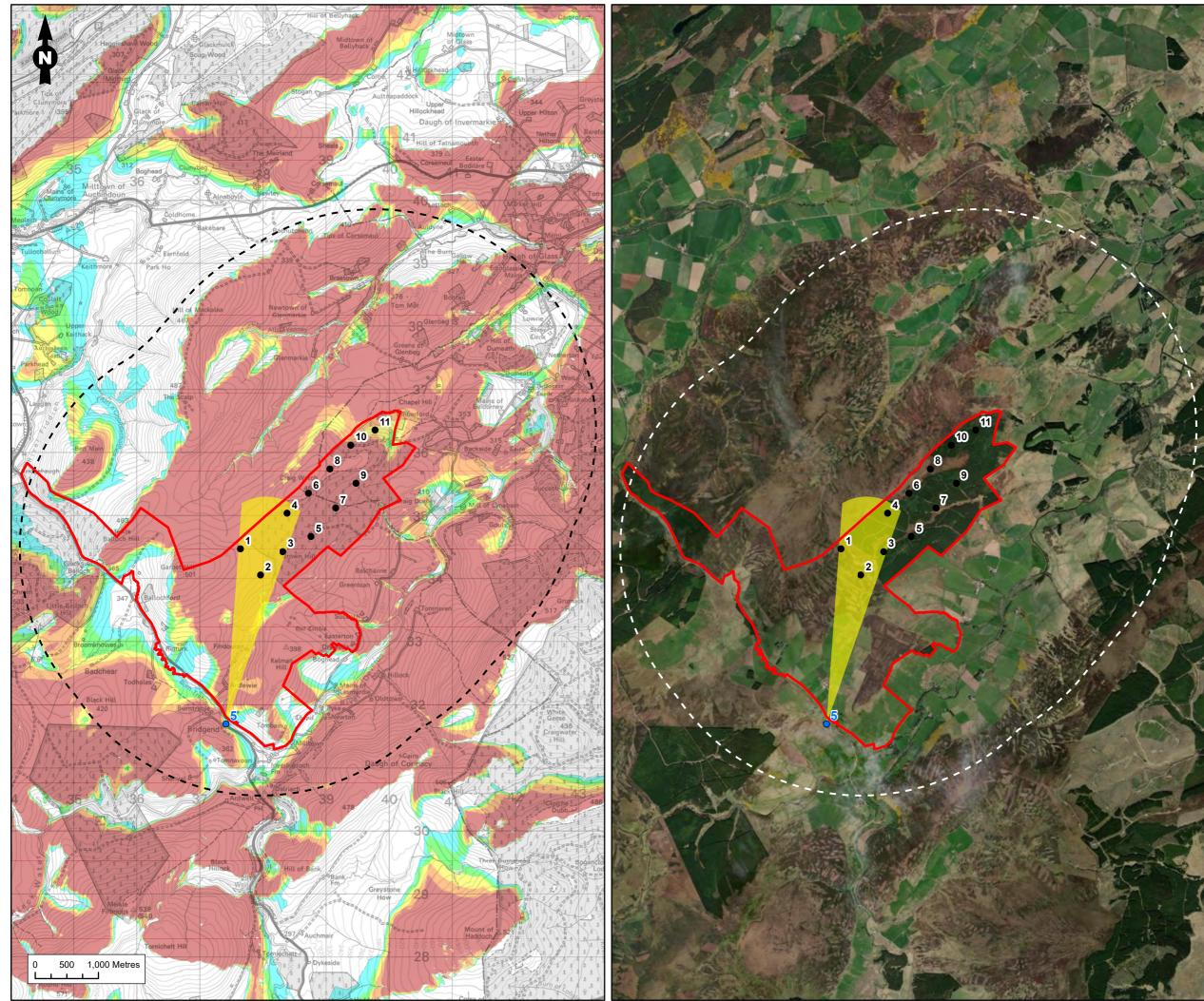


Coordinate System: British National Grid. Projection: Transverse Mercator. Datum: OSGB 1936.



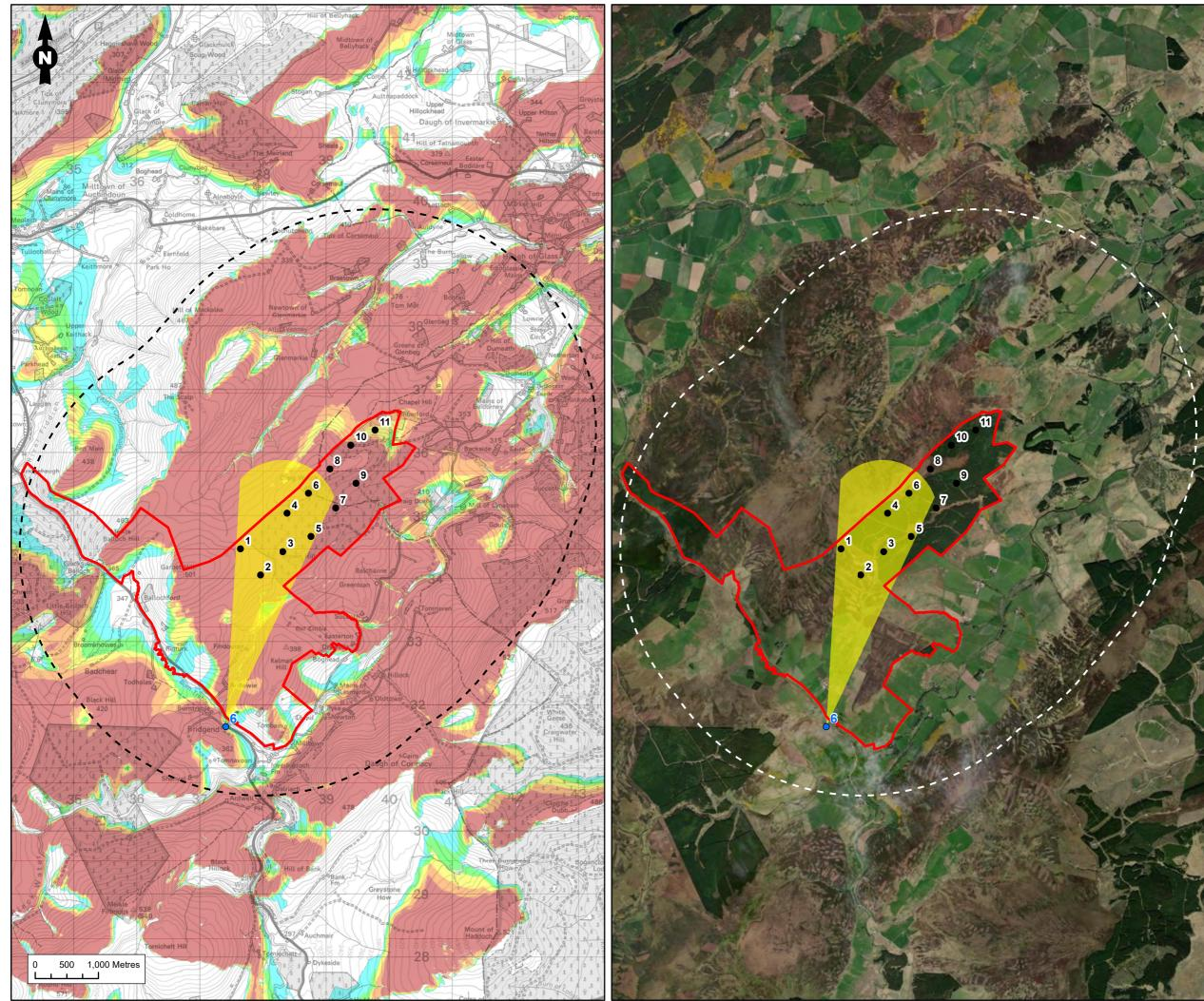
Reproduced from Ordnance Survey digital map data © Crown copyright 2022. All rights reserved. Licence number 0100031673.

Legend			
	Site Boundary		
•	Proposed Turbine		
[]]]	3.5 km Radius from Outer Turbines		
•	Assessed Residential	Properties	
	Theoretical Horizontal View Occupied by Pro Turbines		
Number o Level (20	of Turbines Visible at I 0m)	Blade Tip	
	1 to 2		
	3 to 4		
	5 to 6		
	7 to 8		
	9 to 11		
Figure Title			
Figure	5.7.5f: RVA Prope	erty 4	
Project Name			
Craig Watch Wind Farm EIA Report			
Project Number Figure No.			
1620010178 5.7.5f Date Prepared E			
May 2022 DP			
Scale Issue 1:57,000 @A3 1			
Client Craig Watch Wind Farm Limited			
RAMBOLL			



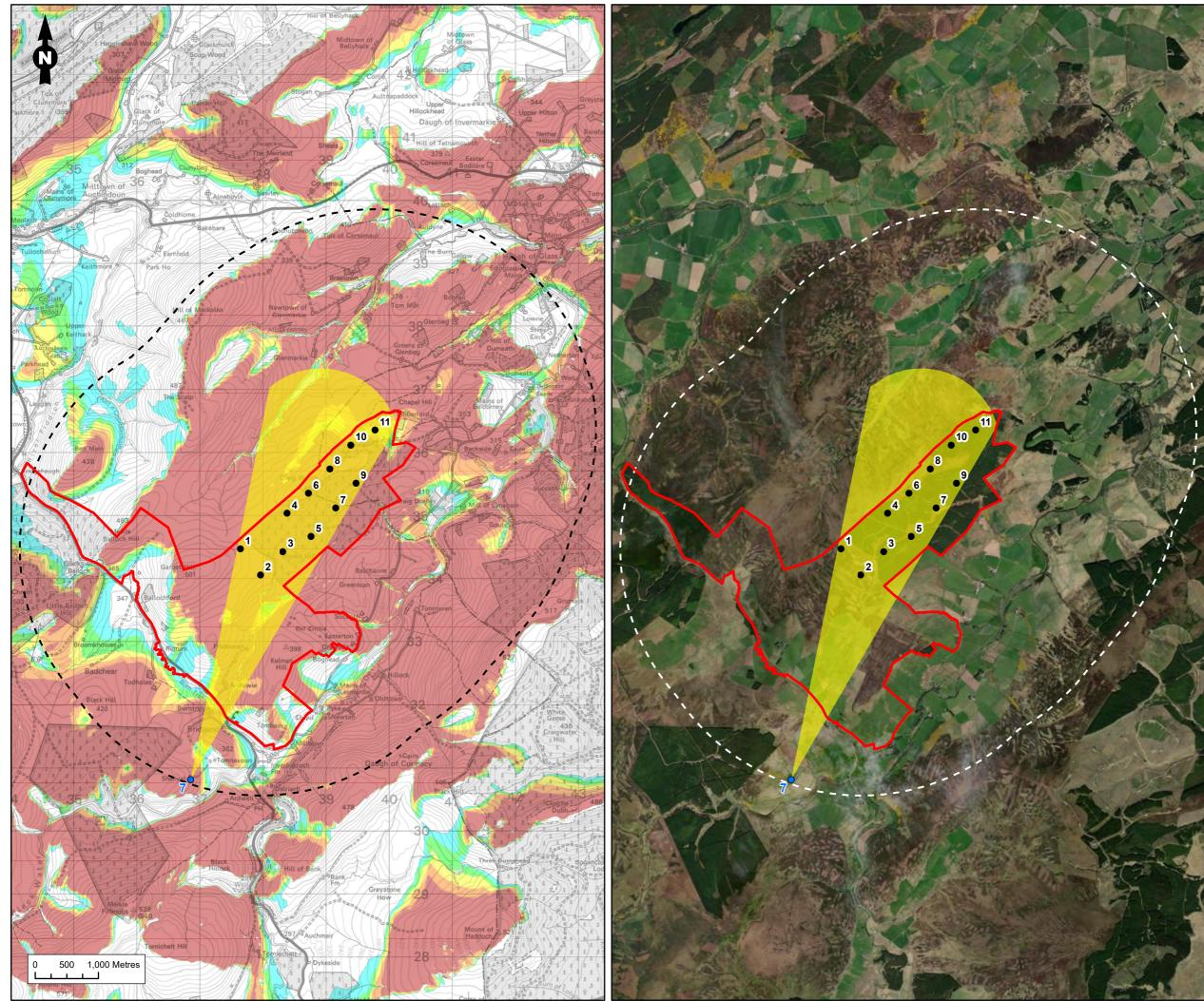
Reproduced from Ordnance Survey digital map data © Crown copyright 2022. All rights reserved. Licence number 0100031673.

Legend			
	Site Boundary		
•	Proposed Turbine		
[]	 3.5 km Radius from Outer Turbines 		
•	Assessed Residential	Properties	
	Theoretical Horizontal View Occupied by Pro Turbines		
Number o Level (20	of Turbines Visible at I 0m)	Blade Tip	
	1 to 2		
	3 to 4		
	5 to 6		
	7 to 8		
	9 to 11		
Figure Title			
Figure	5.7.6f: RVA Prope	erty 5	
Project Nam			
Project Name Craig Watch Wind Farm			
EIA Report			
Project Number Figure No. 1620010178 5.7.6f			
Date Prepared B			
May 2022 DP Scale Issue			
1:57,000 @A3 1			
Client Craig Watch Wind Farm Limited			
RAMBOLL			
RAMBOLL			



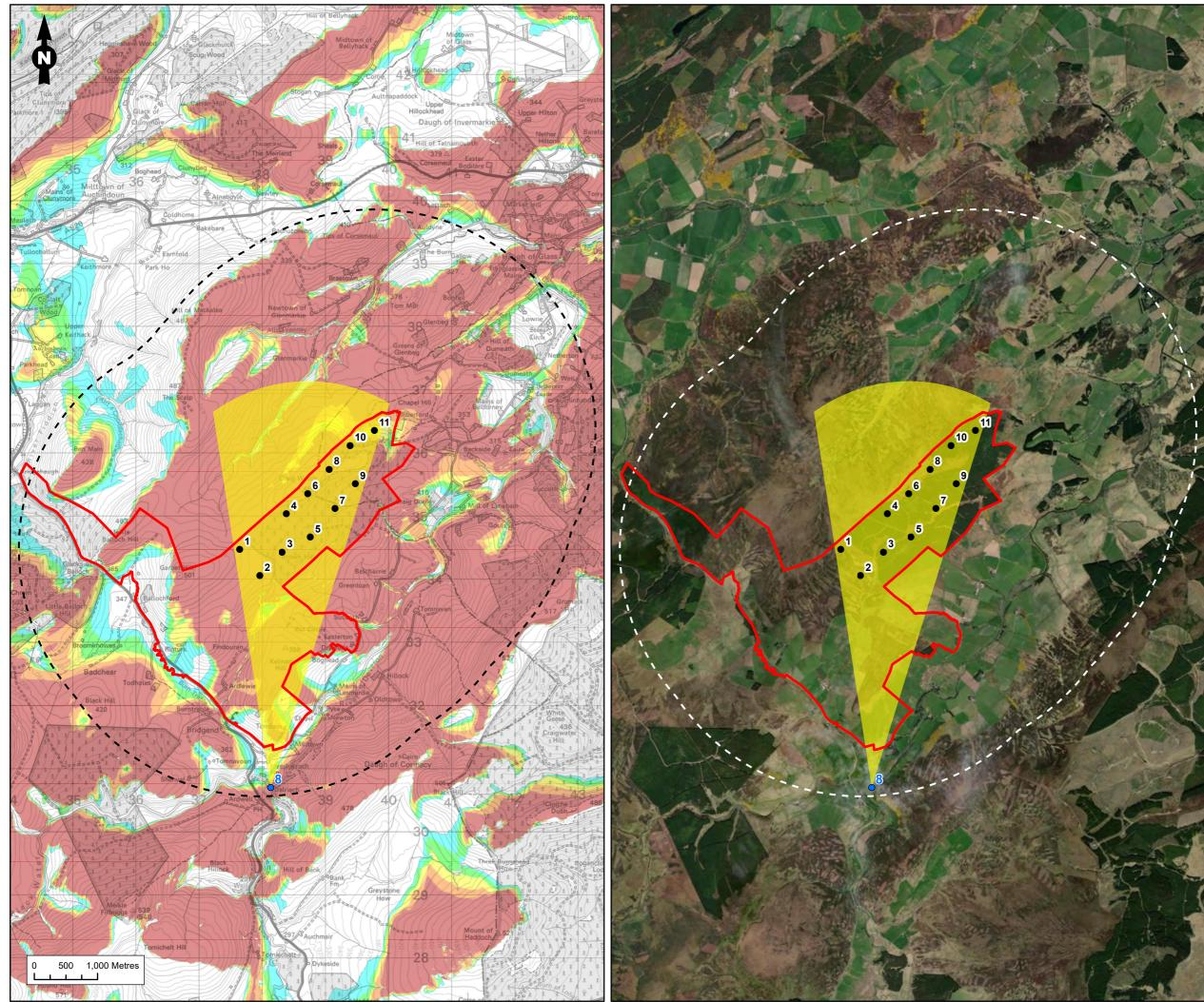
Reproduced from Ordnance Survey digital map data © Crown copyright 2022. All rights reserved. Licence number 0100031673.

Legend			
Site Boundary			
•	Proposed Turbine		
	<pre> I 3.5 km Radius from Outer L I Turbines</pre>		
•	Assessed Residential	Properties	
	Theoretical Horizontal View Occupied by Pro Turbines		
Number o Level (20	of Turbines Visible at I 0m)	Blade Tip	
	1 to 2		
	3 to 4		
	5 to 6		
	7 to 8		
	9 to 11		
Figure Title			
Figure	5.7.7f: RVA Prope	erty 6	
Project Nam			
Craig Watch Wind Farm EIA Report			
Project Num 162001		Figure No. 5.7.7f	
Date		Prepared By	
May 2022 DP Scale Issue			
1:57,000 @A3 1			
Client Craig Watch Wind Farm Limited			
RAMBOLL			
RAMBOLL			

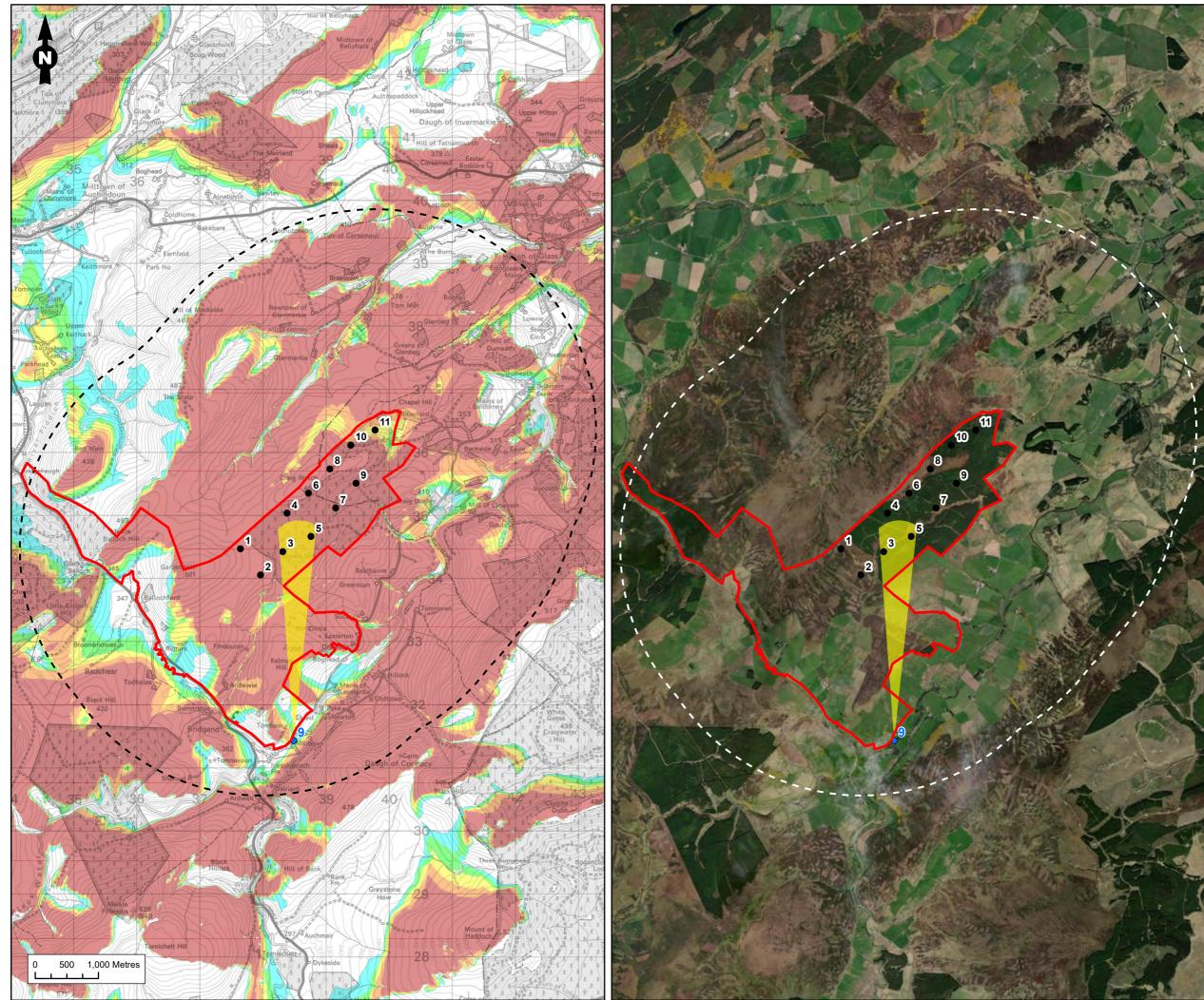


Reproduced from Ordnance Survey digital map data © Crown copyright 2022. All rights reserved. Licence number 0100031673.

Legend			
Site Boundary			
٠	Proposed Turbine		
	 3.5 km Radius from Outer I Turbines 		
•	Assessed Residential	Properties	
	Theoretical Horizontal View Occupied by Pro Turbines		
Number Level (20	of Turbines Visible at	Blade Tip	
	1 to 2		
	3 to 4		
	5 to 6		
	7 to 8		
	9 to 11		
Figure Title			
Figure 5.7.8f: RVA Property 7			
Project Nan			
Craig Watch Wind Farm EIA Report			
Project Number Figure No.			
1620010178 Date		5.7.8f Prepared By	
May 2022 DP			
Scale Issue 1:57,000 @A3 1			
Client Craig Watch Wind Farm Limited			
RAMBOLL			

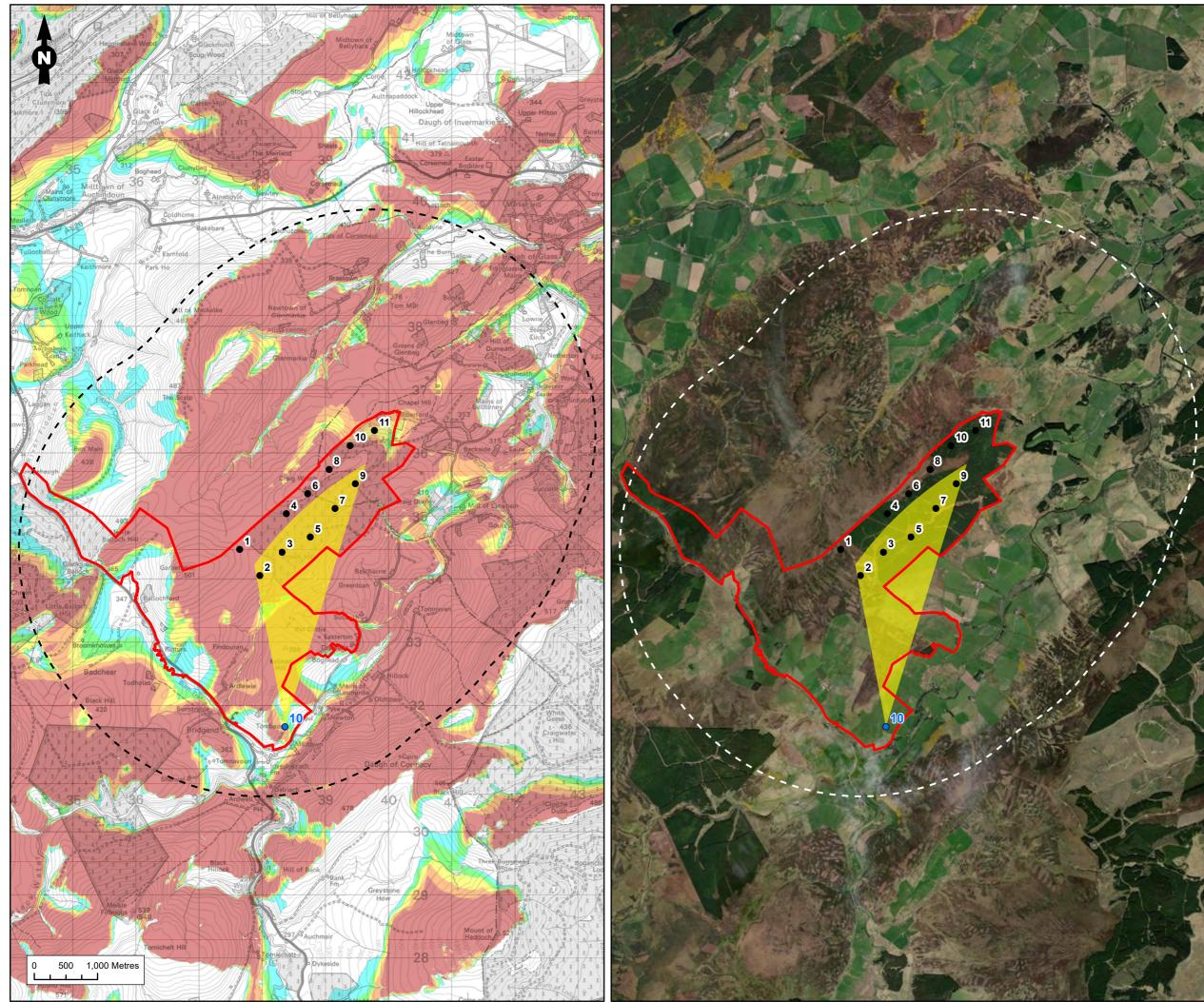


Reproduced from Ordnance Survey digital map data © Crown copyright 2022. All rights reserved. Licence number 0100031673.



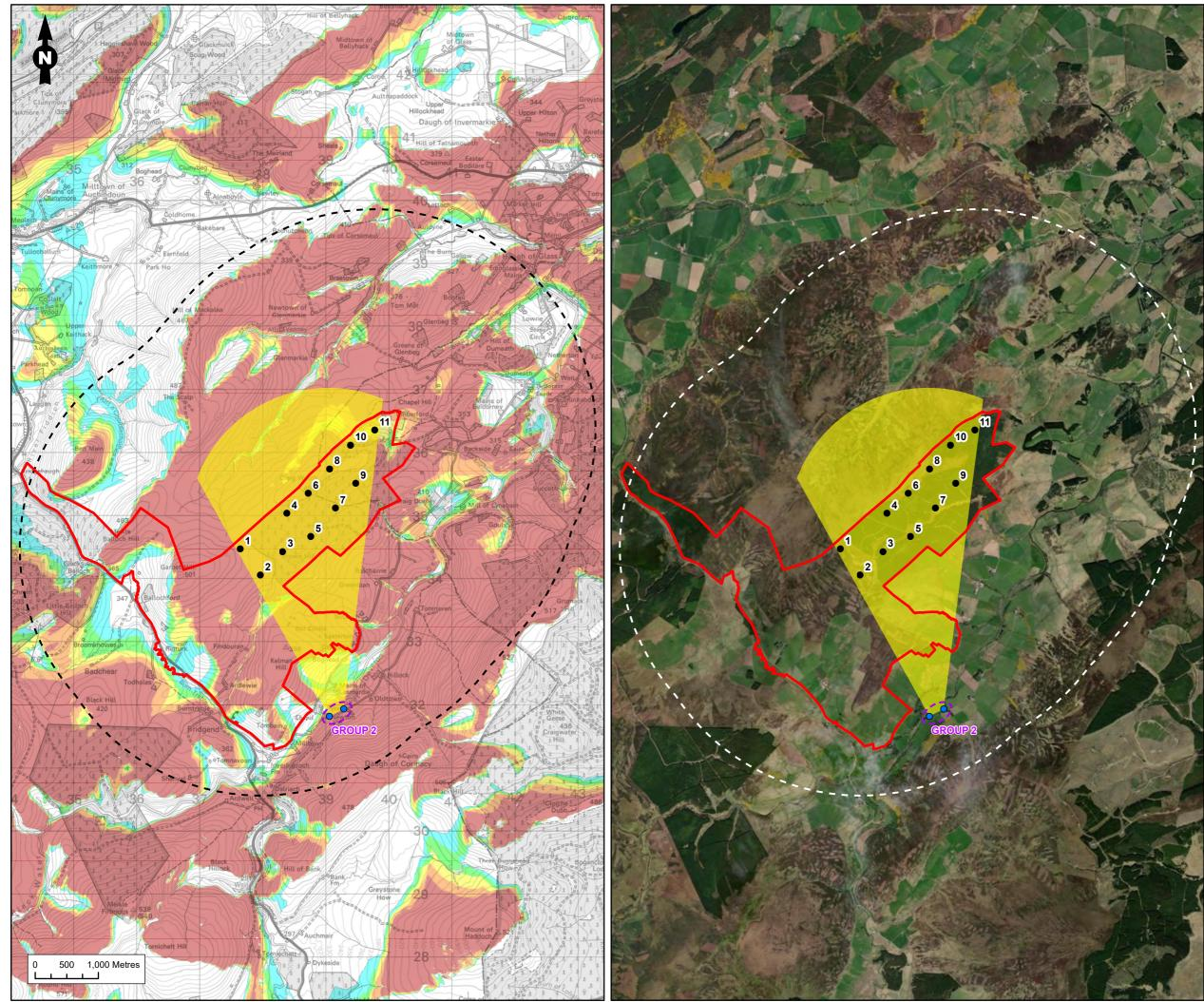
Reproduced from Ordnance Survey digital map data © Crown copyright 2022. All rights reserved. Licence number 0100031673.

Legend	k		
	Site Boundary		
•	Proposed Turbine		
·	3.5 km Radius from O Turbines	uter	
•	Assessed Residential	Properties	
	Theoretical Horizontal View Occupied by Pro Turbines		
Number o Level (20	of Turbines Visible at I 0m)	Blade Tip	
	1 to 2		
	3 to 4		
	5 to 6		
	7 to 8		
	9 to 11		
Figure Title Figure 5.7.10f: RVA Property 9			
Figure	5.7.101. KVA FIOP	erty 9	
Project Nam			
Craig Watch Wind Farm EIA Report			
Project Num 162001		Figure No.	
Date	5178	5.7.10f Prepared By	
May 202	22	DP	
Scale		lssue 1	
Client			
Craig Watch Wind Farm Limited			
RAMBOLL			




Reproduced from Ordnance Survey digital map data © Crown copyright 2022. All rights reserved. Licence number 0100031673.

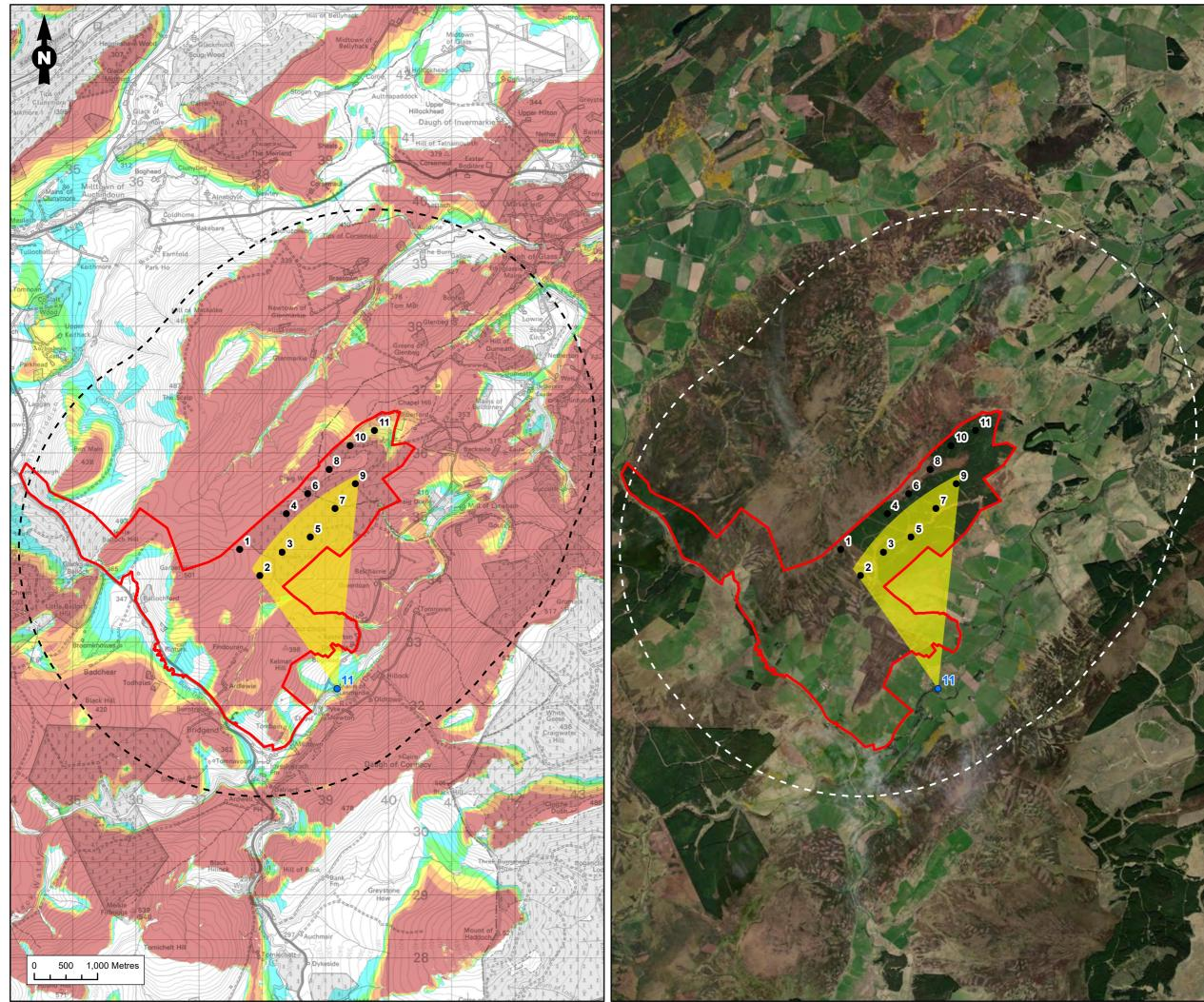
Legend	1		
	Site Boundary		
•	Proposed Turbine		
[]]]	3.5 km Radius from O Turbines	uter	
•	Assessed Residential	Properties	
	Theoretical Horizontal View Occupied by Pro Turbines		
Number o Level (20	of Turbines Visible at I 0m)	Blade Tip	
	1 to 2		
	3 to 4		
	5 to 6		
	7 to 8		
	9 to 11		
Figure Title Figure 5.7.11f: RVA Property 10			
Figure	ο.τ.τ.ι. κνα ειομ		
Project Nam			
Craig Watch Wind Farm EIA Report			
Project Num		Figure No.	
1620010 Date	5178	5.7.11f Prepared By	
May 202	22	DP	
Scale 1:57,000) @A3	lssue 1	
Client Craig Watch Wind Farm Limited			
RAMBOLL			



Reproduced from Ordnance Survey digital map data © Crown copyright 2022. All rights reserved. Licence number 0100031673.

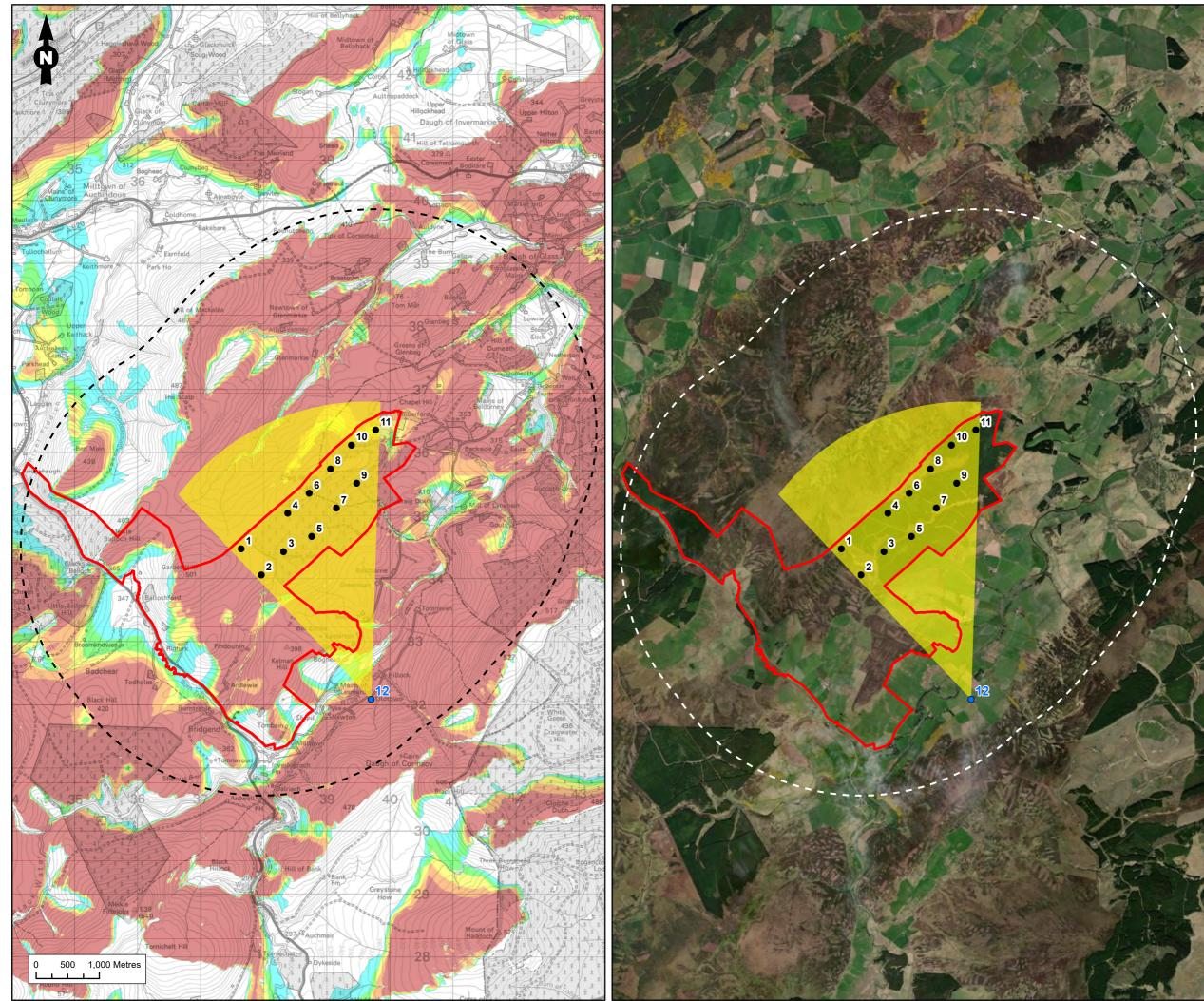
Legend





Reproduced from Ordnance Survey digital map data © Crown copyright 2022. All rights reserved. Licence number 0100031673.

Legend	ł			
	Site Boundary			
•	Proposed Turbine			
[]]]	3.5 km Radius from Outer Turbines			
•	Assessed Residential Properties			
	Theoretical Horizontal Angle of View Occupied by Proposed Turbines			
Number of Turbines Visible at Blade Tip Level (200m)				
	1 to 2			
	3 to 4			
	5 to 6			
	7 to 8			
	9 to 11			
Figuro Titlo				
Figure Title Figure 5.7.13f: RVA Property 11				
Project Name Craig Watch Wind Farm				
EIA Report				
Project Num		Figure No.		
1620010178 Date		5.7.13f Prepared By		
May 202	22	DP		
Scale) @A3	lssue 1		
1:57,000 @A3 1 Client Image: Client state stat				
RAMBOLL				



Reproduced from Ordnance Survey digital map data © Crown copyright 2022. All rights reserved. Licence number 0100031673.

Legend	1			
	Site Boundary			
•	Proposed Turbine			
	 3.5 km Radius from Outer Turbines 			
•	Assessed Residential	Properties		
	Theoretical Horizontal View Occupied by Pro Turbines			
Number of Turbines Visible at Blade Tip Level (200m)				
	1 to 2			
	3 to 4			
	5 to 6			
	7 to 8			
	9 to 11			
Figure Title				
Figure 5.7.14f: RVA Property 12				
Project Name				
Craig Watch Wind Farm EIA Report				
Project Num		Figure No. 5.7.14f		
1620010178 5.7.1 Date Prepare				
May 202	22	DP		
Scale 1:57,000) @A3	lssue 1		
Client Craig Watch Wind Farm Limited				
RAMBOLL				