



## Craig Watch Wind Farm

Environmental Impact Assessment Report

Volume 3b: Visualisations

June 2022



Environmental Impact Assessment Report

CRAIG WATCH WIND FARM

## **Volume 3b: Visualisations - Table of Contents**

Chapter 1: Introduction

N/A

Chapter 2: Development Description

N/A

Chapter 3: Design Evolution and Alternatives

N/A

Chapter 4: Planning Legislation and Policy

N/A

Chapter 5: Seascape, Landscape and Visual Amenity

Figures 5.9a-f: Viewpoint 1: Minor Road, Deveron Valley

Figures 5.10a-f: Viewpoint 2: Haugh of Glass

Figures 5.11a-f: Viewpoint 3: Corsemaul Drive, Dufftown

Figures 5.12a-f: Viewpoint 4: A941 North of Dufftown

Figures 5.13a-f: Viewpoint 5: Ben Aigan

Figures 5.14a-j: Viewpoint 6: Ben Rinnes

Figures 5.15a-h: Viewpoint 7: Corryhabbie Hill

Figures 5.16a-h: Viewpoint 8: Little Geal Charn

Figures 5.17a-f: Viewpoint 9: The Buck

Figures 5.18a-f: Viewpoint 10: Tap o'Noth

Figures 5.19a-f: Viewpoint 11: Meikle Balloch Hill

Figures 5.20a-f: Viewpoint 12: B9016 at Aultmore

Figures 5.21a-h: Viewpoint 13: A920 near Wester Bodilare

Figures 5.22a-f: Viewpoint 14: Mither Tap View Point

Figures 5.23a-f: Viewpoint 15: Clashmach Hill

Figures 5.24a-f: Viewpoint 16: A941 near The Grouse Inn Public House

Figures 5.25a-f: Viewpoint 17: Cromdale Hills

Figures 5.26a-f: Viewpoint 18: Auchindoun Castle (on approach)

Figures 5.27a-f: Viewpoint 19:: A941 near Cabrach

Chapter 6: Cultural Heritage

Figure 3.12a-f: Cultural Heritage: Jock's Hill (view including Auchindoun Castle).

Figure 3.13a-f: Cultural Heritage: Auchindoun Castle (on approach).

Figure 3.14a-f: Cultural Heritage: Auchindoun Castle (from southern entrance).

Figure 3.15a-d: Cultural Heritage: Balvenie Castle.

Figure 3.16a-f: Craig Dorney.

Figure 3.21a-f: Cultural Heritage: Tap o'Noth.

Figure 3.29a-f: Cultural Heritage: Auchindoun Castle

Chapter 7: Ecology

N/A

Chapter 8: Ornithology

N/A

Chapter 9: Hydrology, Hydrogeology and Geology

N/A

Chapter 10: Traffic, Transport and Access

N/A

Chapter 11: Noise and Vibration

N/A

Chapter 12: Aviation and Telecommunications

N/A

Chapter 13: Socioeconomics

N/A

Chapter 14: Shadow Flicker

N/A

Chapter 15: Climate Change


N/A

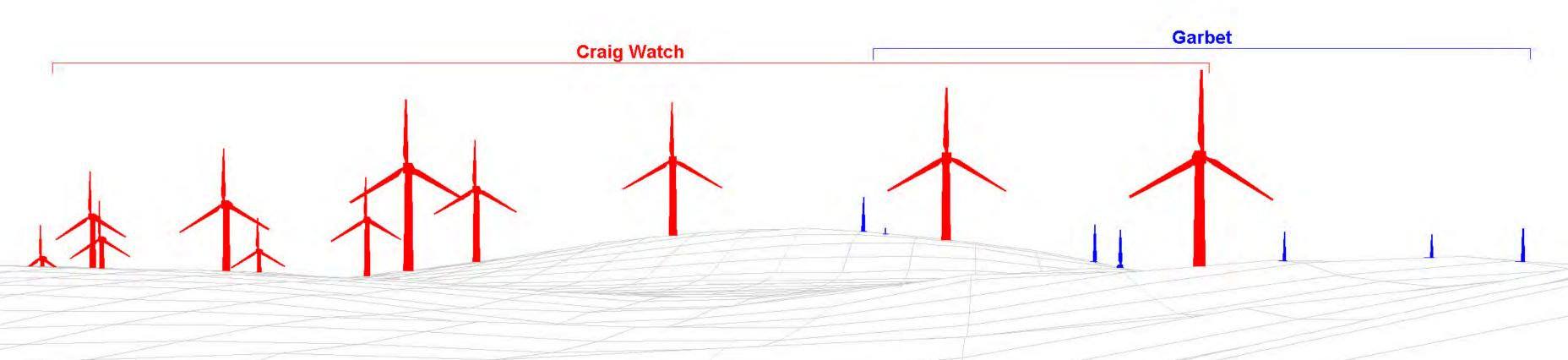
Chapter 16: Summary and Mitigation

N/A

Volume 3b: Visualisations

Table of Contents





Wireline Drawing - Proposed Craig Watch Turbines Shown In Red

Figure: 5.9a Viewpoint 1: Minor Road, Deveron Valley

Craig Watch Wind Farm Environmental Impact Assessment (EIAR) Report






OS reference: Eye Level: Direction of view: Distance to Development: 341293 836153 295m AOD Horizontal field of view: Principal distance:

(90° cylindrical projection) Camera: 812.5mm Lens: Camera height: Date and time:

Nikon D750 50mm (Nikon AF 50mm f/1.4) 1.5m AGL 06/11/2020 09:21







OS reference:
Eye Level:
Direction of view:
Distance to Development:

341293 836153 295m AOD 339° 1.53km Horizontal field of view: Principal distance: (90° cylindrical projection) Camera: 812.5mm Lens: Camera height:

Camera: Nikon D750
Lens: 50mm (Nikon AF 50mm f/1.4)
Camera height: 1.5m AGL
Date and time: 06/11/2020 09:21



Wind Farm Status Turbine Colour Key



Figure: 5.9b
Viewpoint 1: Minor Road, Deveron Valley




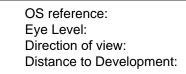
Figure: 5.9c
Viewpoint 1: Minor Road, Deveron Valley

Craig Watch Wind Farm Environmental Impact Assessment (EIAR) Report









341293 836153 295m AOD 69° 1.53km

Horizontal field of view: Principal distance: (90° cylindrical projection) Camera: 812.5mm Lens: Camera he

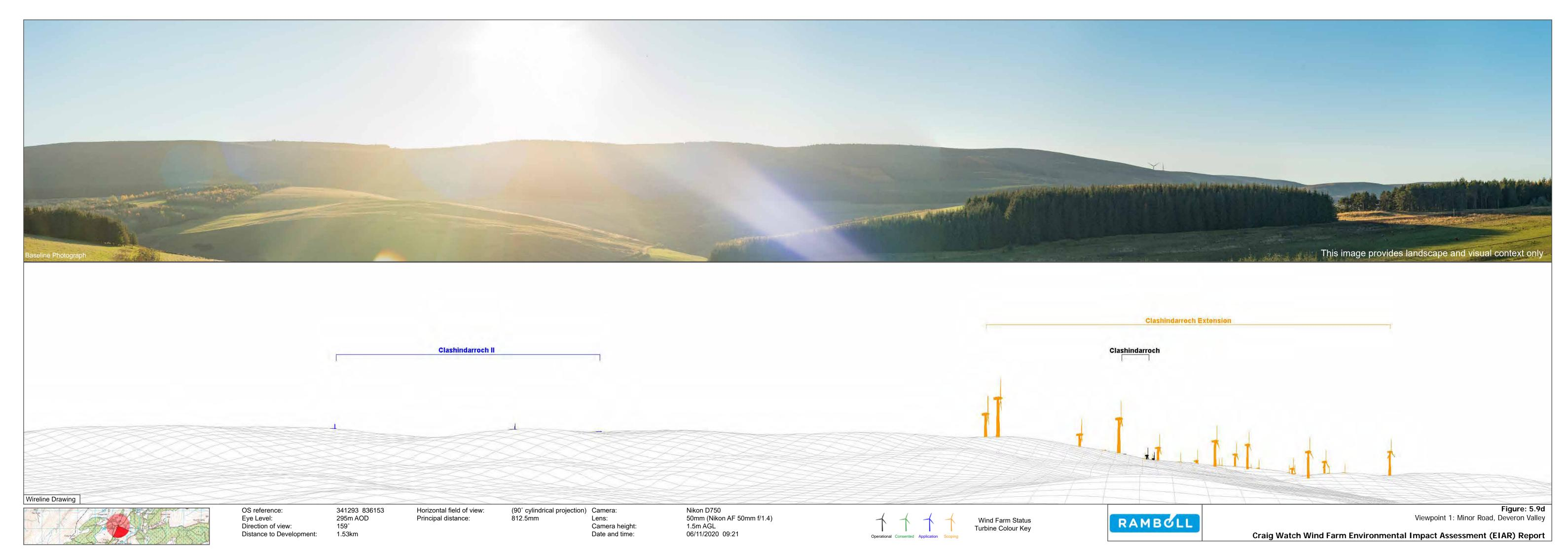
 Camera:
 Nikon D750

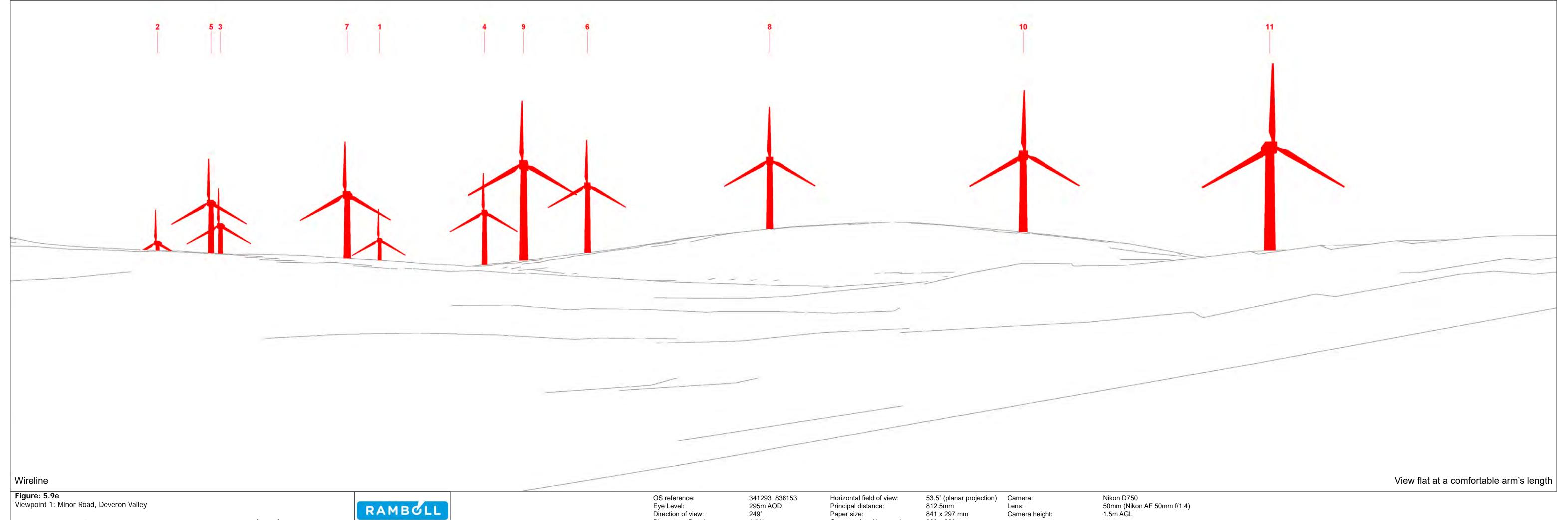
 Lens:
 50mm (Nikon AF 50mm f/1.4)

 Camera height:
 1.5m AGL

 Date and time:
 06/11/2020 09:21










341293 836153 295m AOD 249° 1.53km

Horizontal field of view: 53.5° (planar projection) Camera:
Principal distance: 812.5mm Lens:
Paper size: 841 x 297 mm Camera height:
Correct printed image size: 820 x 260 mm Date and time:

Nikon D750 50mm (Nikon AF 50mm f/1.4) 1.5m AGL 06/11/2020 09:21

RAMBOLL

Figure: 5.9f Viewpoint 1: Minor Road, Deveron Valley





3.80km



Wireline Drawing - Proposed Craig Watch Turbines Shown In Red

Figure: 5.10a
Viewpoint 2: Haugh of Glass

Craig Watch Wind Farm Environmental Impact Assessment (EIAR) Report







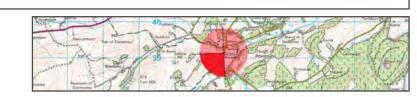
OS reference: Direction of view: Distance to Development: 342359 839140 198m AOD 222° Horizontal field of view: Principal distance:


(90° cylindrical projection) Camera: 812.5mm Lens:

Camera height:

Date and time:

Nikon D750 50mm (Nikon AF 50mm f/1.4) 1.5m AGL 06/11/2020 09:01





40 mm Weight Carelle C

OS reference: 342359 839140
Eye Level: 198m AOD
Direction of view: 312°
Distance to Development: 3.80km

Horizontal field of view: Principal distance: (90° cylindrical projection) Camera: 812.5mm Lens:

 Camera:
 Nikon D750

 Lens:
 50mm (Nikon AF 50mm f/1.4)

 Camera height:
 1.5m AGL

 Date and time:
 06/11/2020 09:01



Wind Farm Status Turbine Colour Key



Figure: 5.10b
Viewpoint 2: Haugh of Glass



Cairnborrow


Wireline Drawing

Figure: 5.10c
Viewpoint 2: Haugh of Glass



342359 839140 198m AOD 42°

3.80km





OS reference: Eye Level: Direction of view:
Distance to Development:

342359 839140 198m AOD 132° 3.80km

Horizontal field of view: Principal distance:

(90° cylindrical projection) Camera: 812.5mm Lens:

Camera height: Date and time:

Nikon D750 50mm (Nikon AF 50mm f/1.4) 1.5m AGL 06/11/2020 09:01



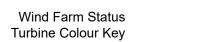
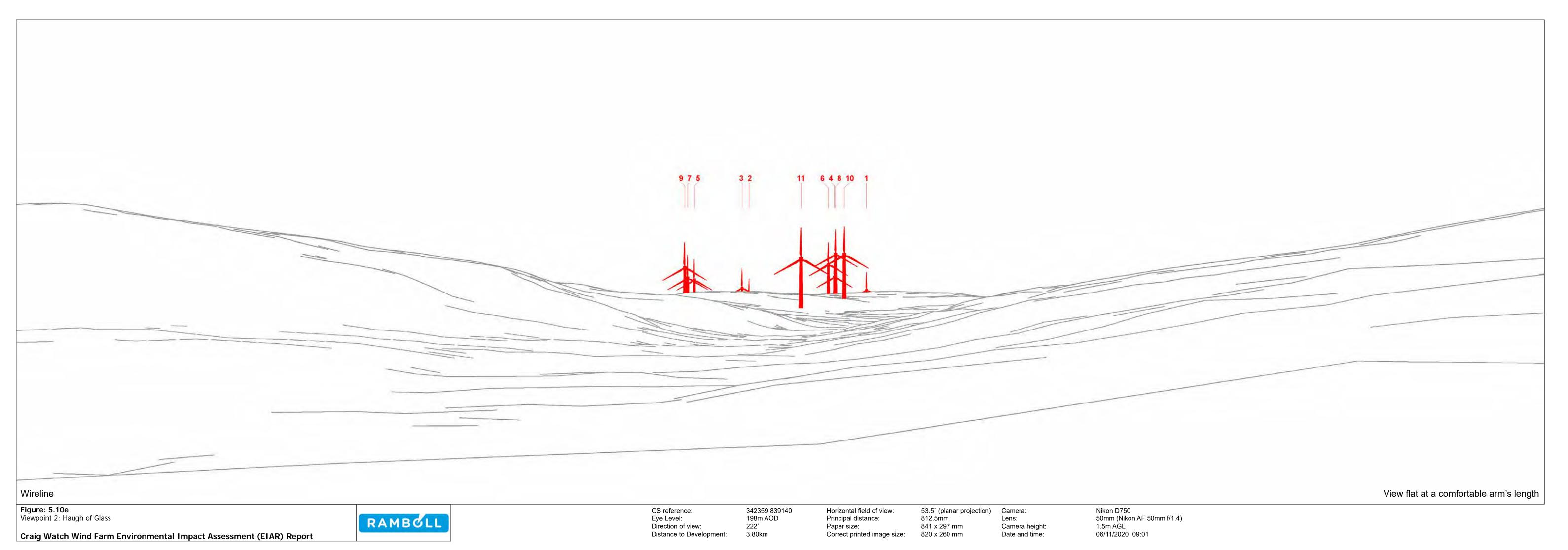





Figure: 5.10d Viewpoint 2: Haugh of Glass





342359 839140 198m AOD 222° 3.80km

Horizontal field of view:
Principal distance:
Paper size: Correct printed image size:


53.5° (planar projection) 812.5mm 841 x 297 mm 820 x 260 mm

Lens:
Camera height:
Date and time:

Nikon D750 50mm (Nikon AF 50mm f/1.4) 1.5m AGL 06/11/2020 09:01

RAMBOLL

Figure: 5.10f Viewpoint 2: Haugh of Glass



Garbet

Wireline Drawing - Proposed Craig Watch Turbines Shown In Red

Figure: 5.11a
Viewpoint 3: Corsemaul Drive, Dufftown

Craig Watch Wind Farm Environmental Impact Assessment (EIAR) Report







Eye Level:
Direction of view:
Distance to Development:

332922 840010 Horiz 168m AOD Princ 130° 7.28km

Horizontal field of view: (90° cylind Principal distance: 812.5mm

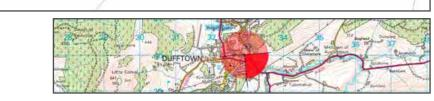
(90° cylindrical projection) Camera: 812.5mm Lens: Camera he

 Action
 Camera:
 Nikon D750

 Lens:
 50mm (Nikon AF 50mm f/1.4)

 Camera height:
 1.5m AGL

 Date and time:
 05/11/2020 15:23







OS reference:
Eye Level:
Direction of view:
Distance to Development:

332922 840010 Horiz 168m AOD Princ 220° 7.28km

Horizontal field of view: Principal distance: (90° cylindrical projection) Camera: 812.5mm Lens:

 Camera:
 Nikon D750

 Lens:
 50mm (Nikon AF 50mm f/1.4)

 Camera height:
 1.5m AGL

 Date and time:
 05/11/2020 15:23



Wind Farm Status Turbine Colour Key



Figure: 5.11b
Viewpoint 3: Corsemaul Drive, Dufftown

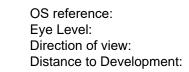


Figure: 5.11c
Viewpoint 3: Corsemaul Drive, Dufftown

RAMBOLL







332922 840010 168m AOD 310°


7.28km

Horizontal field of view: Principal distance:

(90° cylindrical projection) Camera: 812.5mm Lens:

Nikon D750 50mm (Nikon AF 50mm f/1.4) 1.5m AGL 05/11/2020 15:23 Camera height: Date and time:







332922 840010 168m AOD 40° ent: 7.28km Horizontal field of view: Principal distance: (90° cylindrical projection)
812.5mm

Camera:
Lens:
Camera height:
Date and time:

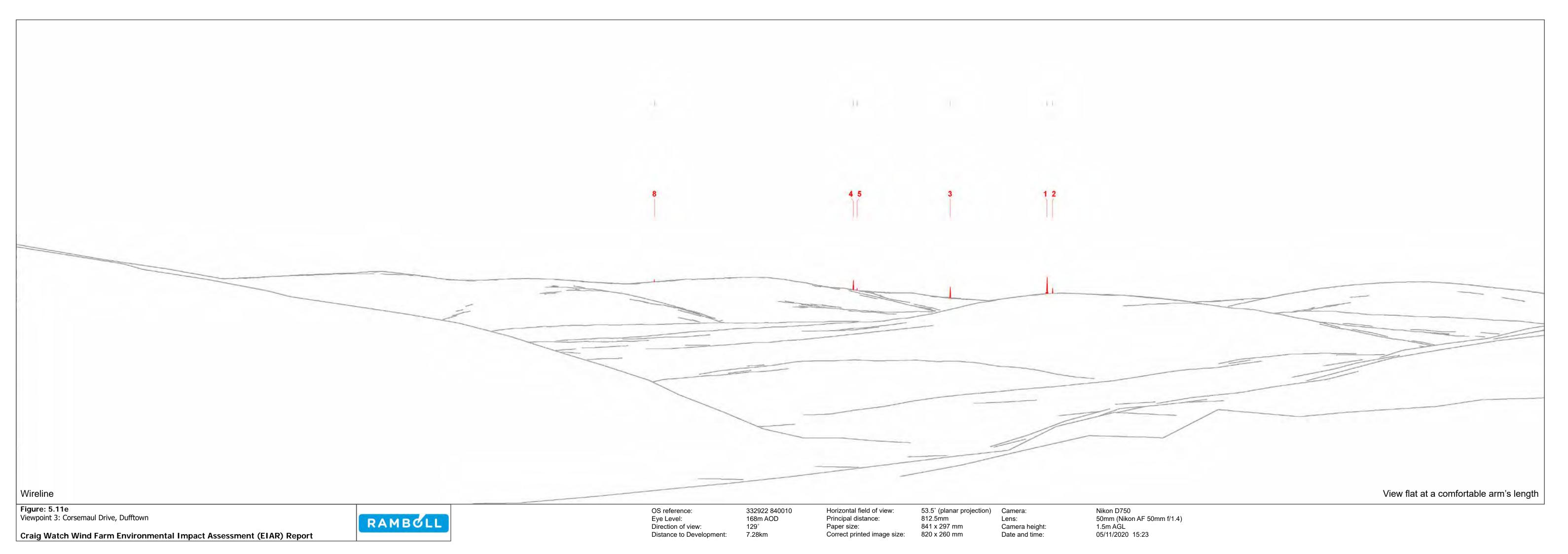
Nikon D750 50mm (Nikon AF 50mm f/1.4) 1.5m AGL 05/11/2020 15:23



Wind Farm Status Turbine Colour Key



Figure: 5.11d
Viewpoint 3: Corsemaul Drive, Dufftown





332922 840010 168m AOD 129° 7.28km

Horizontal field of view: 53.5° (planar projection)
Principal distance: 812.5mm
Paper size: 841 x 297 mm
Correct printed image size: 820 x 260 mm

Nikon D750 50mm (Nikon AF 50mm f/1.4) 1.5m AGL 05/11/2020 15:23

RAMBOLL

Figure: 5.11f
Viewpoint 3: Corsemaul Drive, Dufftown



Garbet Clashindarroch Extension

Wireline Drawing - Proposed Craig Watch Turbines Shown In Red

Figure: 5.12a

Viewpoint 4: A941 North of Dufftown







331705 842728 180m AOD OS reference: Eye Level: Direction of view: Distance to Development: 10.14m


Horizontal field of view: Principal distance:

812.5mm

(90° cylindrical projection) Camera: Camera height: Date and time:

Nikon D750 50mm (Nikon AF 50mm f/1.4) 1.5m AGL 05/11/2020 15:39







OS reference: Eye Level: Direction of view: Distance to Development: 331705 842728 180m AOD 227° 10.14km Horizontal field of view: Principal distance:

(90° cylindrical projection) Camera: 812.5mm Lens:

Date and time:

Nikon D750 50mm (Nikon AF 50mm f/1.4) 1.5m AGL 05/11/2020 15:39







Figure: 5.12b Viewpoint 4: A941 North of Dufftown



Figure: 5.12c
Viewpoint 4: A941 North of Dufftown



331705 842728 180m AOD 317°

10.14km

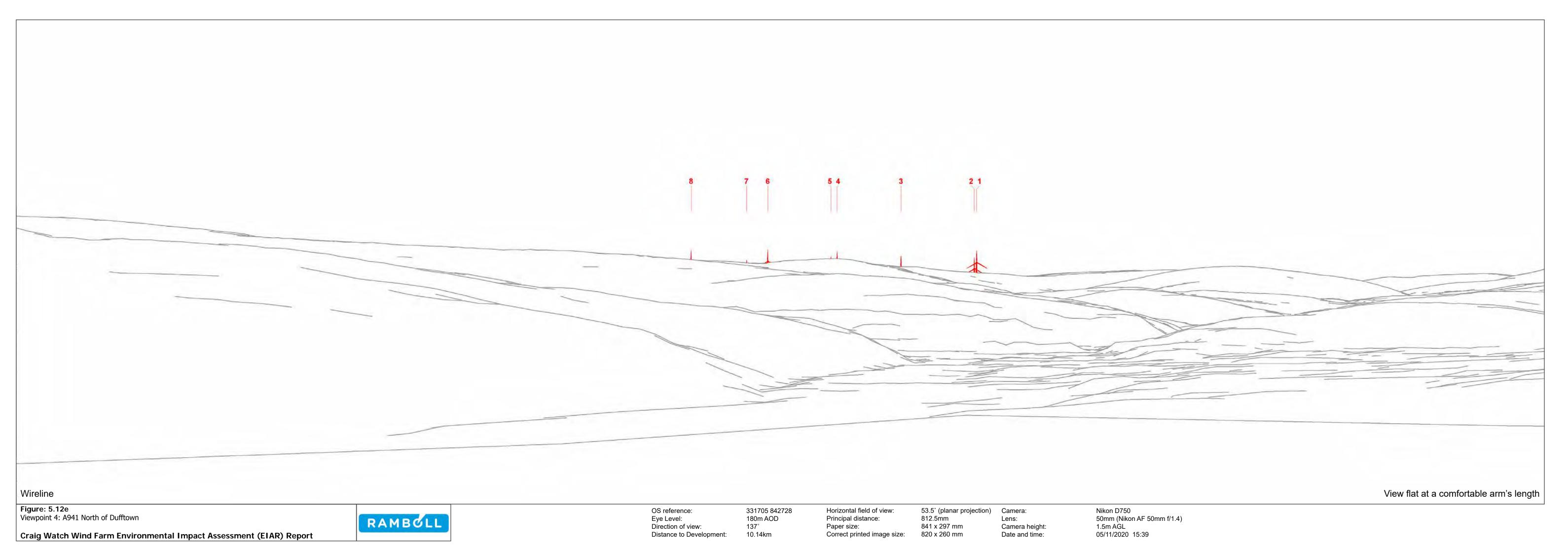
Horizontal field of view: Principal distance:

(90° cylindrical projection) Camera: 812.5mm Lens:

Nikon D750 50mm (Nikon AF 50mm f/1.4) 1.5m AGL Camera height: 05/11/2020 15:39 Date and time:









331705 842728 180m AOD 137° 10.14km

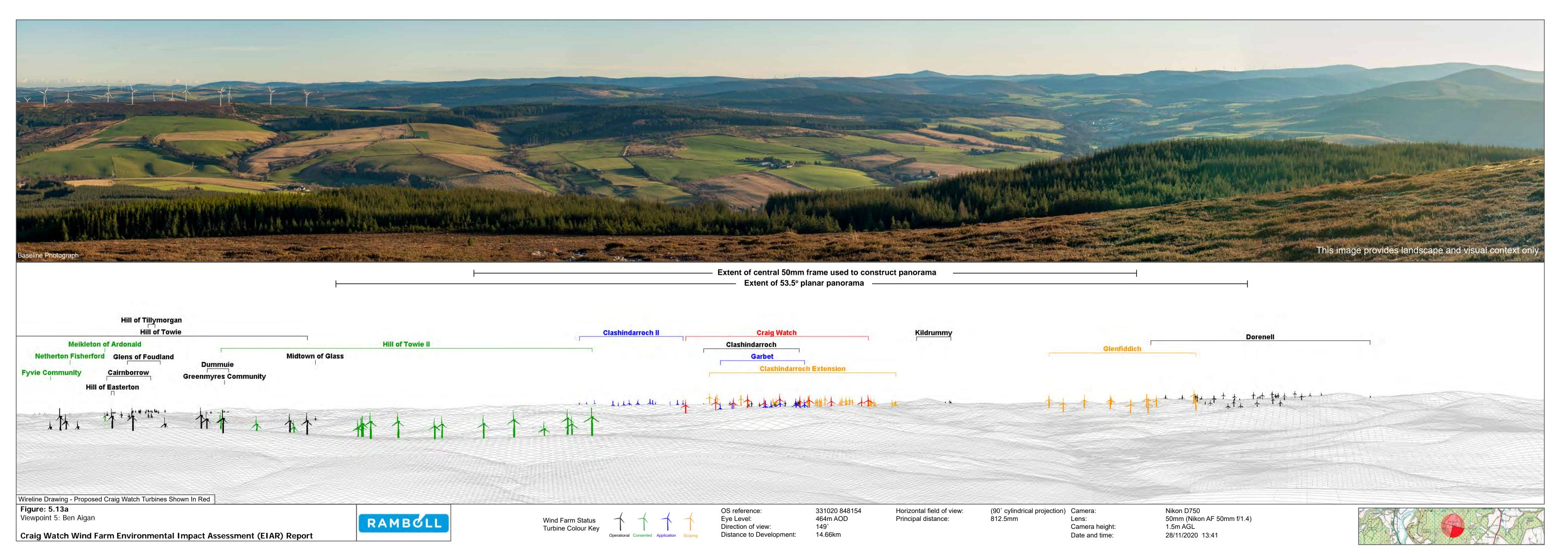
Horizontal field of view: 53.5° (planar projection) Camera:
Principal distance: 812.5mm Lens:
Paper size: 841 x 297 mm Camera he
Correct printed image size: 820 x 260 mm Date and t


Camera height: Date and time:

Nikon D750 50mm (Nikon AF 50mm f/1.4) 1.5m AGL 05/11/2020 15:39

RAMBOLL

Figure: 5.12f Viewpoint 4: A941 North of Dufftown







331020 848154 464m AOD 239° 14.66km Horizontal field of view: Principal distance: (90° cylindrical projection) Camera: 812.5mm Lens: Camera height:

Camera: Nikon D750
Lens: 50mm (Nikon AF 50mm f/1.4)
Camera height: 1.5m AGL
Date and time: 28/11/2020 13:41



arm Status Colour Kev



Figure: 5.13b Viewpoint 5: Ben Aigan



Figure: 5.13c
Viewpoint 5: Ben Aigan







331020 848154 464m AOD 329°

14.66km

Date and time:

