

Deuchries **Deuchries Extension**

Strath of Brydock

Strath of Brydock Extension

Little_Byth

Pitglassie Wind Cluster

North Red Bog

Hill of Balquhindachy

St Johns Wells Extension Upper Wheedlemont Farm

West Knock Farm

Courtstone Methlick

Hill of Easterton

Mountwest Wind Cluster

Hill of Fiddes

Wireline Drawing

OS reference: Eye Level: Direction of view: Distance to Development:

341223 823399 721m AOD 78° 11.14km

Principal distance:

Horizontal field of view:

(90° cylindrical projection) Camera:

Nikon D750 50mm (Nikon AF 50mm f/1.4) 1.5m AGL 05/11/2020 13:34 Date and time:





Figure: 5.17b
Viewpoint 9: The Buck





Figure: 5.17c Viewpoint 9: The Buck

Craig Watch Wind Farm Environmental Impact Assessment (EIAR) Report







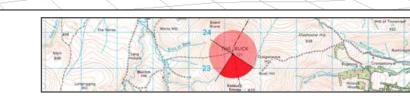
OS reference: Eye Level: Direction of view: Distance to Development: 341223 823399 721m AOD 168° Horizontal field of view: Principal distance: 11.14km

(90° cylindrical projection) Camera: 812.5mm Lens:


Camera height:

Date and time:

Nikon D750 50mm (Nikon AF 50mm f/1.4) 1.5m AGL 05/11/2020 13:34







Dorenell

to the size of the

Wireline Drawing

OS reference:
Eye Level:
Direction of view:
Distance to Development:

341223 823399 721m AOD 258° Horizontal field of view: Principal distance:

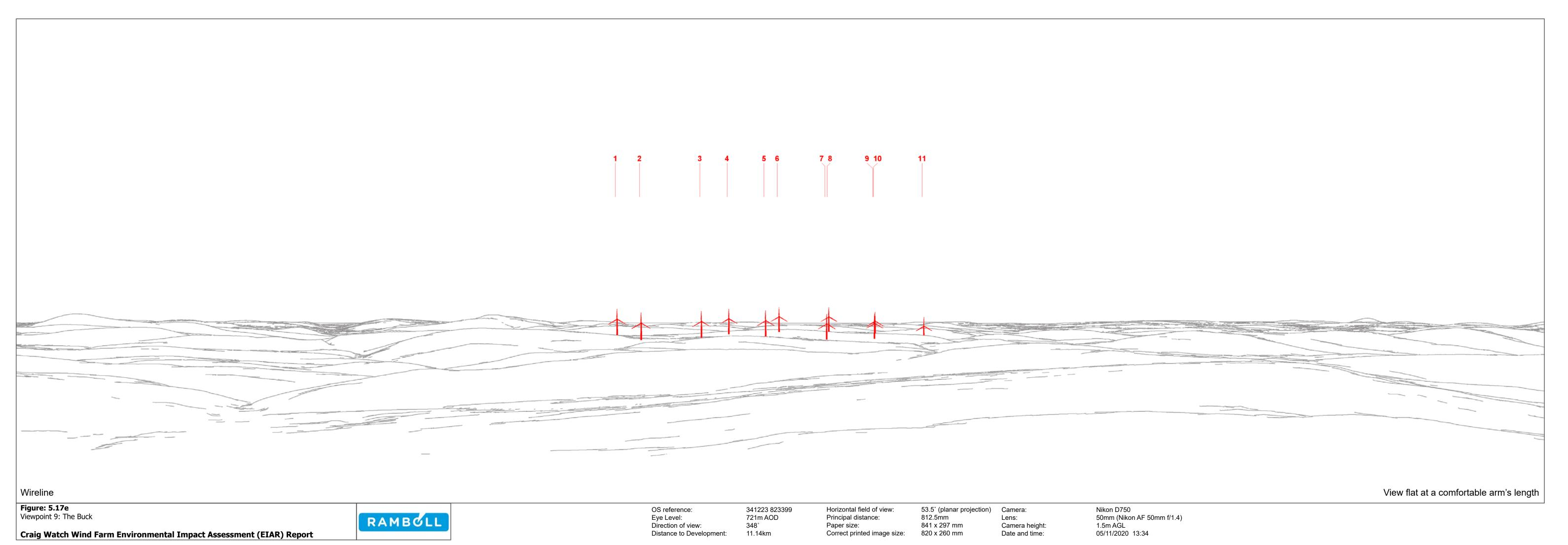
(90° cylindrical projection) Camera: 812.5mm Lens: Camera h


Nikon D750 50mm (Nikon AF 50mm f/1.4) 1.5m AGL 05/11/2020 13:34



Wind Farm Status Turbine Colour Key RAMBOLL

Figure: 5.17dViewpoint 9: The Buck





Eye Level: Direction of view: Distance to Development:

341223 823399 721m AOD 348° 11.14km

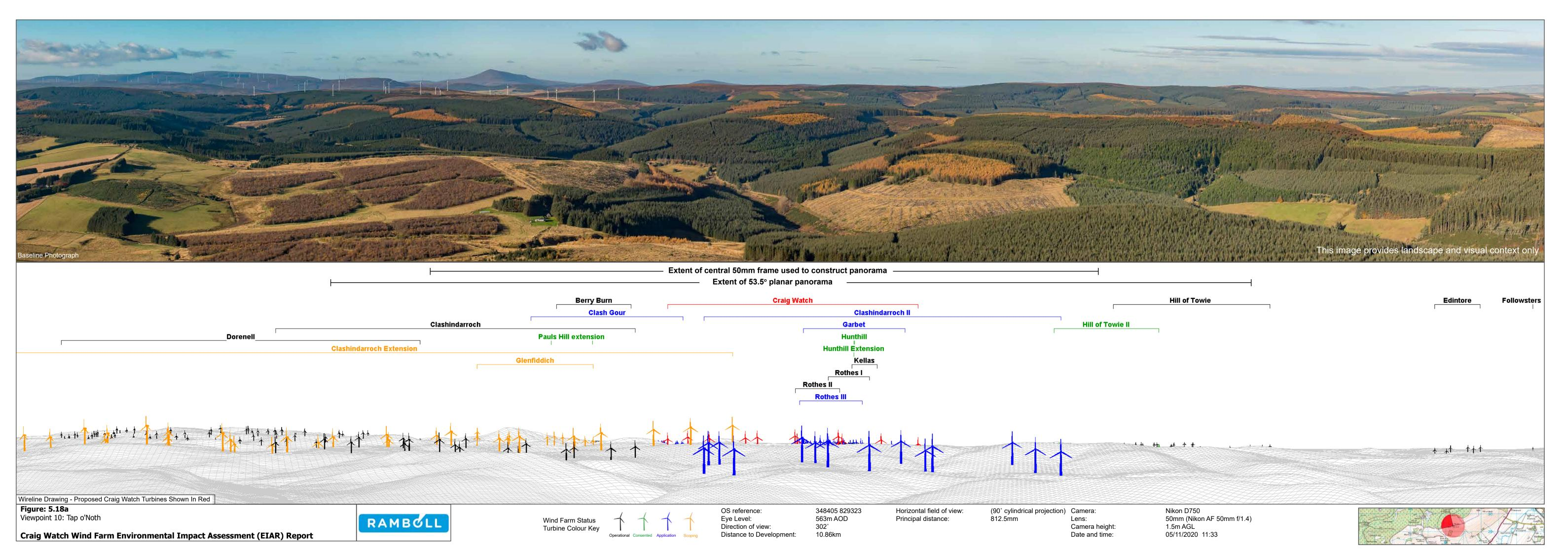
Principal distance: Paper size:

Correct printed image size:

53.5° (planar projection) 812.5mm 841 x 297 mm 820 x 260 mm

Camera height: Date and time:

Nikon D750 50mm (Nikon AF 50mm f/1.4) 1.5m AGL 05/11/2020 13:34s





Deuchries Extension

Bailiesward Farm Meikleton of Ardonald Garrelhill

Myreton Crossroads 1 Myreton Crossroads 2 Netherton of Windyhills

Strath of Brydock **Riverstone Kinnoir** Strath of Brydock Extension

Cloffrickford Farm

St Johns Wells Extension

West Knock Farm



Wireline Drawing

OS reference:
Eye Level:
Direction of view:
Distance to Development:

348405 829323 563m AOD 32° 10.86km

Horizontal field of view:

(90° cylindrical projection) Camera:

Nikon D750 50mm (Nikon AF 50mm f/1.4) 1.5m AGL 05/11/2020 11:33 Date and time:





Shielburn Farm

Figure: 5.18b
Viewpoint 10: Tap o'Noth



Mountwest Wind Cluster Hill of Fiddes

Meikle Carewe

Cairnmore Farm

1 1 1

Hill of Easterton Upper Ardgrain

RAMBOLL

Wind Farm Status Turbine Colour Key




OS reference: Eye Level: Direction of view: Distance to Development: 348405 829323 563m AOD 122° Horizontal field of view: Principal distance: 10.86km

(90° cylindrical projection) Camera:
812.5mm Lens:
Camera height:
Date and time:

Nikon D750 50mm (Nikon AF 50mm f/1.4) 1.5m AGL 05/11/2020 11:33

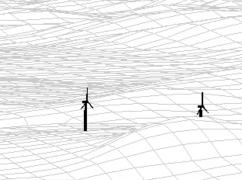


Wireline Drawing



Upper Wheedlemont Farm

Kildrummy



Wireline Drawing

Comparing On Contract On Contr

OS reference:
Eye Level:
Direction of view:
Distance to Development:

348405 829323 563m AOD 212° 10.86km

Horizontal field of view: Principal distance: (90° cylindrical projection) Camera: 812.5mm Lens:

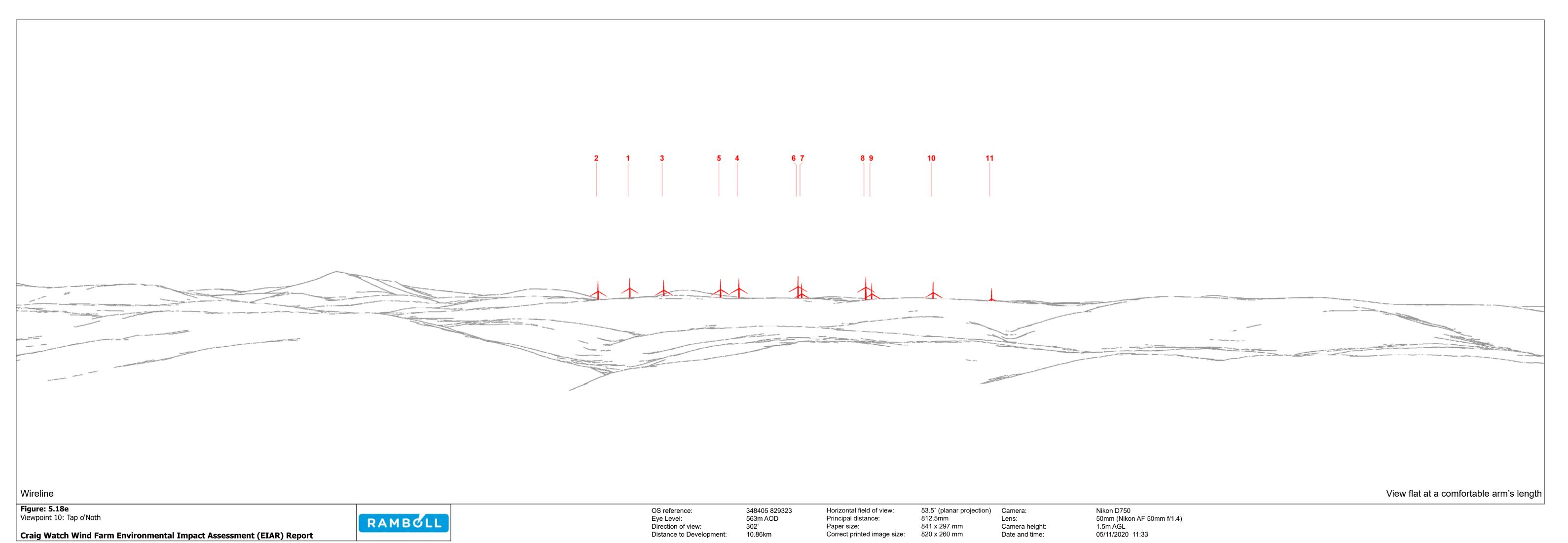
jection) Camera: Lens: Camera height: Date and time: Nikon D750 50mm (Nikon AF 50mm f/1.4) 1.5m AGL 05/11/2020 11:33



Farm Status



Figure: 5.18dViewpoint 10: Tap o'Noth





Eye Level: Direction of view: Distance to Development:

348405 829323 563m AOD 302° 10.86km

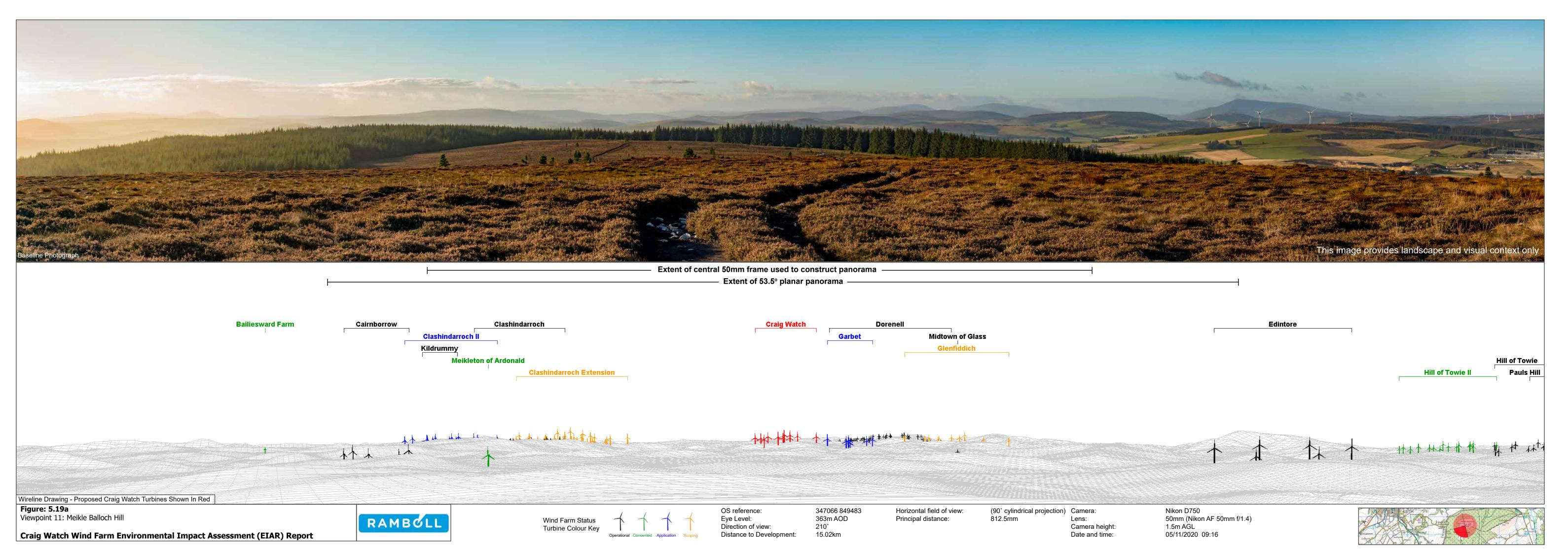
Horizontal field of view:
Principal distance:
Paper size: Correct printed image size:

53.5° (planar projection) 812.5mm 841 x 297 mm 820 x 260 mm

Nikon D750 50mm (Nikon AF 50mm f/1.4) 1.5m AGL 05/11/2020 11:33

RAMBOLL

Figure: 5.18fViewpoint 10: Tap o'Noth







Date and time:




Figure: 5.19cViewpoint 11: Meikle Balloch Hill

Craig Watch Wind Farm Environmental Impact Assessment (EIAR) Report

RAMBOLL





OS reference:
Eye Level:
Direction of view:
Distance to Development:

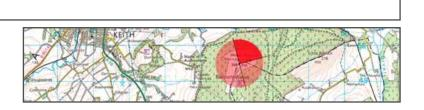
347066 849483 363m AOD


15.02km

Horizontal field of view: Principal distance: (90° cylindrical projection) Camera: 812.5mm Lens:

) Camera: Niko
Lens: 50m
Camera height: 1.5n
Date and time: 05/1

Nikon D750 50mm (Nikon AF 50mm f/1.4) 1.5m AGL 05/11/2020 09:16





OS reference: Eye Level: Direction of view: Distance to Development:

347066 849483 363m AOD 15.02km

Horizontal field of view: Principal distance:


(90° cylindrical projection) Camera:

Nikon D750 50mm (Nikon AF 50mm f/1.4) 1.5m AGL 05/11/2020 09:16 Date and time:





Figure: 5.19dViewpoint 11: Meikle Balloch Hill



View flat at a comfortable arm's length

Wireline

Figure: 5.19e Viewpoint 11: Meikle Balloch Hill



9 7 11 5 10 3 8 2 6 4



OS reference:
Eye Level:
Direction of view:
Distance to Development:

347066 849483 363m AOD 210° 15.02km

Horizontal field of view:
Principal distance:
Paper size: Correct printed image size:

53.5° (planar projection) 812.5mm 841 x 297 mm 820 x 260 mm

Camera: Lens: Camera height: Date and time:

Nikon D750 50mm (Nikon AF 50mm f/1.4) 1.5m AGL 05/11/2020 09:16

Denotes Location Of Borrow Pit Search Area



Figure: 5.19f Viewpoint 11: Meikle Balloch Hill



The state of the s

十一十十 九 九九十十十十

Wireline Drawing - Proposed Craig Watch Turbines Shown In Red

Figure: 5.20a

Viewpoint 12: B9016 at Aultmore

RAMBOLL





Distance to Development:

340324 853093 Horizontal field of view: 159m AOD Principal distance:

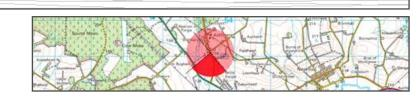
16.75km

(90° cylindrical projection) Camera:

Camera height:

Date and time:

Nikon D750 50mm (Nikon AF 50mm f/1.4) 1.5m AGL 07/11/2020 08:43



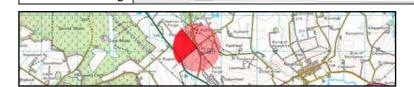


Rothes I

Rotnes

Rothes II

Wireline Drawing



OS reference:
Eye Level:
Direction of view:
Distance to Development:

340324 853093 159m AOD 275° Horizontal field of view: Principal distance:

(90° cylindrical projection) Camera: 812.5mm Lens:

ction) Camera:
Lens:
Camera height:

Nikon D750 50mm (Nikon AF 50mm f/1.4) 1.5m AGL 07/11/2020 08:43



Wind Farm Status Turbine Colour Kev



Figure: 5.20b Viewpoint 12: B9016 at Aultmore



Followsters



Wireline Drawing

Figure: 5.20c Viewpoint 12: B9016 at Aultmore

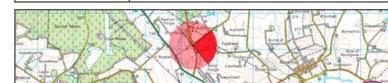






16.75km





OS reference: Eye Level: Direction of view: 340324 853093 159m AOD 95° 16.75km Distance to Development:

Horizontal field of view: Principal distance:

(90° cylindrical projection) Camera: 812.5mm Lens:

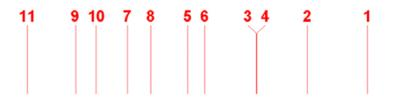
Nikon D750 50mm (Nikon AF 50mm f/1.4) 1.5m AGL Camera height: 07/11/2020 08:43 Date and time:











Wireline

Figure: 5.20e Viewpoint 12: B9016 at Aultmore



53.5° (planar projection) Camera: 812.5mm Lens: 841 x 297 mm Camera he Camera height: Date and time:

Nikon D750 50mm (Nikon AF 50mm f/1.4) 1.5m AGL 07/11/2020 08:43