

#### **Predicted Views**

#### **Zone of Theoretical Visibility**

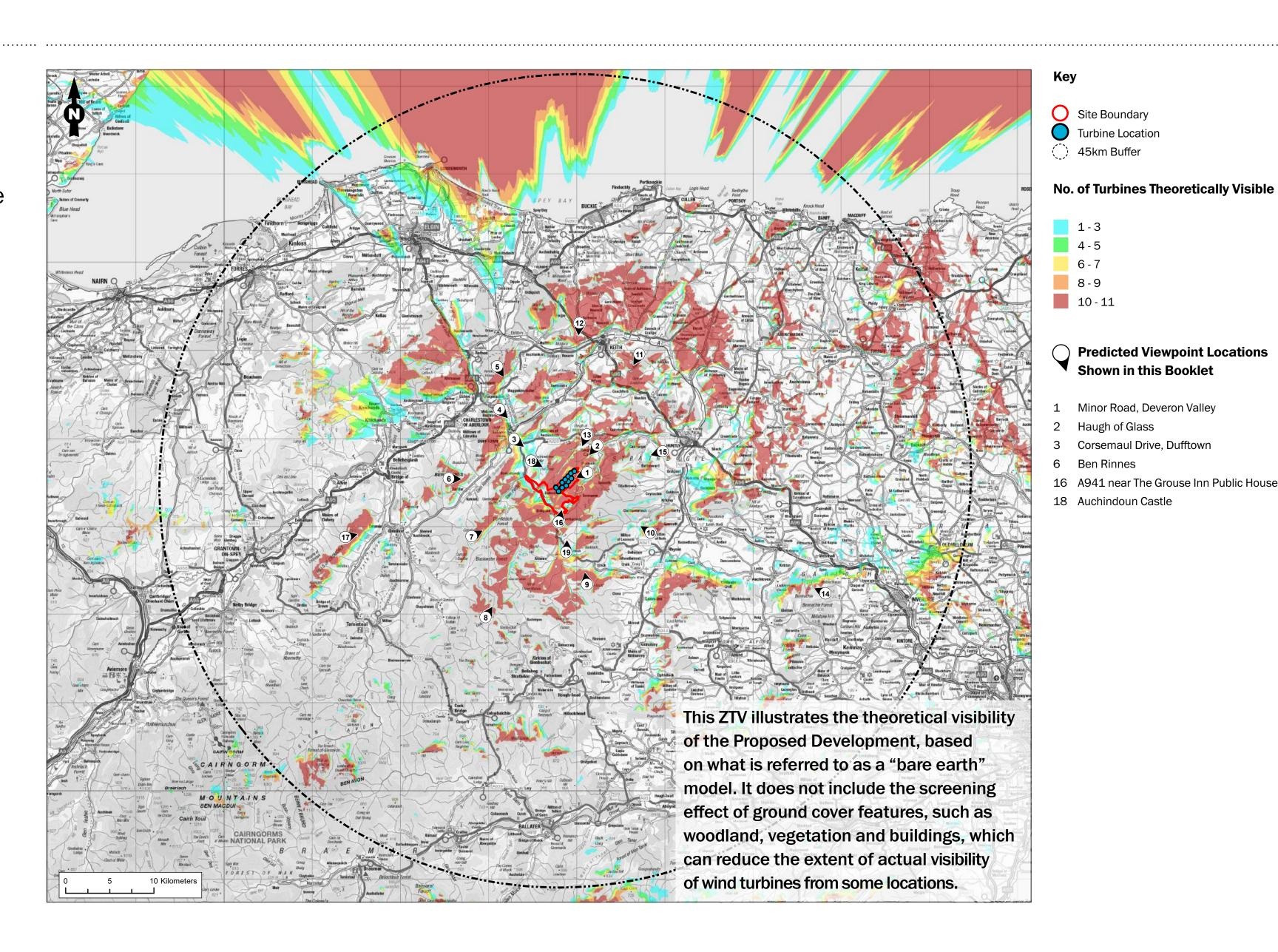


The viewpoint locations for Craig Watch Wind Farm have been agreed following consultation with Moray Council, Aberdeenshire Council and NatureScot.

The viewpoints ensure the most suitable locations are selected to illustrate the effects of the wind farm.


In this brochure we have 6 photomontages available from viewpoints that will be assessed in the planning application.

Illustrations for all locations will be submitted as part of our application and will be available to view.



## Viewpoint 1: Minor Road, Deveron Valley

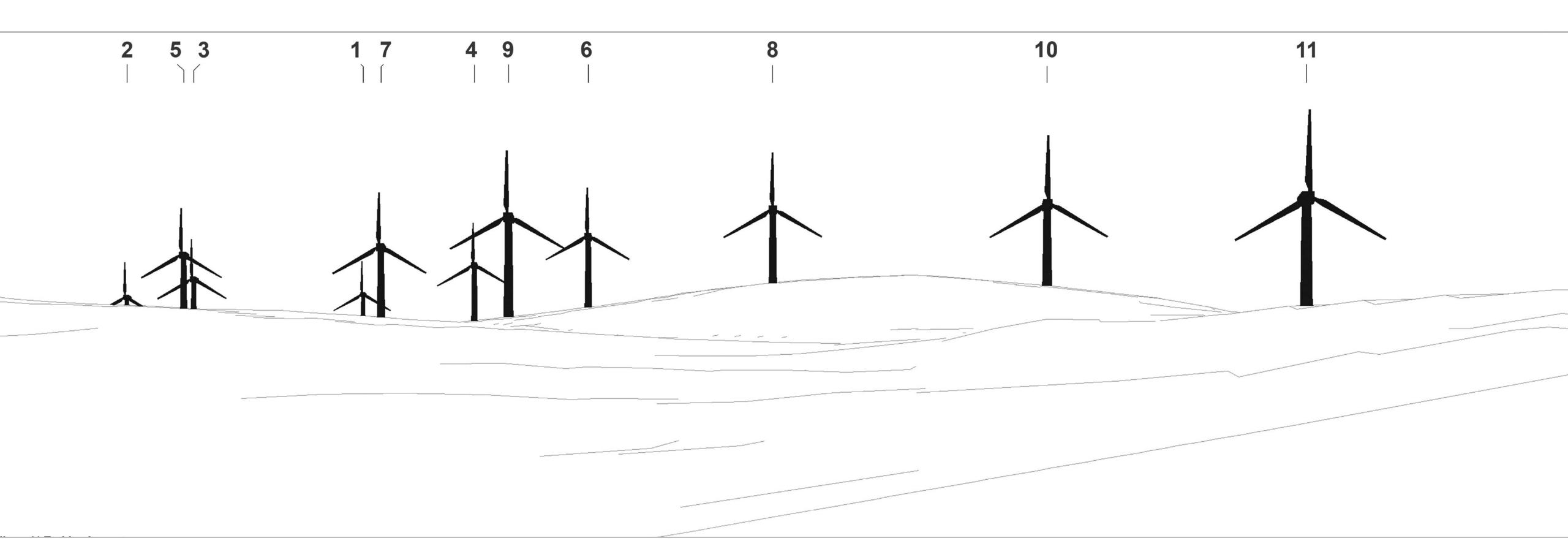




#### Viewpoint 1: Minor Road, Deveron Valley



**WIREFRAME** 



## Viewpoint 1: Minor Road, Deveron Valley




PREDICTED VIEW



# Viewpoint 2: Haugh of Glass





## Viewpoint 2: Haugh of Glass



**WIREFRAME** 





## Viewpoint 2: Haugh of Glass




PREDICTED VIEW



# Viewpoint 3: Corsemaul Drive, Dufftown

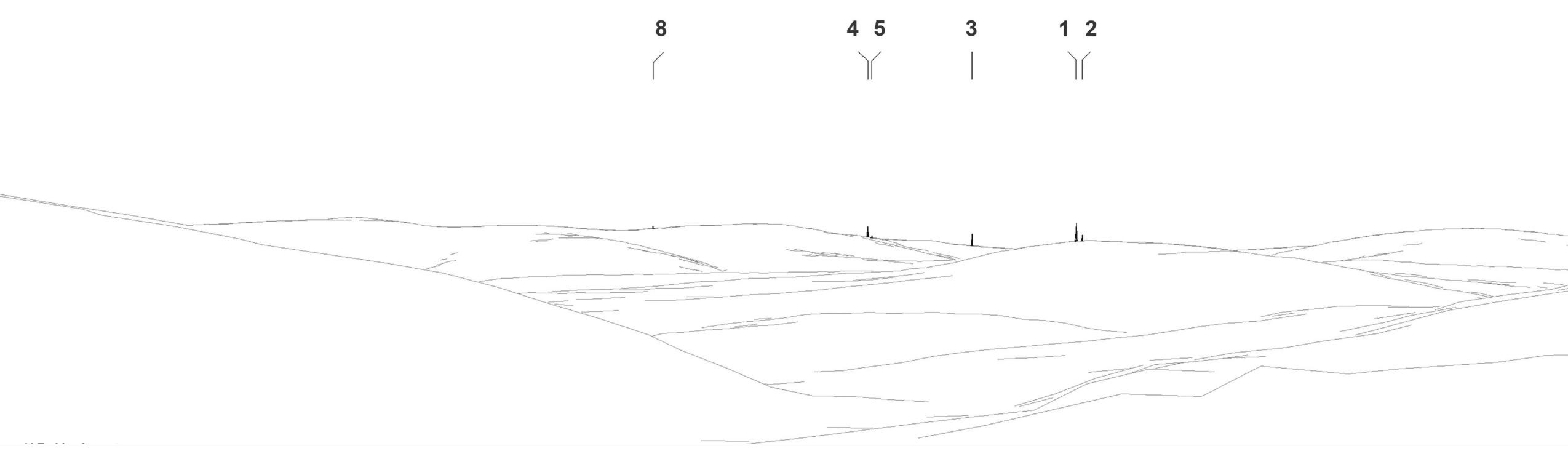




### Viewpoint 3: Corsemaul Drive, Dufftown




**WIREFRAME** 



## Viewpoint 3: Corsemaul Drive, Dufftown



PREDICTED VIEW



# Viewpoint 6: Ben Rinnes

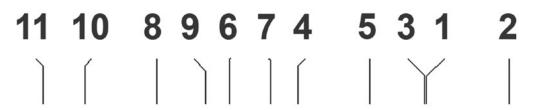


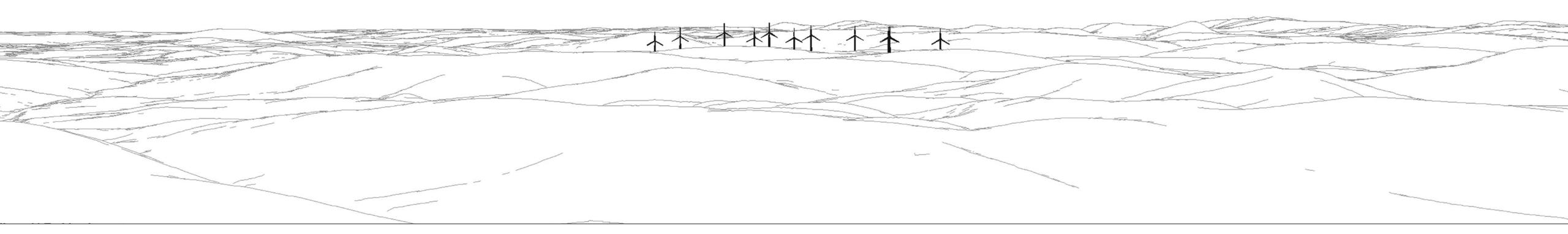


#### **Viewpoint 6: Ben Rinnes**



**WIREFRAME** 






## Viewpoint 6: Ben Rinnes




PREDICTED VIEW



# Viewpoint 16: A941 near The Grouse Inn Public House

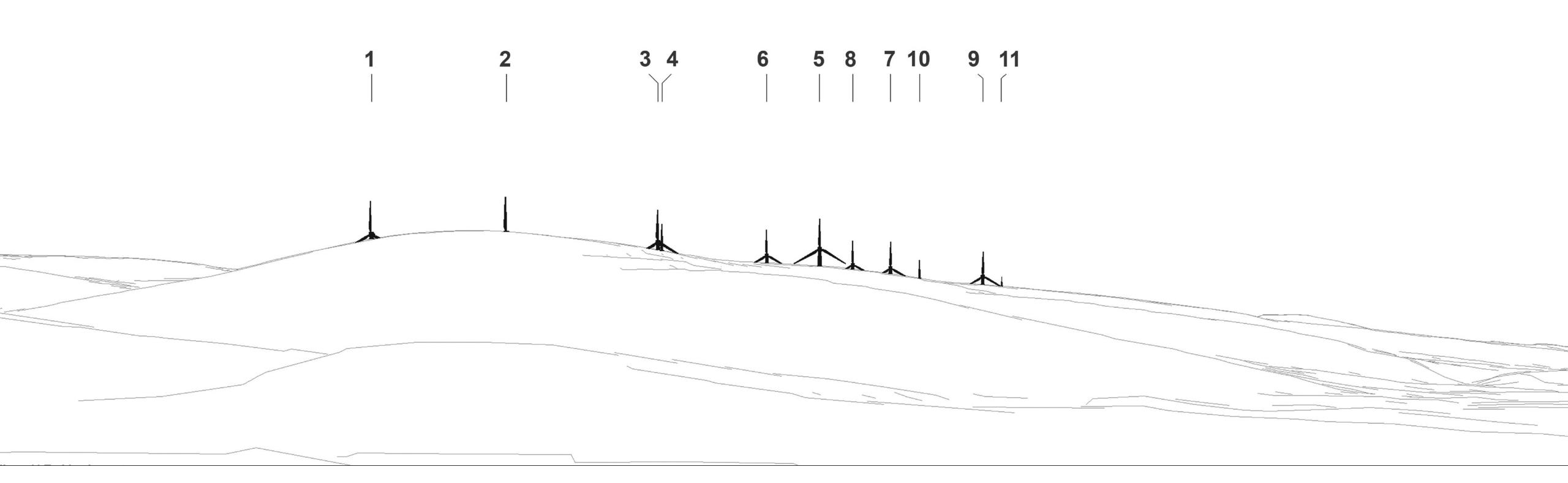




#### Viewpoint 16: A941 near The Grouse Inn Public House



**WIREFRAME** 



# Viewpoint 16: A941 near The Grouse Inn Public House




PREDICTED VIEW



# Viewpoint 18: Auchindoun Castle

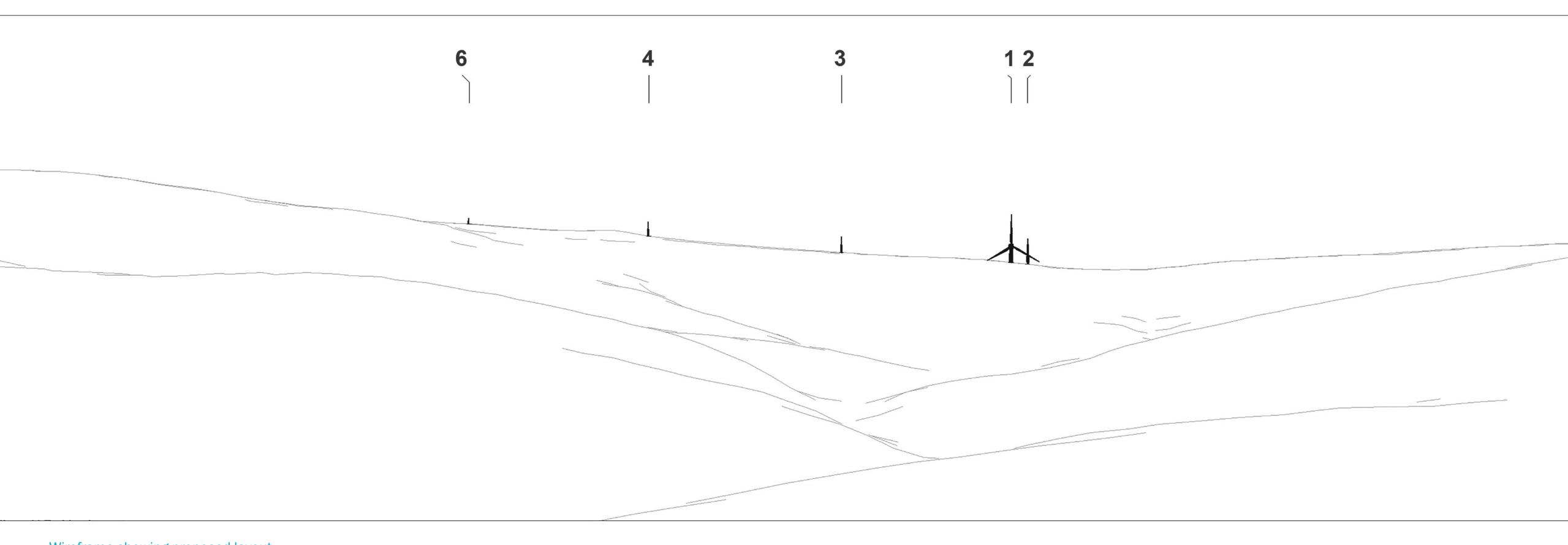




### Viewpoint 18: Auchindoun Castle




**WIREFRAME** 



## Viewpoint 18: Auchindoun Castle



PREDICTED VIEW



Photomontage showing proposed layout 11 turbines @ 200m to blade tip height. All turbines shown with a 155m rotor diameter.

#### **Return to the Virtual Exhibition**