



Proposed Turbine Locations

Panorama with Wireline (90° HFOV)

Photomontage with Wireline (53.5° HFOV)

Existing View


This viewpoint looks out from the A815 near the garage close to the head of Holy Loch. Hills and trees contain the view looking in most directions, with the only longer views looking along the Glen to the south-east, though even these views are curtailed by hedges and trees bounding the flat pasture seen in this direction. Inverclyde windfarm is visible in theory to the south-east, but mostly screened by nearby trees – even in winter.

Predicted Change

The proposed turbines would be seen atop the nearby hills to the south. All of the turbines would be seen with the bases of towers screened by the hill to a greater or lesser degree, and all three aviation lights would be visible at night.

Cumulative

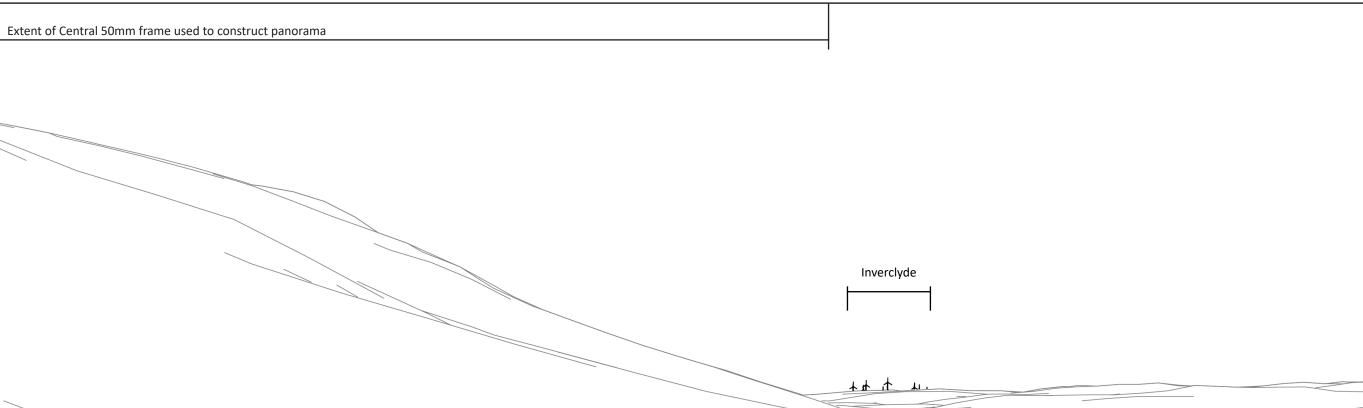
Some of the turbines at Inverchaolain wind farm may be visible from this viewpoint, depending on the final design of that project.



VP05 - A815, Orchard

Giant's Burn Wind Farm EIA Report





Wireline drawing

Nearest Proposed Turbine: 3.4km

Viewpoint Location: Viewpoint Elevation: View Direction:

E215215 N682952 5m AOD 104°

Field of View: 90° (cylindrical)
Principal Distance: 522mm

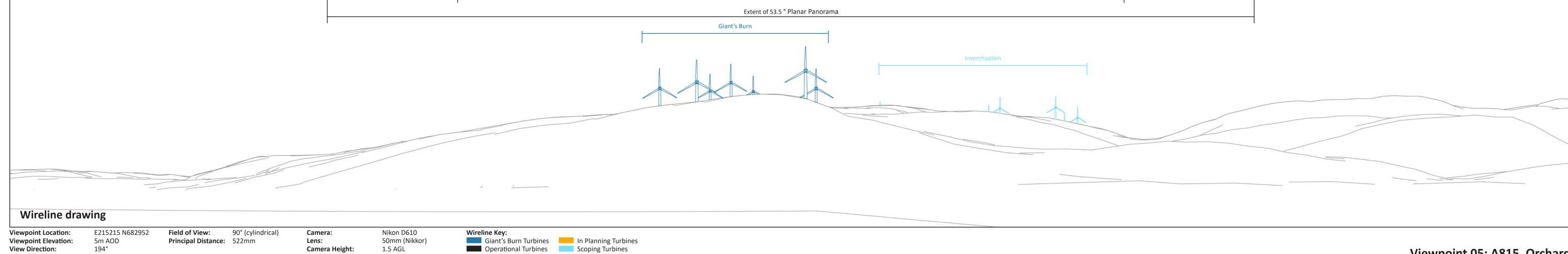
Camera: Camera Height: Date and Time:

Nikon D610 50mm (Nikkor) 1.5 AGL 12/03/2025 09:35

Giant's Burn Turbines
Operational Turbines
Consented Turbines

In Planning Turbines
Scoping Turbines





Viewpoint Location: Viewpoint Elevation: View Direction: Nearest Proposed Turbine: 3.4km

Camera Height: Date and Time:

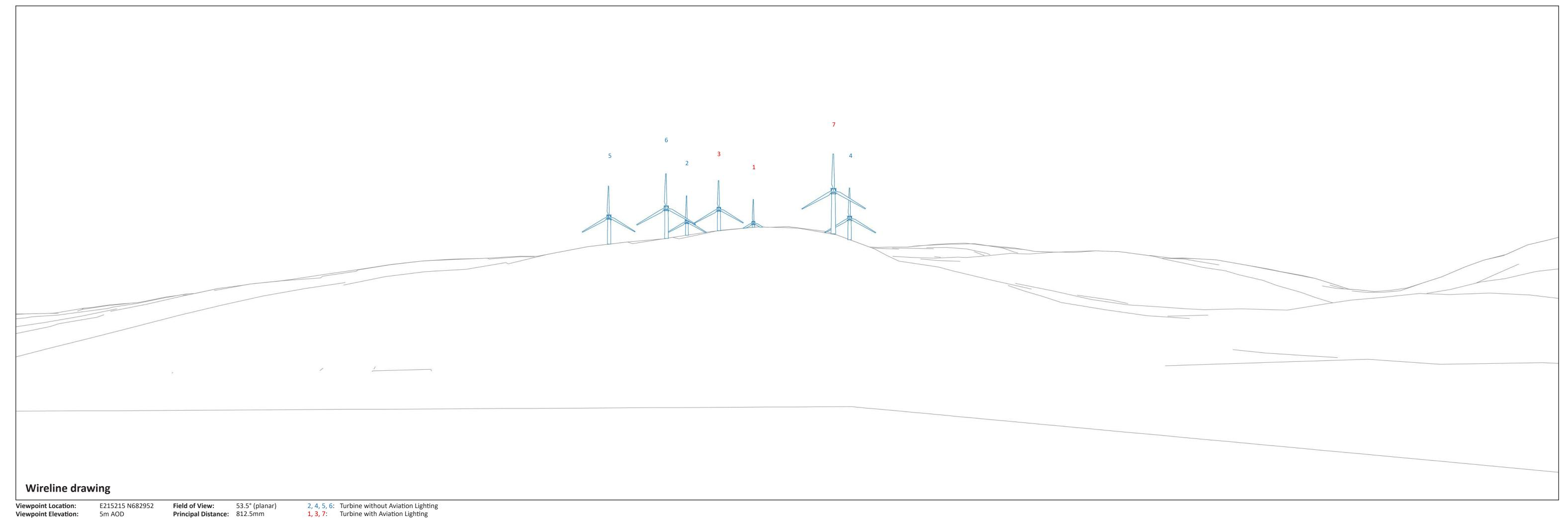
50mm (Nikkor) 1.5 AGL

12/03/2025 09:35

Wireline Key:

Giant's Burn Turbines
Operational Turbines
Consented Turbines

In Planning Turbines
Scoping Turbines



Viewpoint Location: Viewpoint Elevation: View Direction: E215215 N682952 5m AOD 194° Nearest Proposed Turbine: 3.4km

Field of View: 53.5° (planar)
Principal Distance: 812.5mm
Paper size: 841 x 297mm
Printed image size: 820 x 260mm



Viewpoint Location:E215215 N682952Viewpoint Elevation:5m AODView Direction:194°Nearest Proposed Turbine:3.4km

Field of View: 53.5° (planar)
Principal Distance: 812.5mm
Paper size: 841 x 297mm
Printed image size: 820 x 260mm

Nikon D610 50mm (Nikkor) 1.5 AGL 12/03/2025 09:35 Camera: Lens: Camera Height: Date and Time:

Viewpoint 05: A815, Orchard



Viewpoint Location:E215215 N682952Viewpoint Elevation:5m AODView Direction:194°Nearest Proposed Turbine:3.4km

Field of View: 53.5° (planar)
Principal Distance: 812.5mm
Paper size: 841 x 297mm
Printed image size: 820 x 260mm

Nikon D610 50mm (Nikkor) 1.5 AGL 11/03/2025 20:04 Camera Height: Date and Time:

Viewpoint 05: A815, Orchard