



Panorama with Wireline (90° HFOV)

Photomontage with Wireline (53.5° HFOV)

Existing View


This view looks out from the benches next to the war memorial at Inverkip. The nearby open space, road and car parking backed by trees looking inland and the eye is naturally drawn out across the water, with the main focus being the longer views out to the islands and west to the southern end of the Cowal Peninsula. The Site can be seen to the north-west above Dunoon and overlapping hills can be seen beyond Holy Loch to the north.

Predicted Change

The proposed turbines would be seen on the open skyline above the forestry and Dunoon. At night all three of the turbine lights would be visible, seen above the streetlights and lights in buildings seen along the coastline towards Dunoon.

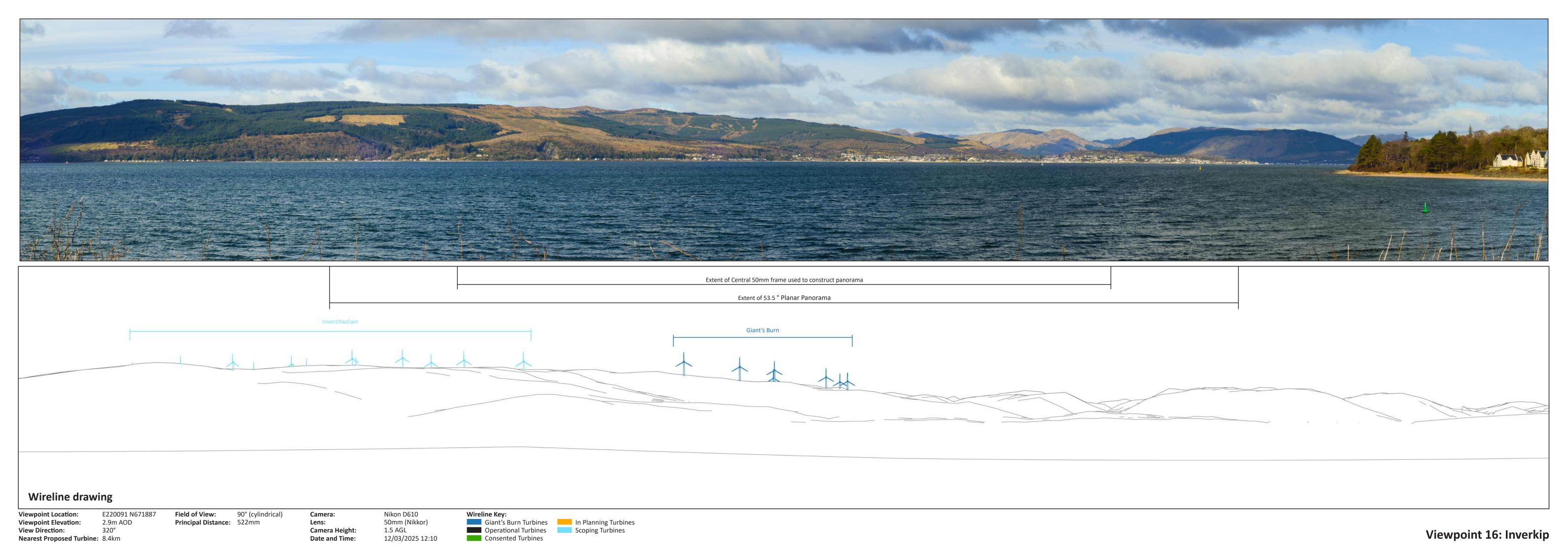
Cumulative


It is likely that all or most of the turbines at Inverchaolain wind farm (depending on its final design) may be visible from this viewpoint, seen to the left of the Proposed Development.



VP16 - Inverkip

Giant's Burn Wind Farm EIA Report








Viewpoint Location:E220091 N671887Viewpoint Elevation:2.9m AODView Direction:320°Nearest Proposed Turbine:8.4km

Field of View: 53.5° (planar)
Principal Distance: 812.5mm
Paper size: 841 x 297mm
Printed image size: 820 x 260mm

Camera Height: Date and Time:

Nikon D610 50mm (Nikkor) 1.5 AGL 12/03/2025 12:10



Viewpoint Location: Viewpoint Elevation: E220091 N671887 2.9m AOD **View Direction:** 320° **Nearest Proposed Turbine:** 8.4km

Field of View: Paper size: Printed image size: 820 x 260mm

Principal Distance: 812.5mm

53.5° (planar) 841 x 297mm Camera Height: Date and Time:

Nikon D610 50mm (Nikkor) 1.5 AGL 20/03/2025 20:30

Viewpoint 16: Inverkip