


rown copyright and database rights 2021. Ordnance Survey 0100031673. Contains OS data © Crown copyright and database right (2021)



 OS reference:
 240104 E 600868 N

 Eye level:
 143.6 mAOD

 Direction of view:
 239.5°

 Nearest turbine:
 2455 m

Horizontal field of view:90° (cylindrical projection)Principal distance:522 mm Paper size: Correct printed image size: 820 x 130 mm

522 mm 841 x 297 mm (half A1)

Camera:Canon EOS 5DLens:Canon EF 50mm f/1.4Camera height:8.1 m Date and time: 17/09/2020 09:42

Figure 6.21b Viewpoint 1: Minor Road near Tairlaw Knockcronal © Crown copyright, All rights reserved (2021). Licence number 0100031673

Wireline drawing

 OS reference:
 240104 E 600868 N

 Eye level:
 143.6 mAOD

 Direction of view:
 239.5°

 Nearest turbine:
 2455 m

Horizontal field of view:53.5° (planar projection)Principal distance:812.5 mmPaper size:841 x 297 mm (half A1) Principal distance:812.5 mmPaper size:841 x 297 mm (half A1)Correct printed image size:820 x 260 mm

Camera:Canon EOS 5DLens:Canon EF 50mm f/1.4Camera height:8.1 mDate and time:17/09/2020 09:42

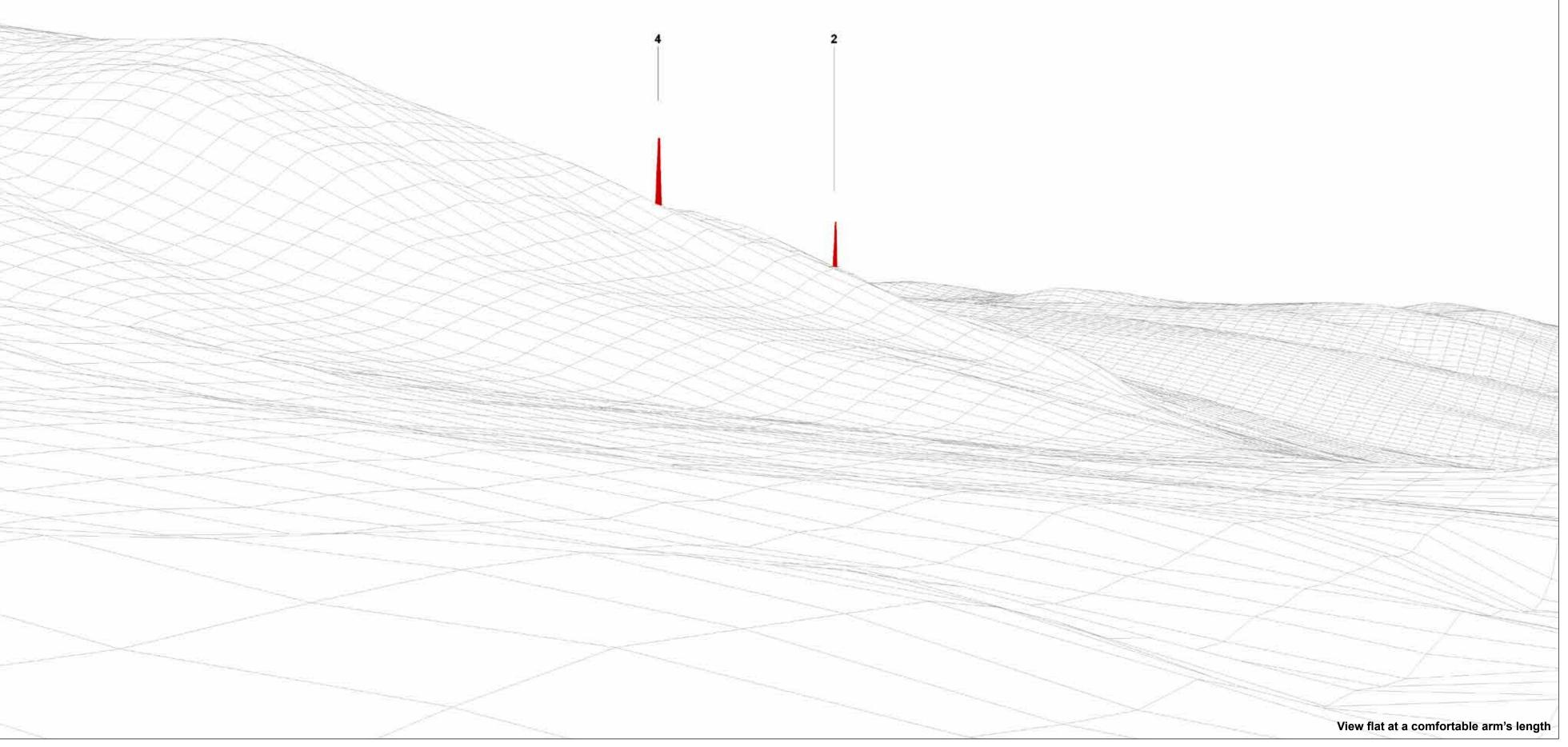


Figure 6.21c Viewpoint 1: Minor Road near Tairlaw Knockcronal © Crown copyright, All rights reserved (2021). Licence number 0100031673



 OS reference:
 240104 E 600868 N

 Eye level:
 143.6 mAOD

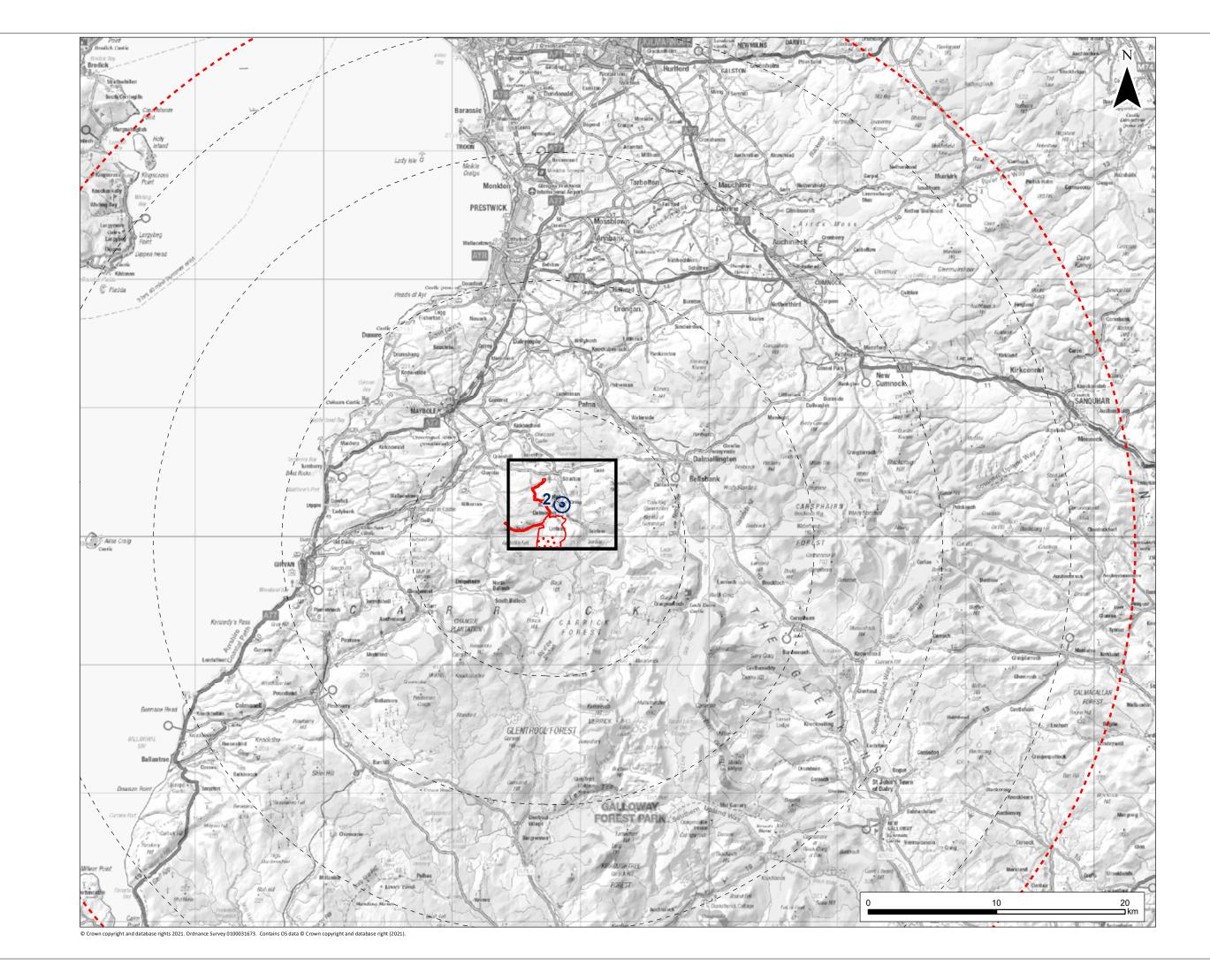
 Direction of view:
 239.5°

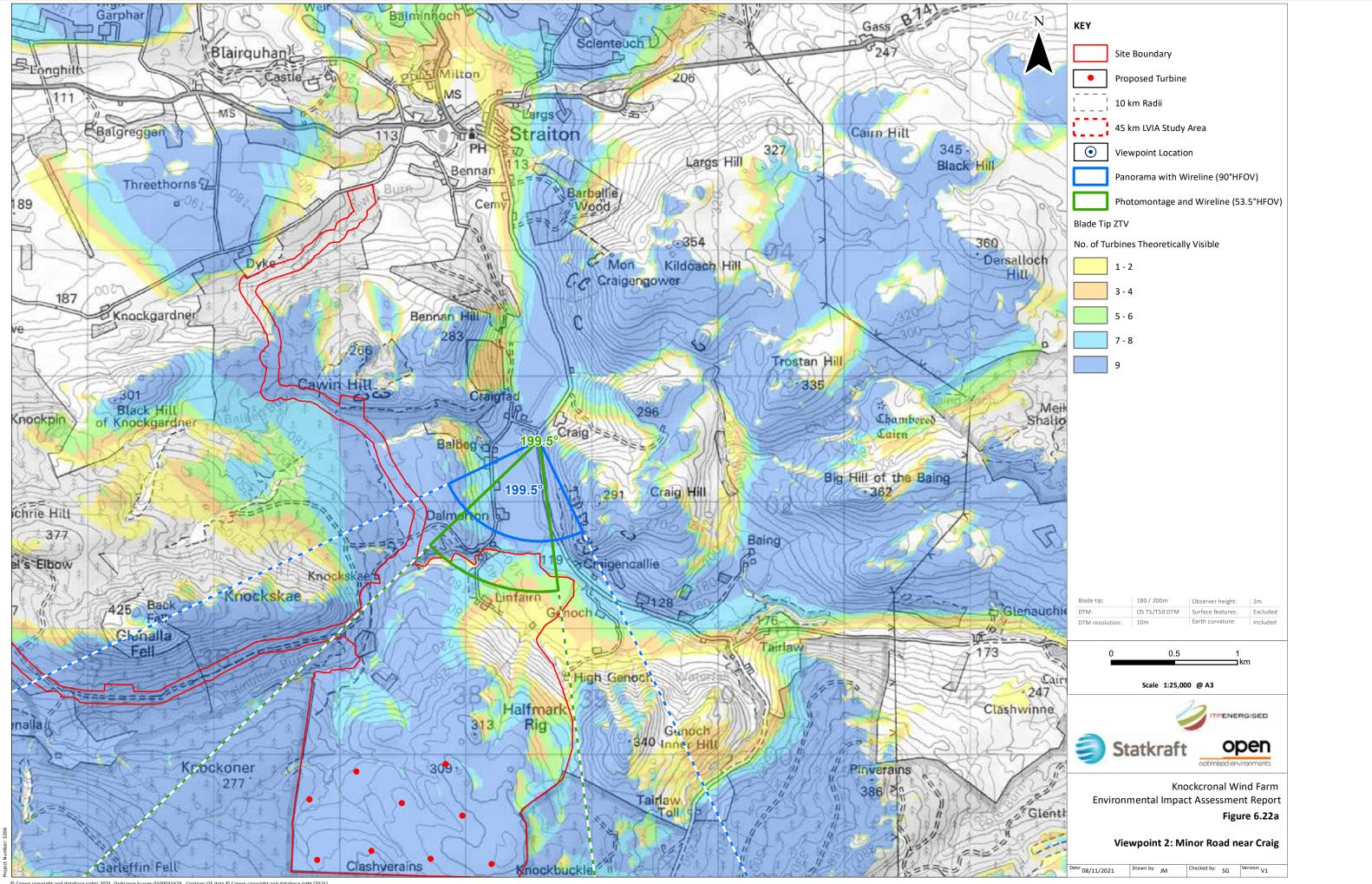
 Nearest turbine:
 2455 m

Horizontal field of view:53.5° (planar projection)Principal distance:812.5 mmPaper size:841 x 297 mm (half A1) Correct printed image size: 820 x 260 mm

Camera:Canon EOS 5DLens:Canon EF 50mm f/1.4Camera height:8.1 mDate and time:17/09/2020 09:42

Figure 6.21d Viewpoint 1: Minor Road near Tairlaw Knockcronal © Crown copyright, All rights reserved (2021). Licence number 0100031673





© Crown copyright and database rights 2021. Ordnance Survey 0100031673. Contains OS data © Crown copyright and database right (2021).



OS reference: 238581 E 602491 N 126.4 mAOD Eye level: Direction of view: 199.5° Nearest turbine: 2673 m

Horizontal field of view:90° (cylindrical projection)Principal distance:522 mm Paper size: Correct printed image size: 820 x 130 mm

522 mm 841 x 297 mm (half A1)

Camera:Canon EOS 5DLens:Canon EF 50mm f/1.5Camera height:1.5 mDate and time:17/09/2020 09:25

Figure 6.22b Viewpoint 2: Minor Road near Craig Knockcronal © Crown copyright, All rights reserved (2021). Licence number 0100031673

Wireline drawing

 OS reference:
 238581 E 602491 N

 Eye level:
 126.4 mAOD

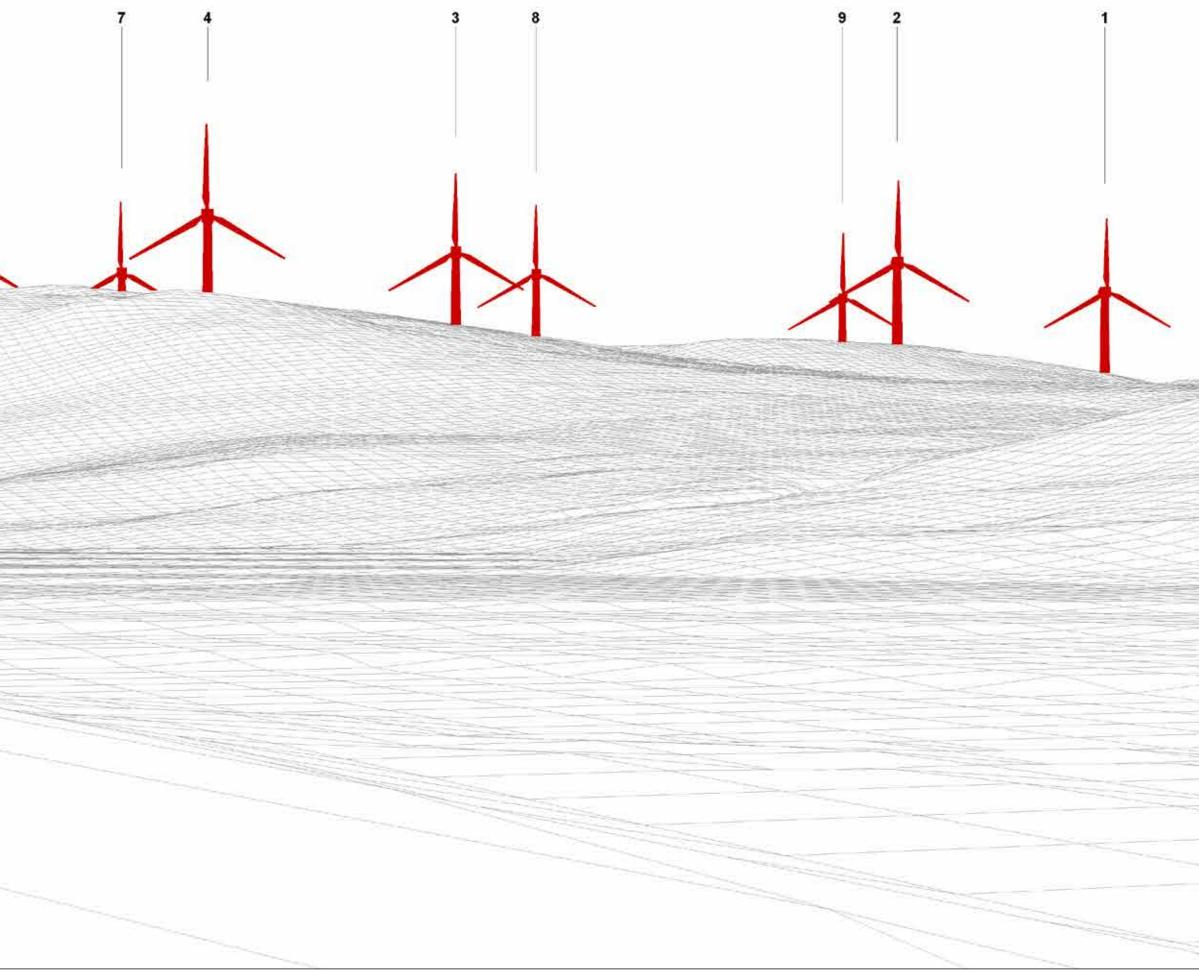
 Direction of view:
 199.5°

 Nearest turbine:
 2673 m

Horizontal field of view:53.5° (planar projection)Principal distance:812.5 mm Paper size: Correct printed image size: 820 x 260 mm

812.5 mm 841 x 297 mm (half A1)

Camera:Canon EOS 5DLens:Canon EF 50mm f/1.5Camera height:1.5 mDate and time:17/09/2020 09:25



View flat at a comfortable arm's length

Figure 6.22c Viewpoint 2: Minor Road near Craig Knockcronal

© Crown copyright, All rights reserved (2021). Licence number 0100031673



 OS reference:
 238581 E 602491 N

 Eye level:
 126.4 mAOD

 Direction of view:
 199.5°

 Nearest turbine:
 2673 m

Horizontal field of view:53.5° (planar projection)Principal distance:812.5 mmPaper size:841 x 297 mm (half A1) Principal distance:812.5 mmPaper size:841 x 297 mm (half A1)Correct printed image size:820 x 260 mm

Camera:Canon EOS 5DLens:Canon EF 50mm f/1.5Camera height:1.5 mDate and time:17/09/2020 09:25

Figure 6.22d Viewpoint 2: Minor Road near Craig Knockcronal © Crown copyright, All rights reserved (2021). Licence number 0100031673

Photomontage: 2000 candela lighting - Proposed Development (Worst Case Aviation Lighting Scheme)

OS reference: 238581 E 602487 N Eye level: Direction of view: 199.5° Nearest turbine: 2669 m

126.3 mAOD

Horizontal field of view: 53.5° (planar projection) Principal distance: Paper size: Correct printed image size: 820 x 260 mm

812.5 mm 841 x 297 mm (half A1)

Camera: Canon EOS 5D Lens: Canon EF 50mm f/1.5 Camera height: 1.5 m Date and time: 15/04/2021 19:35



View flat at a comfortable arm's length

Figure 6.22e Viewpoint 2: Minor Road near Craig (night time view) Knockcronal © Crown copyright, All rights reserved (2021). Licence number 0100031673

Photomontage: 2000 Candela lighting - Proposed Development (Proposed Reduced Aviation Lighting Scheme)

OS reference: Eye level: Direction of view: 199.5° Nearest turbine: 2669 m

238581 E 602487 N 126.3 mAOD

Horizontal field of view: 53.5° (planar projection) Principal distance: Paper size: Correct printed image size: 820 x 260 mm

812.5 mm 841 x 297 mm (half A1)

Canon EOS 5D Camera: Lens: Camera height: 1.5 m Date and time: 15/04/2021 19:35

Canon EF 50mm f/1.5



View flat at a comfortable arm's length

Figure 6.22f Viewpoint 2: Minor Road near Craig (night time view) Knockcronal © Crown copyright, All rights reserved (2021). Licence number 0100031673

Photomontage: 200 Candela lighting - Proposed Development (Worst Case Aviation Lighting Scheme)

OS reference: Eye level: Direction of view: 199.5° Nearest turbine: 2669 m

238581 E 602487 N 126.3 mAOD

Horizontal field of view: 53.5° (planar projection) Principal distance: Paper size: Correct printed image size: 820 x 260 mm

812.5 mm 841 x 297 mm (half A1)

Camera: Canon EOS 5D Lens: Canon EF 50mm f/1.5 Camera height: 1.5 m Date and time: 15/04/2021 19:35



View flat at a comfortable arm's length

Figure 6.22g Viewpoint 2: Minor Road near Craig (night time view) Knockcronal © Crown copyright, All rights reserved (2021). Licence number 0100031673

Photomontage: 200 Candela lighting - Proposed Development (Proposed Reduced Aviation Lighting Scheme)

OS reference: Eye level: Direction of view: 199.5° Nearest turbine: 2669 m

238581 E 602487 N 126.3 mAOD

Horizontal field of view: 53.5° (planar projection) Principal distance: Paper size: Correct printed image size: 820 x 260 mm

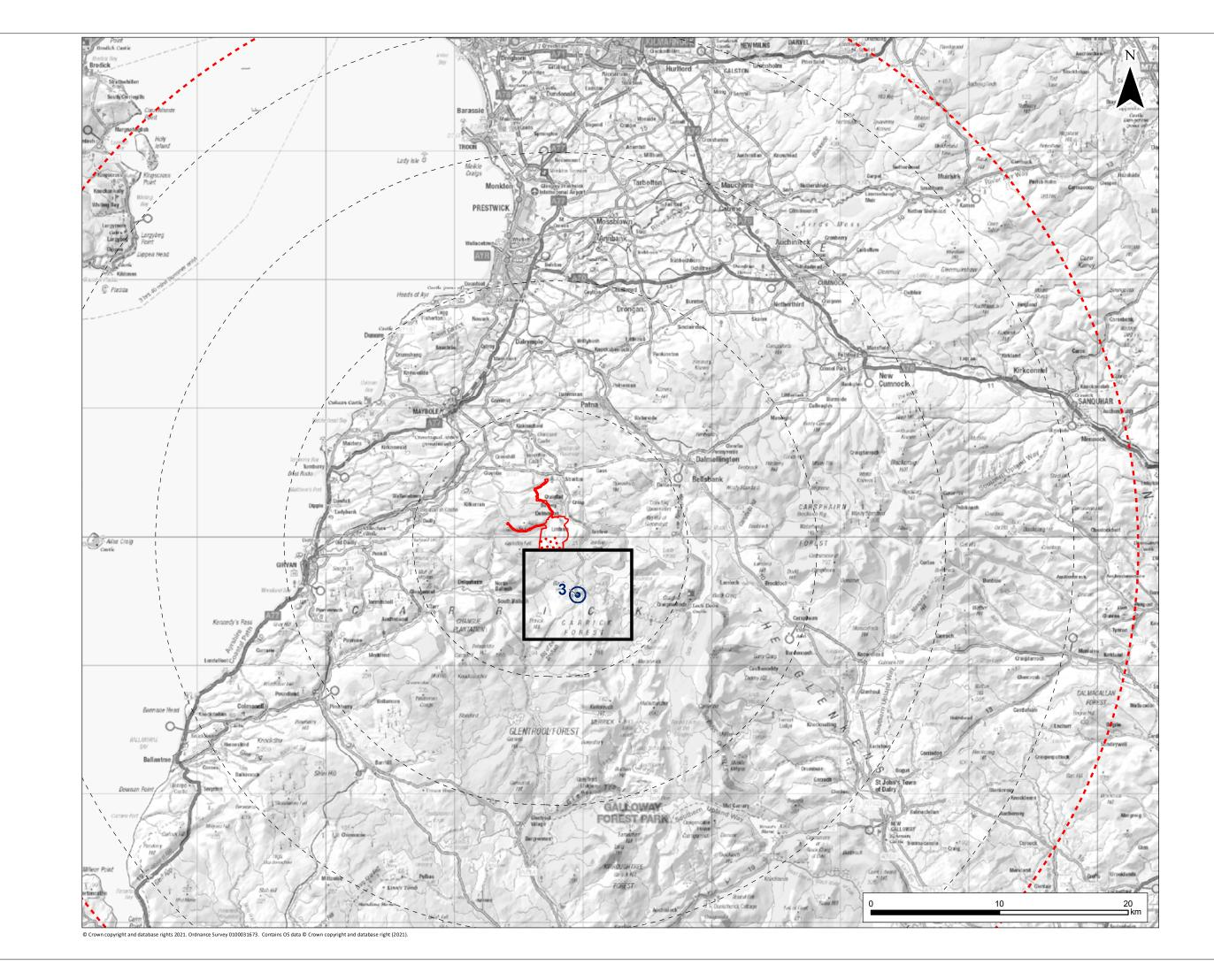
812.5 mm 841 x 297 mm (half A1)

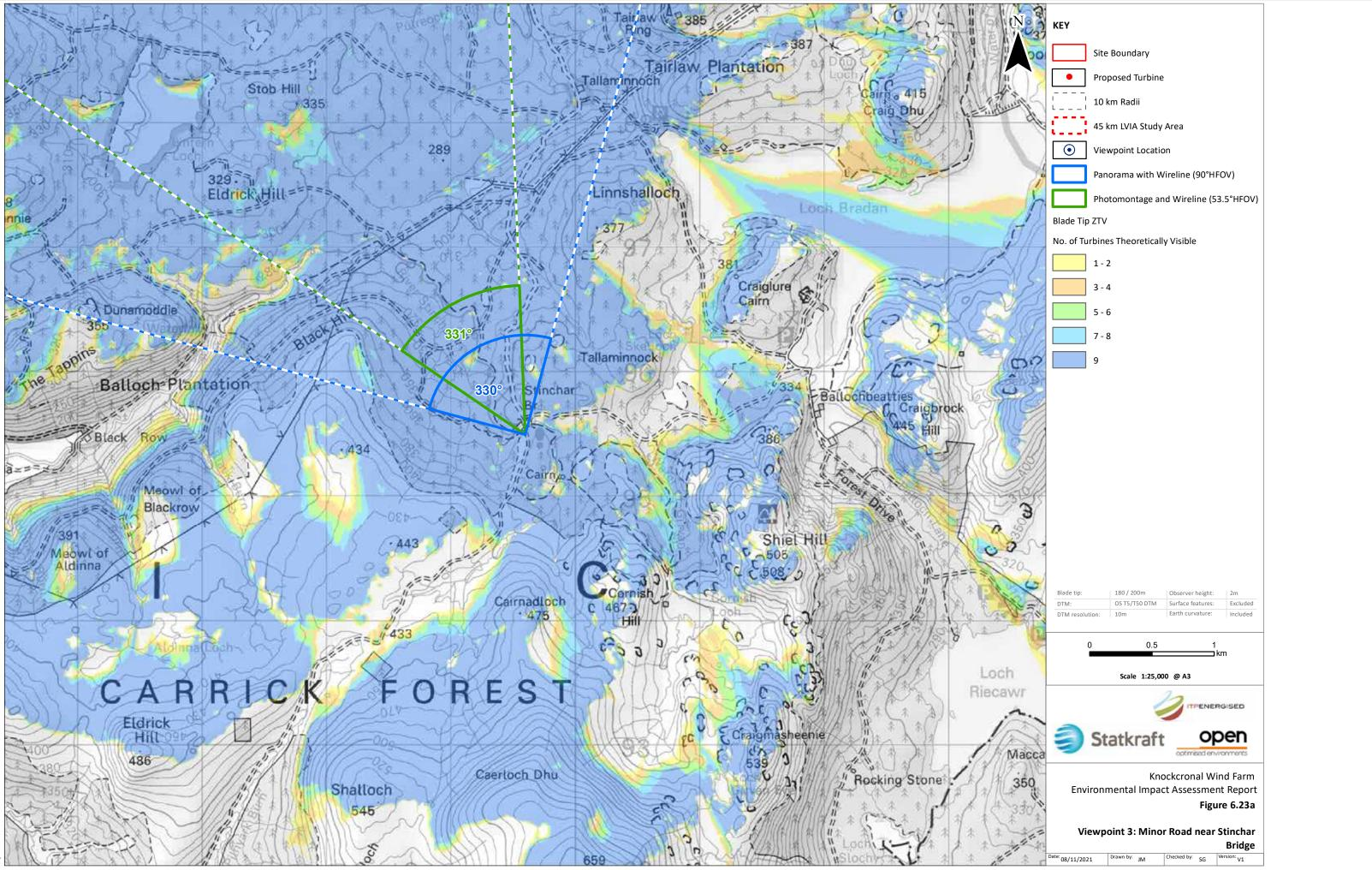
Canon EOS 5D Camera: Lens: Canon EF 50mm f/1.5 Camera height: 1.5 m Date and time: 15/04/2021 19:35



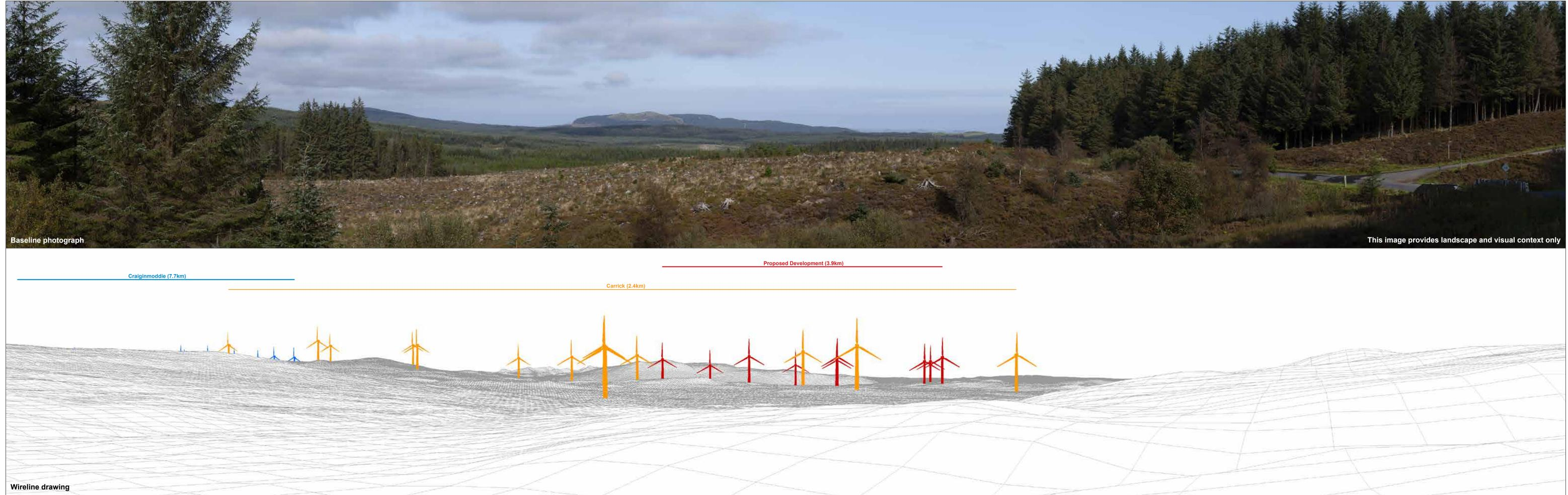
View flat at a comfortable arm's length

Figure 6.22h Viewpoint 2: Minor Road near Craig (night time view) Knockcronal © Crown copyright, All rights reserved (2021). Licence number 0100031673





© Crown copyright and database rights 2021. Ordnance Survey 0100031673. Contains OS data © Crown copyright and database right (2021).



OS reference: 239597 E 595494 N

Eye level: 361.2 mAOD Direction of view: 330° Nearest turbine: 3896 m

Horizontal field of view: 90° (cylindrical projection) Principal distance: Paper size: Correct printed image size: 820 x 130 mm

522 mm 841 x 297 mm (half A1)

Canon EOS 5D Camera: Canon EF 50mm f/1.5 Lens: Camera height: 1.5 m Date and time: 17/09/2020 10:30

Figure 6.23b Viewpoint 3: Minor Road near Stinchar Bridge

Wireline drawing

 OS reference:
 239597 E 595494 N

 Eye level:
 361.2 mAOD

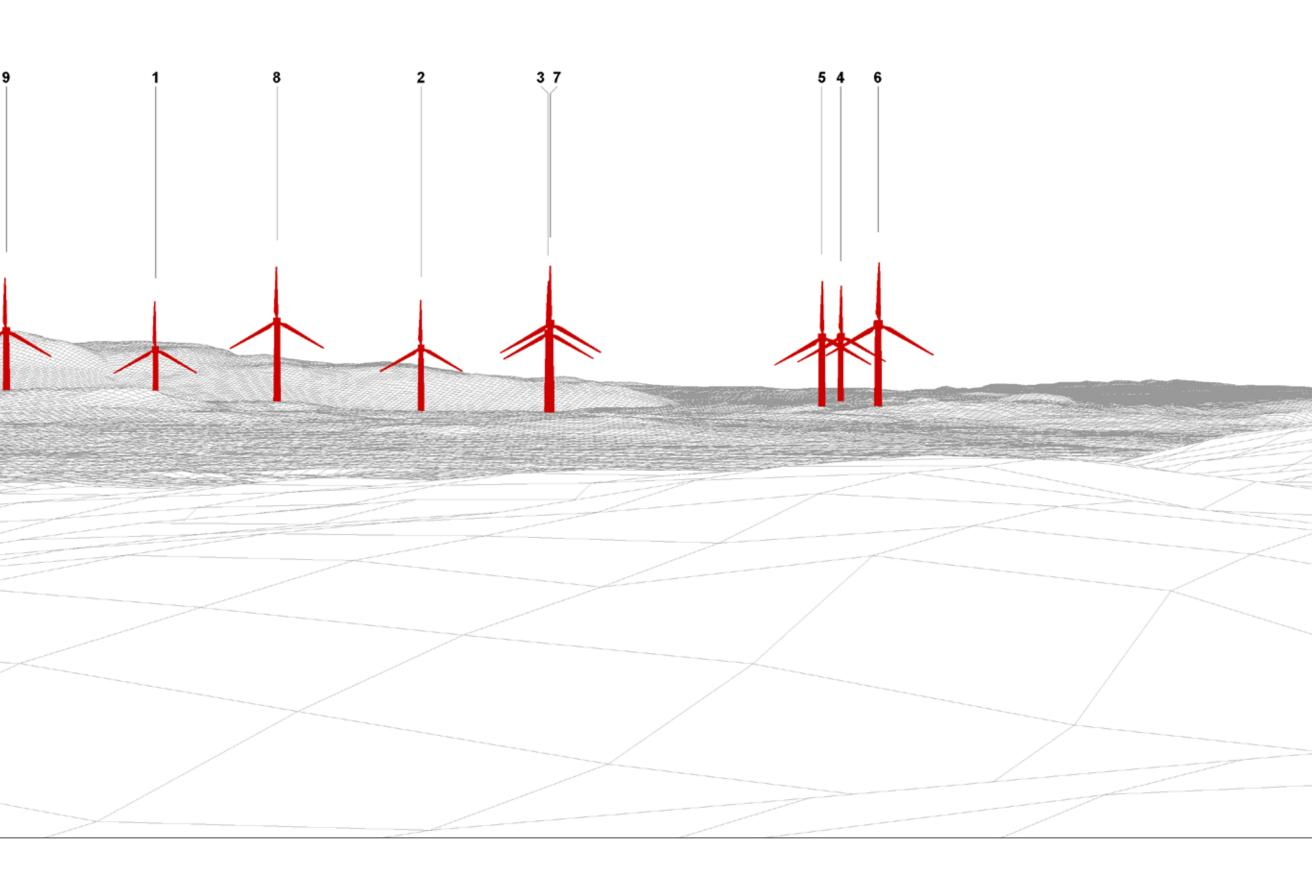
 Direction of view:
 331°

 Nearest turbine:
 3896 m

5494 N

Horizontal field of view:53.5° (planar projection)Principal distance:812.5 mmPaper size:841 x 297 mm (half A1)Correct printed image size:820 x 260 mm

Camera:Canon EOS 5DLens:Canon EF 50mm f/1.5Camera height:1.5 mDate and time:17/09/2020 10:30



View flat at a comfortable arm's length

Figure 6.23c Viewpoint 3: Minor Road near Stinchar Bridge Knockcronal



Nearest turbine: 3896 m

 OS reference:
 239597 E 595494 N

 Eye level:
 361.2 mAOD

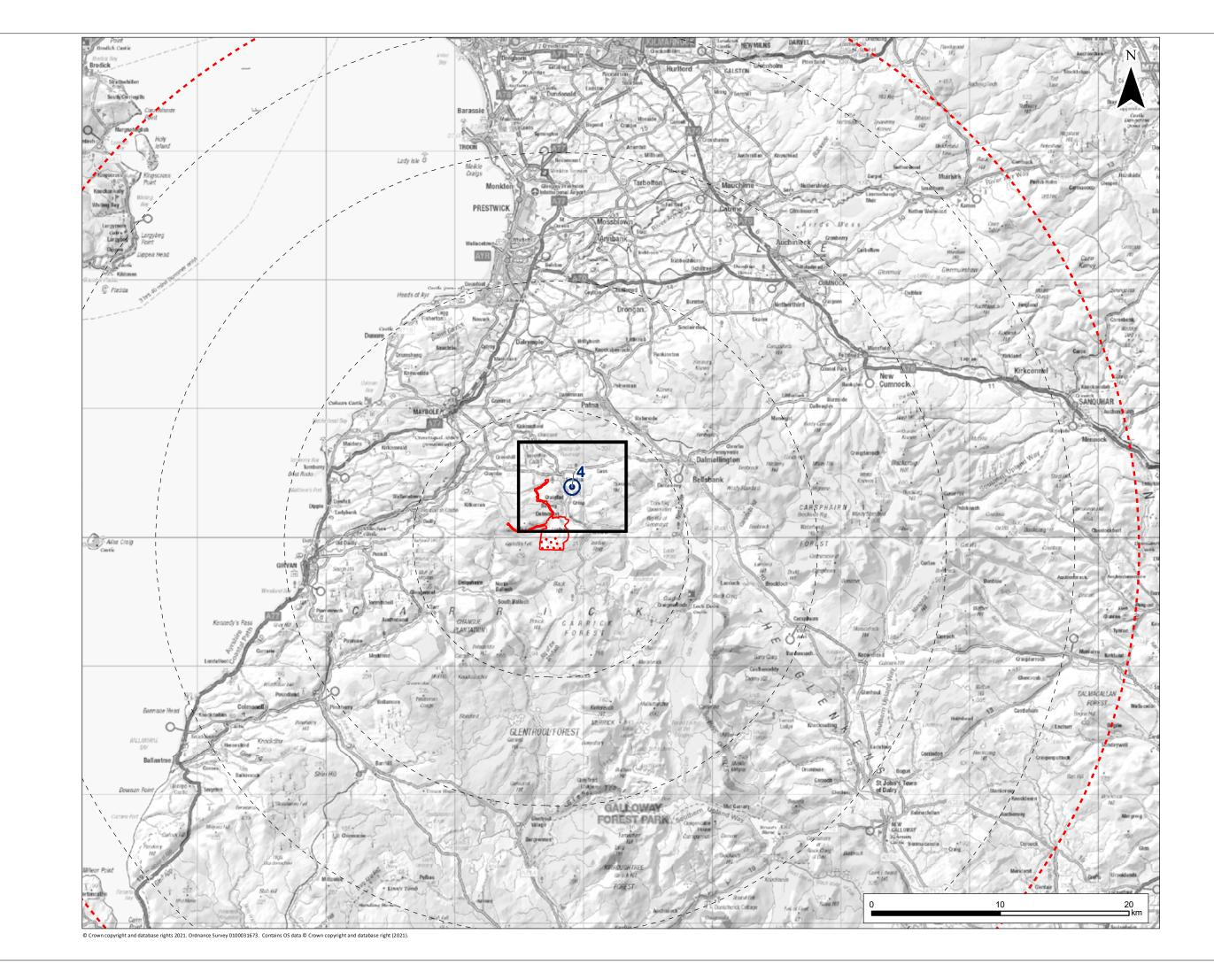
 Direction of view:
 331°

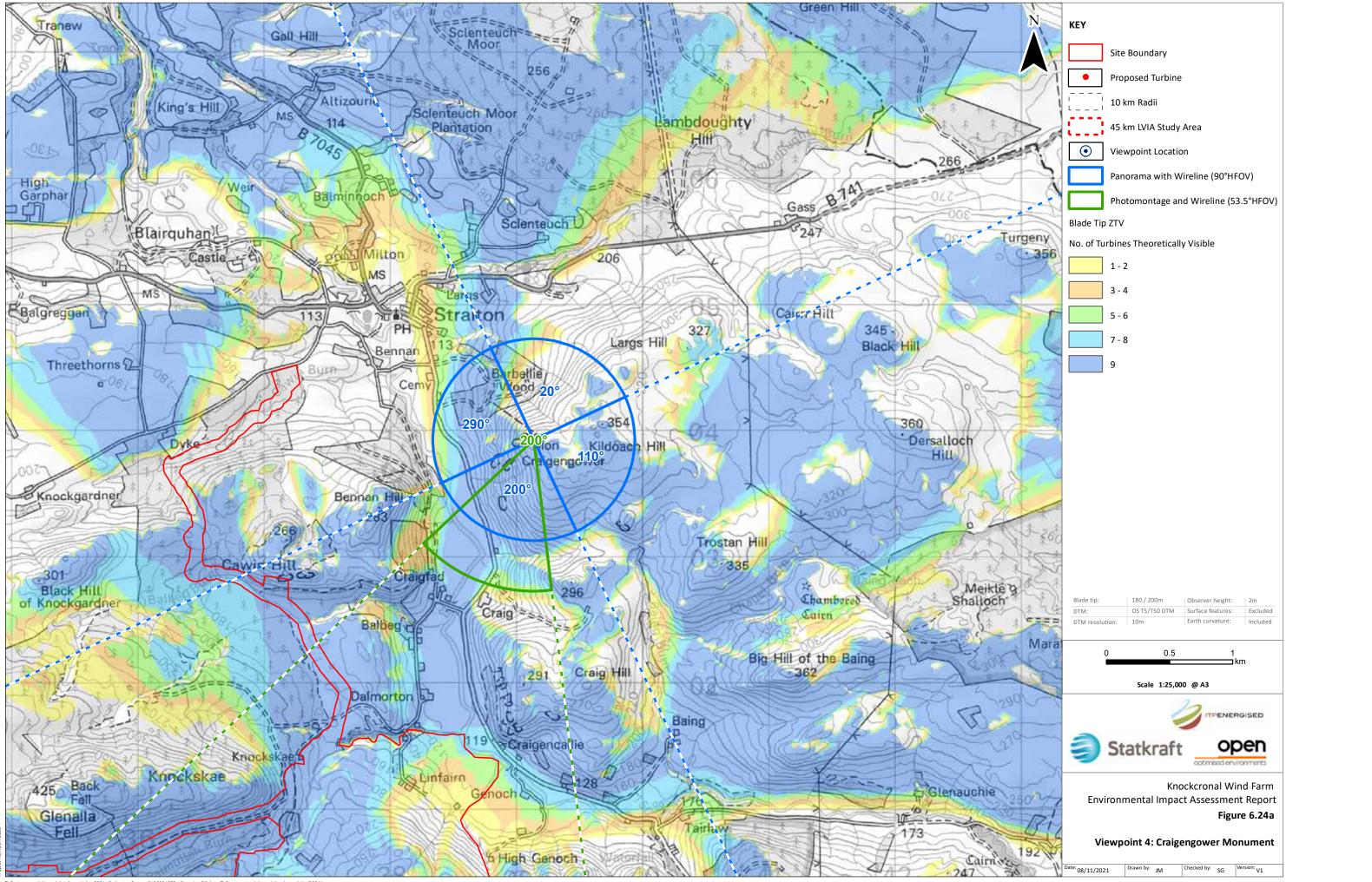
Horizontal field of view: 53.5° (planar projection) Principal distance: Paper size: Correct printed image size: 820 x 260 mm

812.5 mm 841 x 297 mm (half A1)

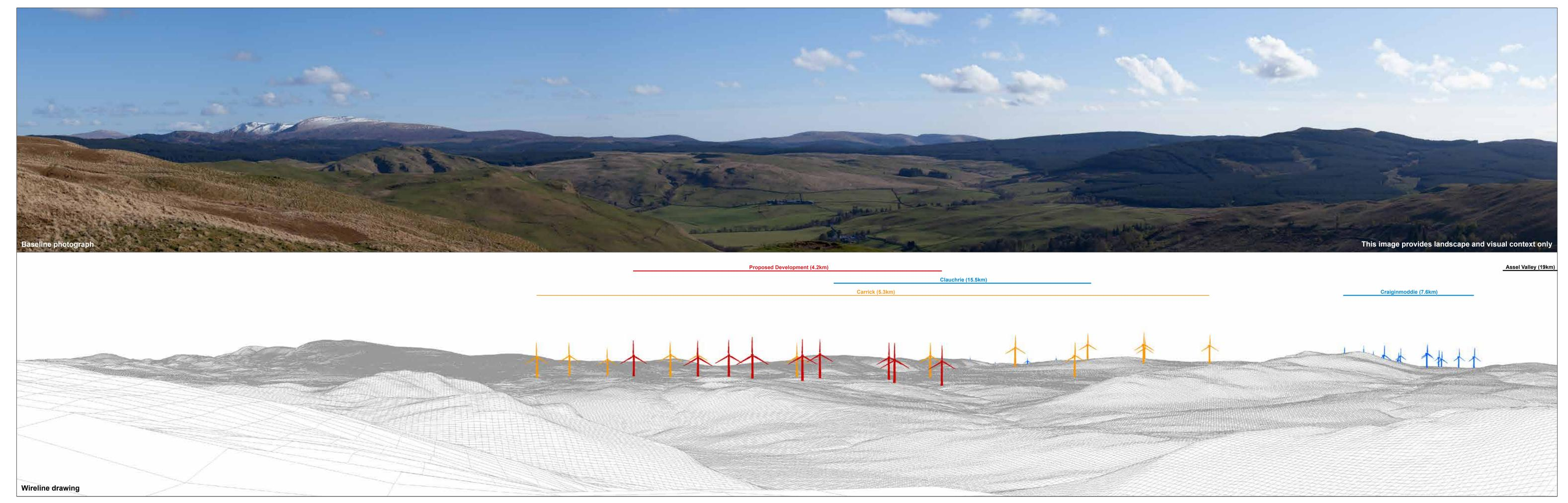
Camera:Canon EOS 5DLens:Canon EF 50mm f/1.5Camera height:1.5 m Date and time: 17/09/2020 10:30

Figure 6.23d Viewpoint 3: Minor Road near Stinchar Bridge Knockcronal © Crown copyright, All rights reserved (2021). Licence number 0100031673





© Crown copyright and database rights 2021. Ordnance Survey 0100031673. Contains OS data © Crown copyright and database right (2021).



 OS reference:
 239137 E 603928 N

 Eye level:
 330.1 mAOD

 Direction of view:
 200°

 Nearest turbine:
 4210 m

Horizontal field of view:90° (cylindrical projection)Principal distance:522 mm Paper size: Correct printed image size: 820 x 130 mm

522 mm 841 x 297 mm (half A1)

Camera:Canon EOS 5DLens:Canon EF 50mm f/1.5Camera height:3.5 mDate and time:07/05/2021 17:45

Figure 6.24b Viewpoint 4: Craigengower Monument Knockcronal © Crown copyright, All rights reserved (2021). Licence number 0100031673



OS reference: 239137 E 603928 N Eye level: Direction of view: 290° Nearest turbine: 4210 m

330.1 mAOD


Horizontal field of view: Principal distance: Paper size: Correct printed image size: 820 x 130 mm

90° (cylindrical projection) 522 mm 841 x 297 mm (half A1)

Canon EOS 5D Camera: Lens: Canon EF 50mm f/1.5 Camera height: 3.5 m Date and time: 07/05/2021 17:45

Figure 6.24c Viewpoint 4: Craigengower Monument Knockcronal © Crown copyright, All rights reserved (2021). Licence number 0100031673





OS reference: 239137 E 603928 N Eye level: Direction of view: 20° Nearest turbine: 4210 m

330.1 mAOD

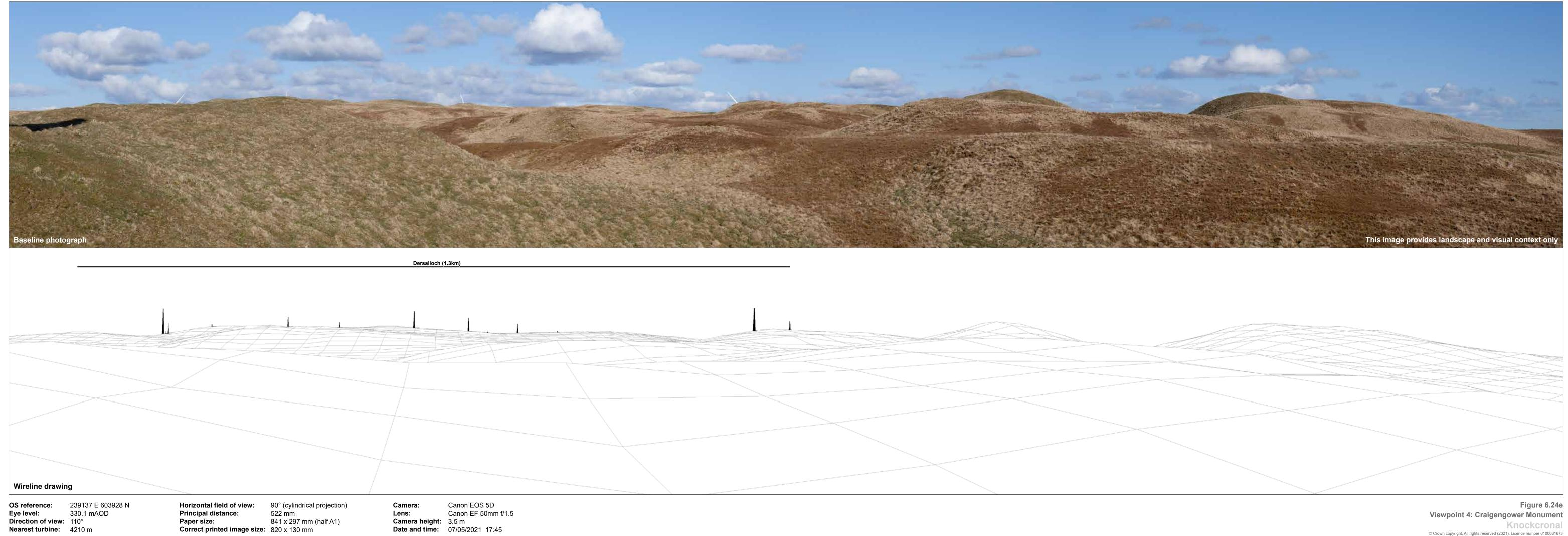
Horizontal field of view: 90° (cylindrical projection) Principal distance: Paper size: Correct printed image size: 820 x 130 mm

522 mm 841 x 297 mm (half A1)

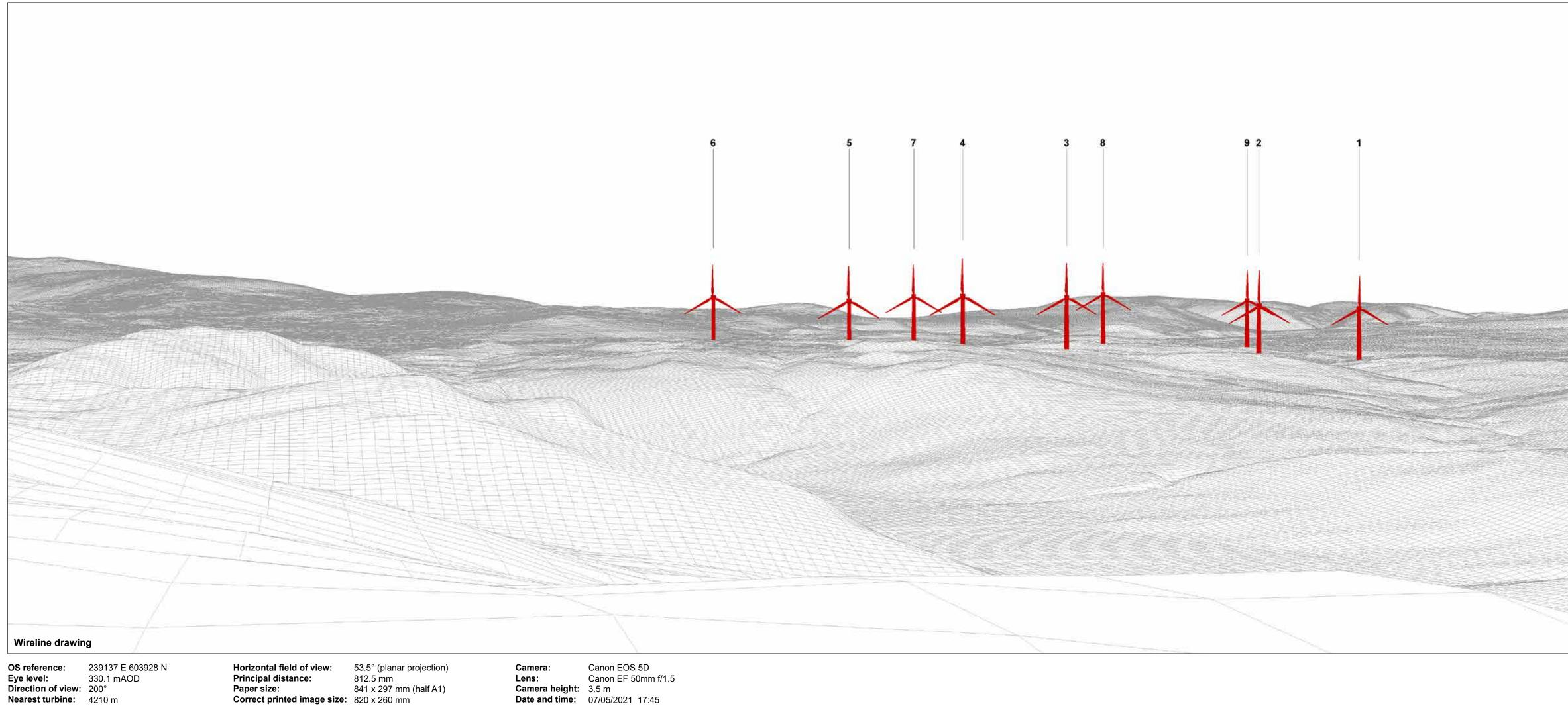
Canon EOS 5D Canon EF 50mm f/1.5 Camera: Lens: Camera height: 3.5 m Date and time: 07/05/2021 17:45

Figure 6.24d Viewpoint 4: Craigengower Monument Knockcronal

© Crown copyright, All rights reserved (2021). Licence number 0100031673



Correct printed image size: 820 x 130 mm



 OS reference:
 239137 E 603928 N

 Eye level:
 330.1 mAOD

 Direction of view:
 200°

 Nearest turbine:
 4210 m

Horizontal field of view: 53.5° (planar projection) 812.5 mm 841 x 297 mm (half A1) Principal distance: Paper size: Correct printed image size: 820 x 260 mm

View flat at a comfortable arm's length

Figure 6.24f Viewpoint 4: Craigengower Monument Knockcronal



 OS reference:
 239137 E 603928 N

 Eye level:
 330.1 mAOD

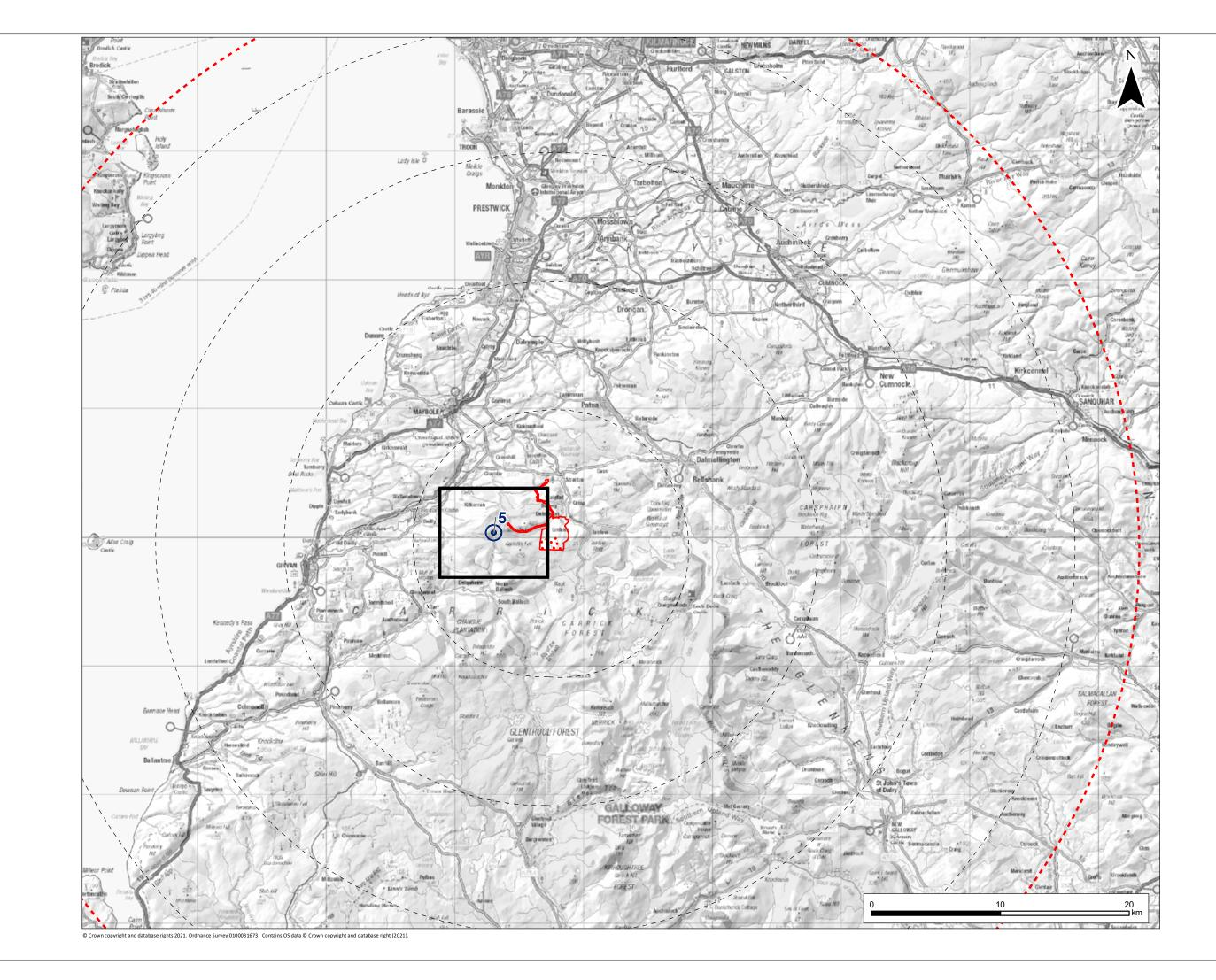
 Direction of view:
 200°

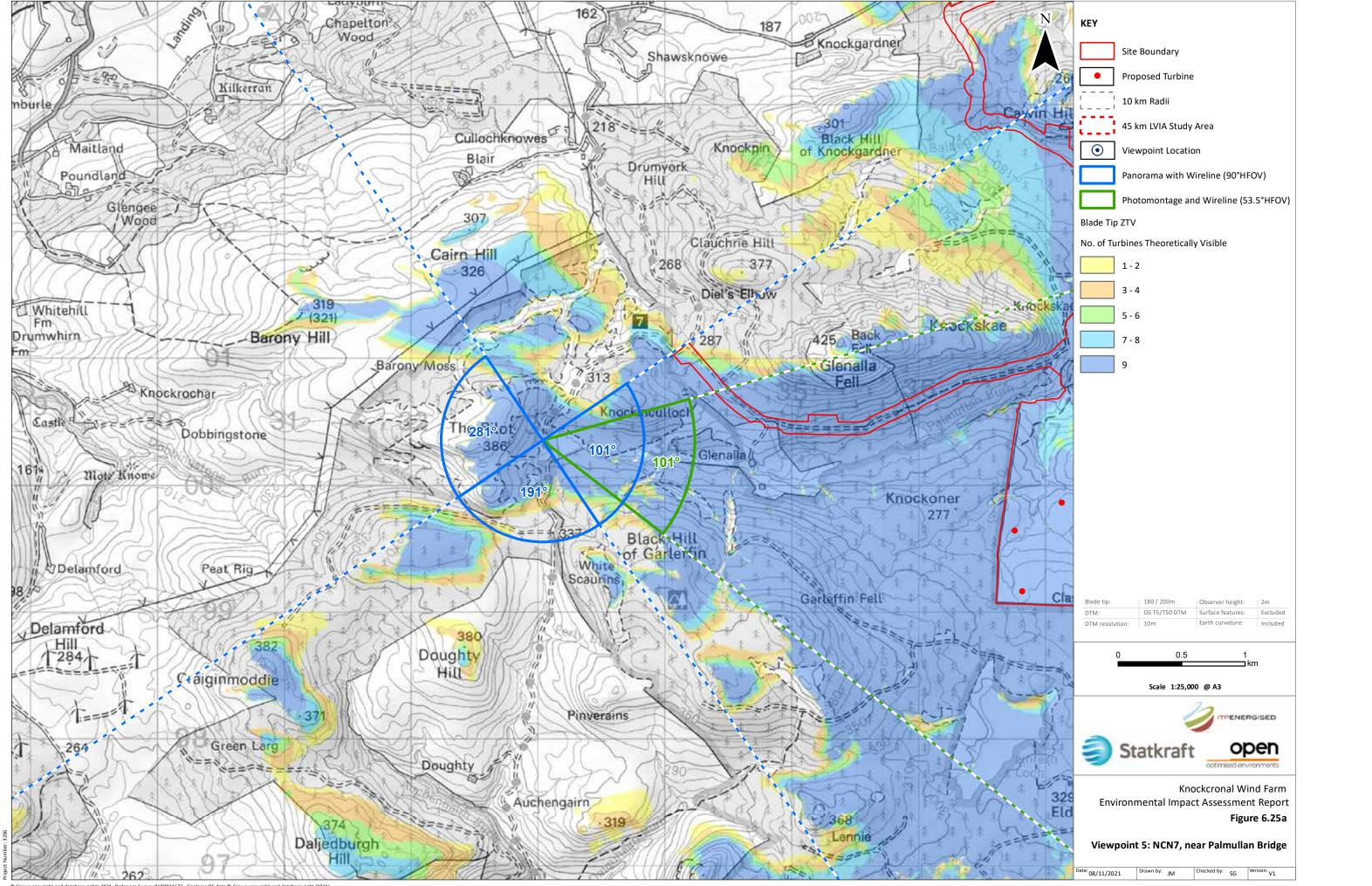
 Nearest turbine:
 4210 m

Horizontal field of view:53.5° (planar projection)Principal distance:812.5 mmPaper size:841 x 297 mm (half A1) Correct printed image size: 820 x 260 mm


Camera:Canon EOS 5DLens:Canon EF 50mm f/1.5Camera height:3.5 mDate and time:07/05/2021 17:45

Figure 6.24g Viewpoint 4: Craigengower Monument Knockcronal © Crown copyright, All rights reserved (2021). Licence number 0100031673

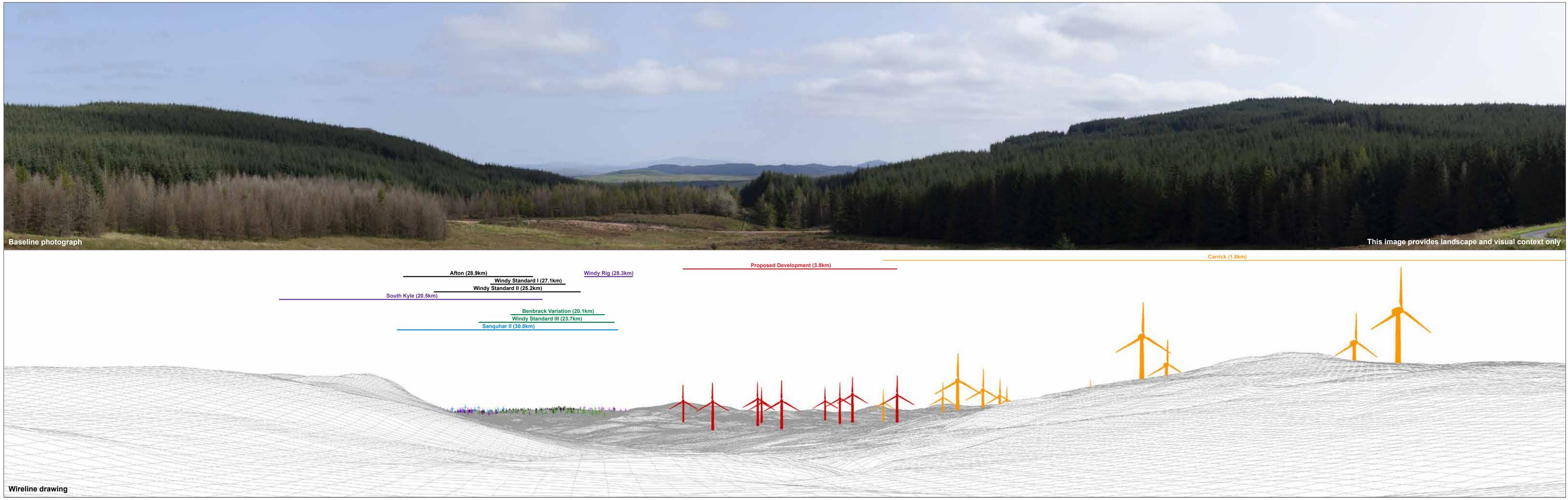




© Crown copyright and database rights 2021. Ordnance Survey 0100031673. Contains OS data © Crown copyright and database right (2021).



Afton (28	.9km)
	Windy Standard I (27.1km)
	Windy Standard II (25.2km)
outh Kyle (20.5km)	



OS reference: 233036 E 600354 N Eye level: 313.9 mAOD Direction of view: 101° Nearest turbine: 3790 m

Principal distance: Paper size: Correct printed image size: 820 x 130 mm

Horizontal field of view: 90° (cylindrical projection) 522 mm 841 x 297 mm (half A1)

Camera: Canon EOS 5D Lens: Canon EF 50mm f/1.5 Camera height: 1.5 m Date and time: 17/09/2020 13:35

Figure 6.25b Viewpoint 5: NCN7, near Palmullan Bridge Knockcronal © Crown copyright, All rights reserved (2021). Licence number 0100031673



 OS reference:
 233036 E 600354 N

 Eye level:
 313.9 mAOD

 Direction of view:
 191°

 Nearest turbine:
 3790 m

Horizontal field of view:90° (cylindrical projection)Principal distance:522 mm Paper size: Correct printed image size: 820 x 130 mm

522 mm 841 x 297 mm (half A1)

Camera:Canon EOS 5DLens:Canon EF 50mm f/1.5Camera height:1.5 mDate and time:17/09/2020 13:35

Figure 6.25c Viewpoint 5: NCN7, near Palmullan Bridge Knockcronal



 OS reference:
 233036 E 600354 N

 Eye level:
 313.9 mAOD

 Direction of view:
 281°

 Nearest turbine:
 3790 m

Horizontal field of view:90° (cylindrical projection)Principal distance:522 mm Paper size: Correct printed image size: 820 x 130 mm

522 mm 841 x 297 mm (half A1)

Camera:Canon EOS 5DLens:Canon EF 50mm f/1.5Camera height:1.5 mDate and time:17/09/2020 13:35

Figure 6.25d Viewpoint 5: NCN7, near Palmullan Bridge Knockcronal

Wireline drawing

 OS reference:
 233036 E 600354 N

 Eye level:
 313.9 mAOD

 Direction of view:
 101°

 Nearest turbine:
 3790 m

Horizontal field of view:53.5° (planar projection)Principal distance:812.5 mmPaper size:841 x 297 mm (half A1) Correct printed image size: 820 x 260 mm

Camera:Canon EOS 5DLens:Canon EF 50mm f/1.5Camera height:1.5 mDate and time:17/09/2020 13:35




Figure 6.25e Viewpoint 5: NCN7, near Palmullan Bridge Knockcronal

© Crown copyright, All rights reserved (2021). Licence number 0100031673



 OS reference:
 233036 E 600354 N

 Eye level:
 313.9 mAOD

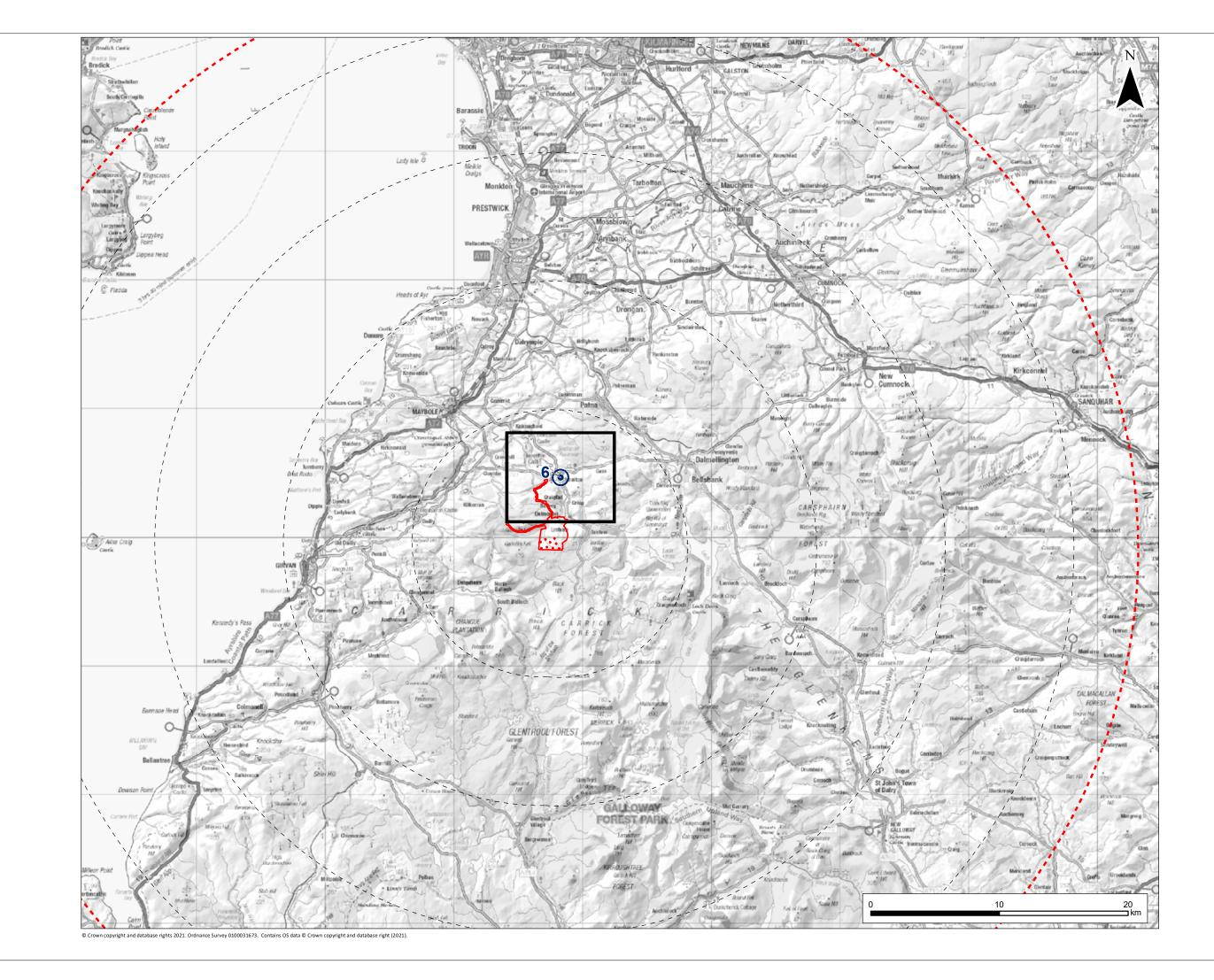
 Direction of view:
 101°
 Nearest turbine: 3790 m

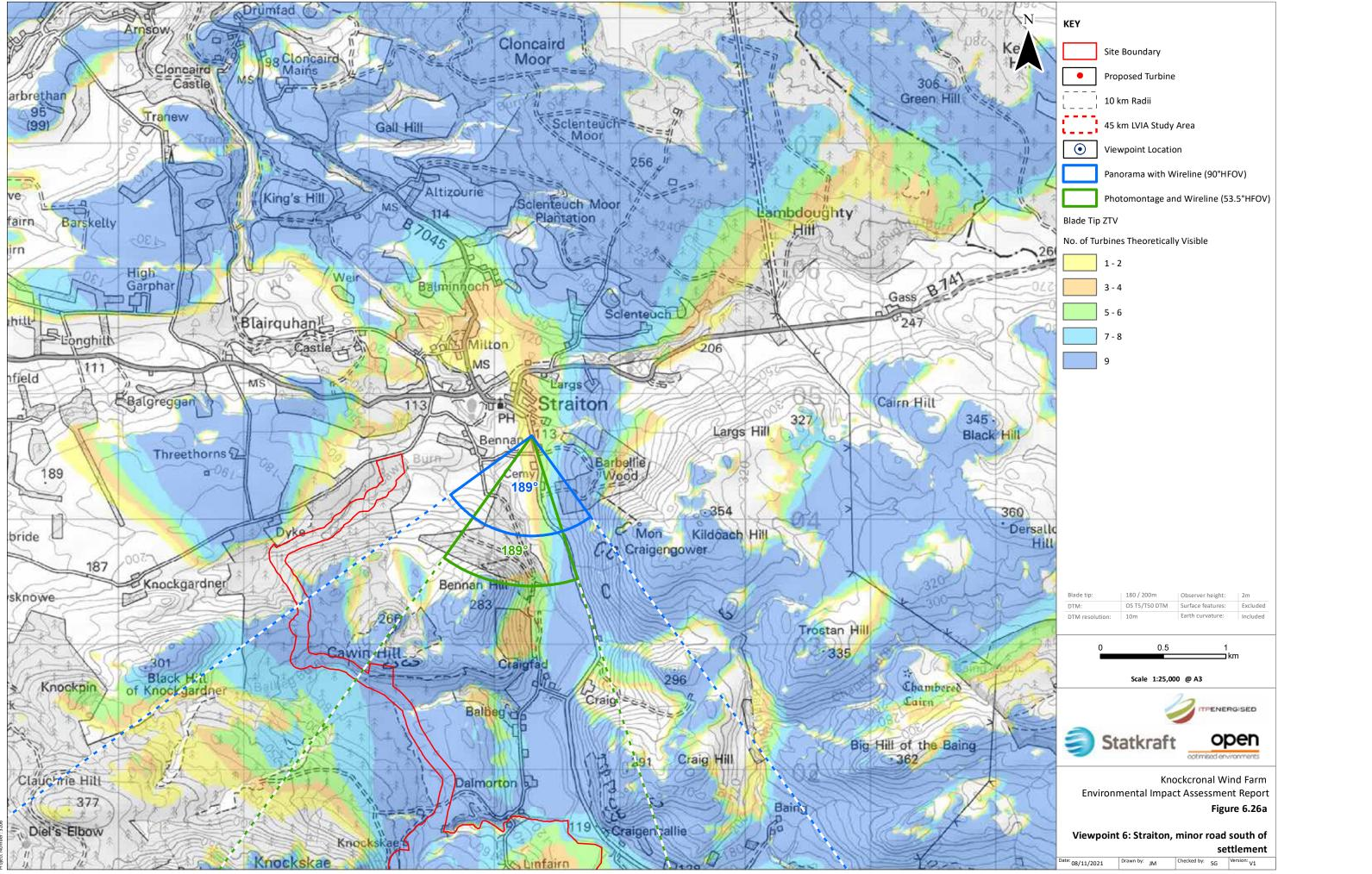
Horizontal field of view: 53.5° (planar projection) Principal distance: Paper size: Correct printed image size: 820 x 260 mm

812.5 mm 841 x 297 mm (half A1)

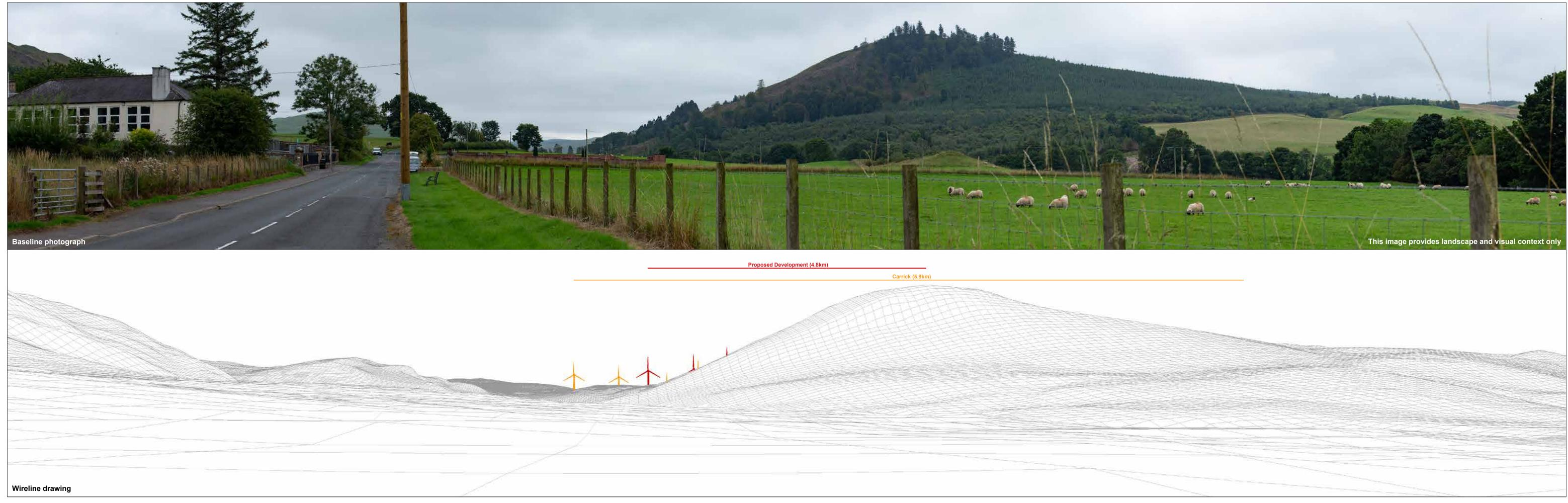
Canon EOS 5D Camera: Lens:Canon EF 50mm f/1.5Camera height:1.5 m Date and time: 17/09/2020 13:35

Figure 6.25f Viewpoint 5: NCN7, near Palmullan Bridge Knockcronal © Crown copyright, All rights reserved (2021). Licence number 0100031673





© Crown copyright and database rights 2021. Ordnance Survey 0100031673. Contains OS data © Crown copyright and database right (2021).



OS reference: 238298 E 604666 N Eye level:110.8 mA0Direction of view:189°Nearest turbine:4765 m 110.8 mAOD

Horizontal field of view:90° (cylindrical projection)Principal distance:522 mm Paper size: Correct printed image size: 820 x 130 mm

522 mm 841 x 297 mm (half A1)

Camera:Canon EOS 6DLens:Canon EF 50mm f/1.6Camera height:1.5 m Date and time: 27/08/2021 11:45

Figure 6.26b Viewpoint 6: Straiton, minor road south of settlement Knockcronal

	í.
Wireline drawing	

Eye level:110.8 mA0Direction of view:189°Nearest turbine:4765 m 110.8 mAOD


Horizontal field of view:53.5° (planar projection)Principal distance:812.5 mmPaper size:841 x 297 mm (half A1)Correct printed image size:820 x 260 mm

 Lens:
 Canon EF 50mm f/1.6

 Camera height:
 1.5 m

 Date and time:
 27/08/2021
 11:45

C



View flat at a comfortable arm's length

Figure 6.26c Viewpoint 6: Straiton, minor road south of settlement Knockcronal



 OS reference:
 238298 E 604666 N

 Eye level:
 110.8 mAOD

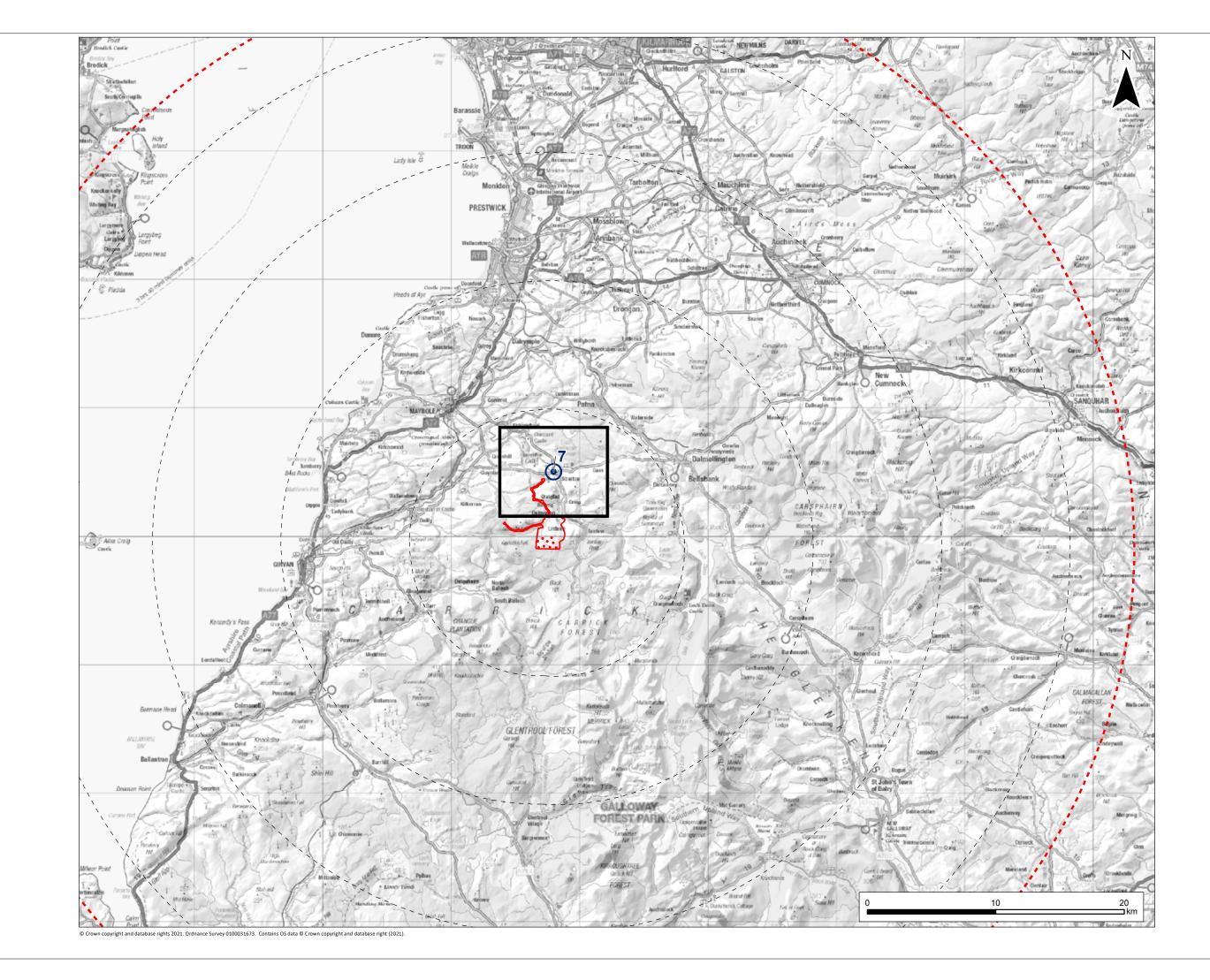
 Direction of view:
 189°

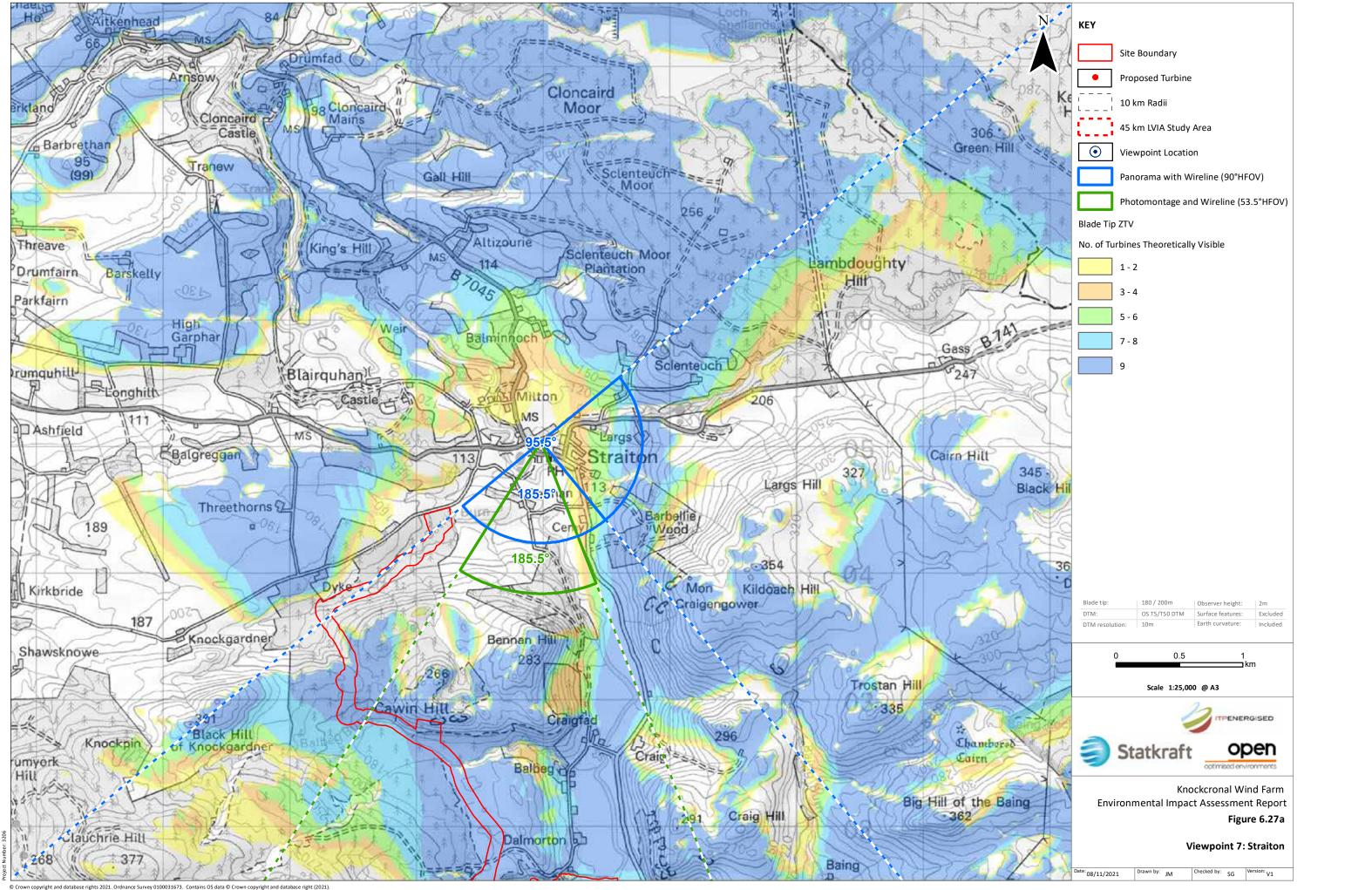
 Nearest turbine:
 4765 m


Horizontal field of view:53.5° (planar projection)Principal distance:812.5 mmPaper size:841 x 297 mm (half A1)Correct printed image size:820 x 260 mm

Camera:Canon EOS 6DLens:Canon EF 50mm f/1.6Camera height:1.5 mDate and time:27/08/2021 11:45

Figure 6.26d Viewpoint 6: Straiton, minor road south of settlement Knockcronal








Eye level:109.1 mA0Direction of view:95.5°Nearest turbine:5117 m 109.1 mAOD Horizontal field of view:90° (cylindrical projection)Principal distance:522 mm Paper size: Correct printed image size: 820 x 130 mm

522 mm 841 x 297 mm (half A1)

Camera:Canon EOS 5DLens:Canon EF 50mm f/1.5Camera height:1.5 mDate and time:17/09/2020 15:20

Figure 6.27b Viewpoint 7: Straiton Knockcronal



 OS reference:
 237983 E 605039 N

 Eye level:
 109.1 mAOD

 Direction of view:
 185.5°


 Nearest turbine:
 5117 m

Horizontal field of view:90° (cylindrical projection)Principal distance:522 mmPaper size:841 x 297 mm (half A1) Principal distance:522 mmPaper size:841 x 297 mm (half A1)Correct printed image size:820 x 130 mm

Camera:Canon EOS 5DLens:Canon EF 50mm f/1.5Camera height:1.5 mDate and time:17/09/2020 15:20

Figure 6.27c Viewpoint 7: Straiton

Knockcronal © Crown copyright, All rights reserved (2021). Licence number 0100031673



 OS reference:
 237983 E 605039 N

 Eye level:
 109.1 mAOD

 Direction of view:
 185.5°

 Nearest turbine:
 5117 m

Horizontal field of view:53.5° (planar projection)Principal distance:812.5 mmPaper size:841 x 297 mm (half A1) Correct printed image size: 820 x 260 mm

Camera:Canon EOS 5DLens:Canon EF 50mm f/1.5Camera height:1.5 mDate and time:17/09/2020 15:20

View flat at a comfortable arm's length

Figure 6.27d Viewpoint 7: Straiton Knockcronal © Crown copyright, All rights reserved (2021). Licence number 0100031673



 OS reference:
 237983 E 605039 N

 Eye level:
 109.1 mAOD

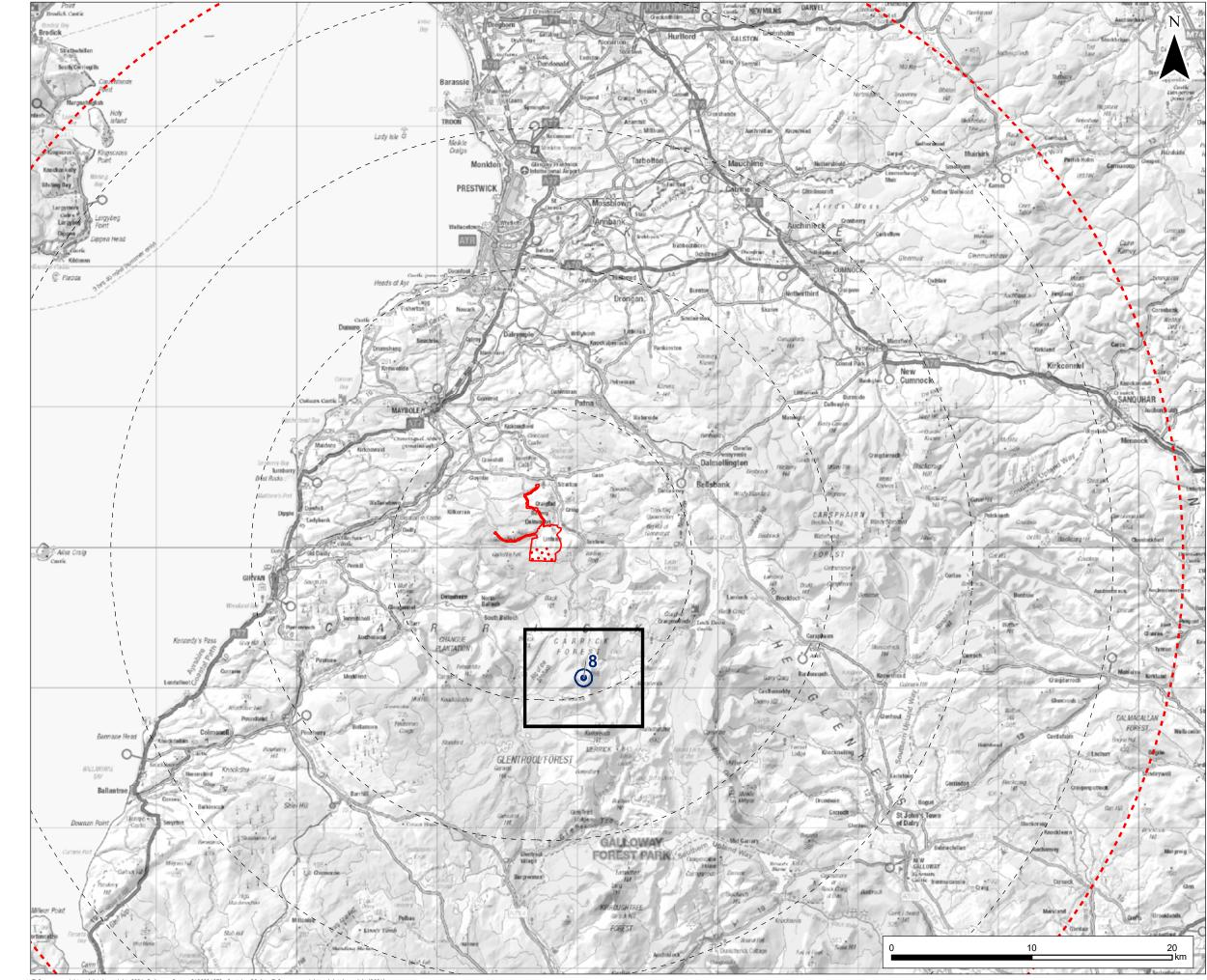
 Direction of view:
 185.5°

 Nearest turbine:
 5117 m

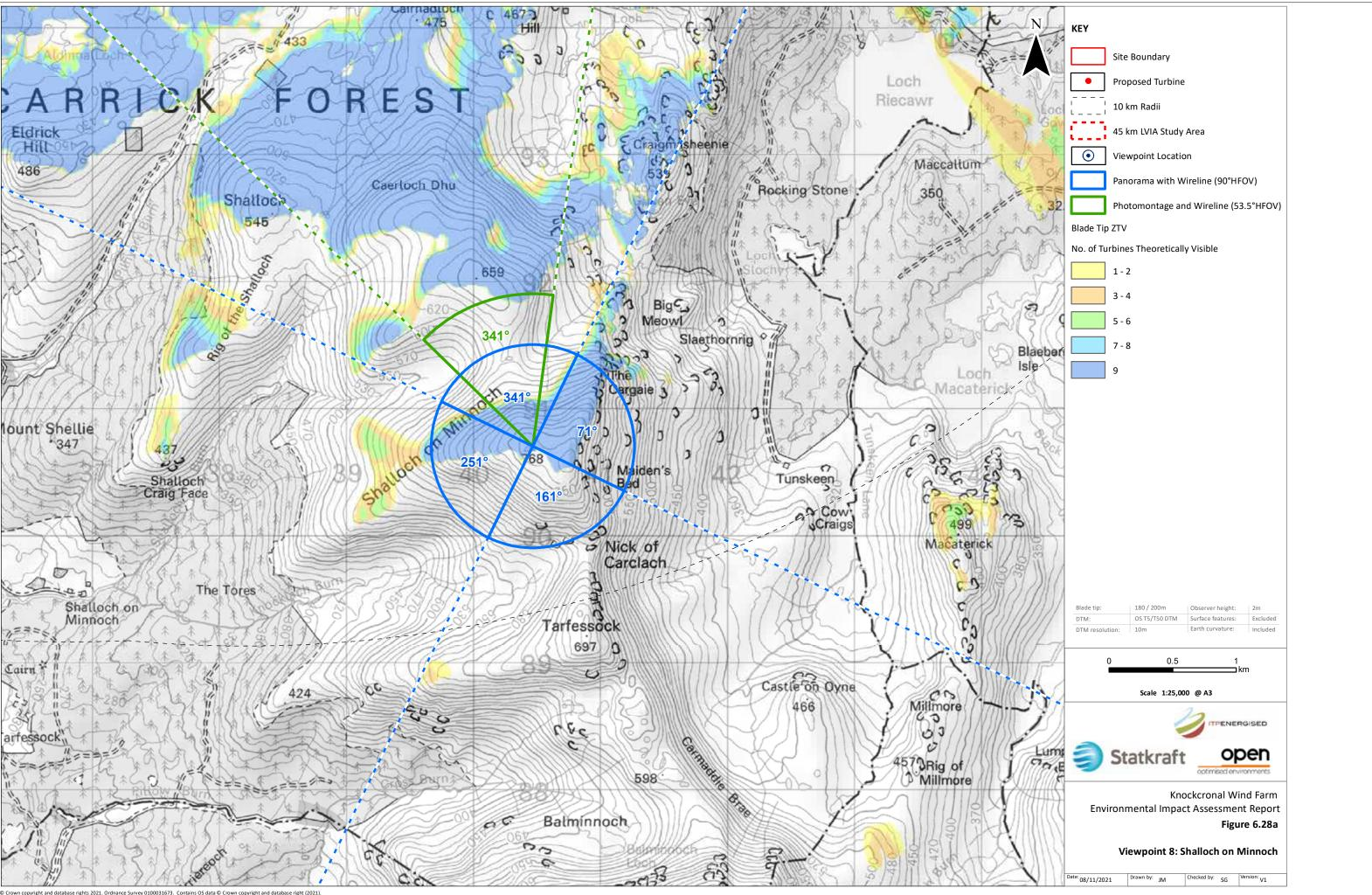
Horizontal field of view:53.5° (planar projection)Principal distance:812.5 mmPaper size:841 x 297 mm (half A1) Principal distance:812.5 mmPaper size:841 x 297 mm (half A1)Correct printed image size:820 x 260 mm

Camera:Canon EOS 5DLens:Canon EF 50mm f/1.5Camera height:1.5 mDate and time:17/09/2020 15:20


Figure 6.27e Viewpoint 7: Straiton Knockcronal © Crown copyright, All rights reserved (2021). Licence number 0100031673




base rights 2021. Ordnance Survey 0100031673. Contains OS data © Crown copyright and database right (2021).



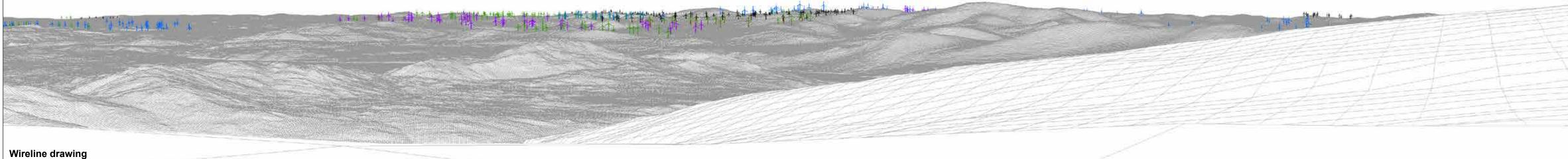
© Crown copyright and database rights 2021. Ordnance Survey 0100031673. Contains OS data © Crown copyright and database right (2021).



Knockcronal © Crown copyright, All rights reserved (2021). Licence number 0100031673



Bank <u>end Rig (49</u> .3km)	Glenmuckloch (3	8.1km)					
Bankend Rig Extn (48.7km)	Enoch Hill (22.2km)	Hare Hill (30.8km)	Afton (25.4km)	Whites <u>ide Hill (3</u> 3.6km)		Wether Hill (28.7km)	
Overhill (23.6km) Greenburn (26.8km)	Kennoxhead (47.8km)	Hare Hill Extension (31km)	Sanquhar (33km)	Windy Rig (22.8km)		Cornharrow (27.1km)	
North Kyle (20.2km)	South Kyle (17.8km)				Lorg (Variation) (28.8km)	Shepherds Rig (21km)	
	Penbreck (44.2km) Benb	rack Variation (16.2km)	Windy Standard I (22.7km)				
	Lethans Resub (36.8km)		andard II (21.2km)				
	P		Sanquhar Six Community WF (30.5km)				
			andard III (18.7km)				
	<u> </u>	encloe Forest Resub (23.8km)		Sanquhar II (27.3km)		•	



 OS reference:
 240467 E 590705 N

 Eye level:
 769.9 mAOD

 Direction of view:
 71°

 Nearest turbine:
 8726 m

Horizontal field of view: Principal distance: Paper size: Correct printed image size: 820 x 130 mm

90° (cylindrical projection) 522 mm 841 x 297 mm (half A1)

Camera:Canon EOS 5DLens:Canon EF 50mm f/1.5Camera height:1.5 mDate and time:09/04/2021 13:25

Figure 6.28c Viewpoint 8: Shalloch on Minnoch Knockcronal © Crown copyright, All rights reserved (2021). Licence number 0100031673



 OS reference:
 240467 E 590705 N

 Eye level:
 769.9 mAOD

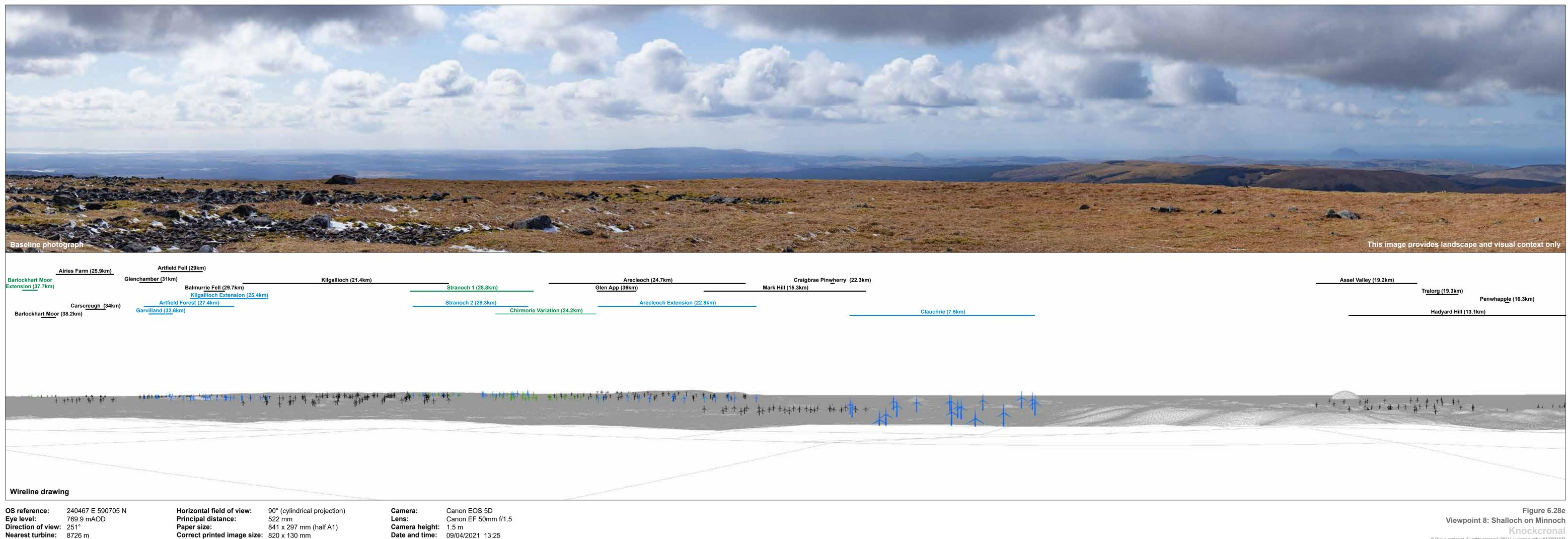
 Direction of view:
 161°

 Nearest turbine:
 8726 m

Horizontal field of view:90° (cylindrical projection)Principal distance:522 mmPaper size:841 x 297 mm (half A1) Principal distance:522 mmPaper size:841 x 297 mm (half A1)Correct printed image size:820 x 130 mm

Camera:Canon EOS 5DLens:Canon EF 50mm f/1.5Camera height:1.5 mDate and time:09/04/2021 13:25

Figure 6.28d Viewpoint 8: Shalloch on Minnoch Knockcronal © Crown copyright, All rights reserved (2021). Licence number 0100031673



Arecleoch (24.7km)	Craigbrae Pinwherry (22.3km
Glen App (36km)	Mark Hill (15.3km)

© Crown copyright, All rights reserved (2021). Licence number 0100031673

Wireline drawing

 OS reference:
 240467 E 590705 N

 Eye level:
 769.9 mAOD

 Direction of view:
 341°

 Nearest turbine:
 8726 m

Horizontal field of view:53.5° (planar projection)Principal distance:812.5 mmPaper size:841 x 297 mm (half A1) Correct printed image size: 820 x 260 mm

Camera:Canon EOS 5DLens:Canon EF 50mm f/1.5Camera height:1.5 mDate and time:09/04/2021 13:25

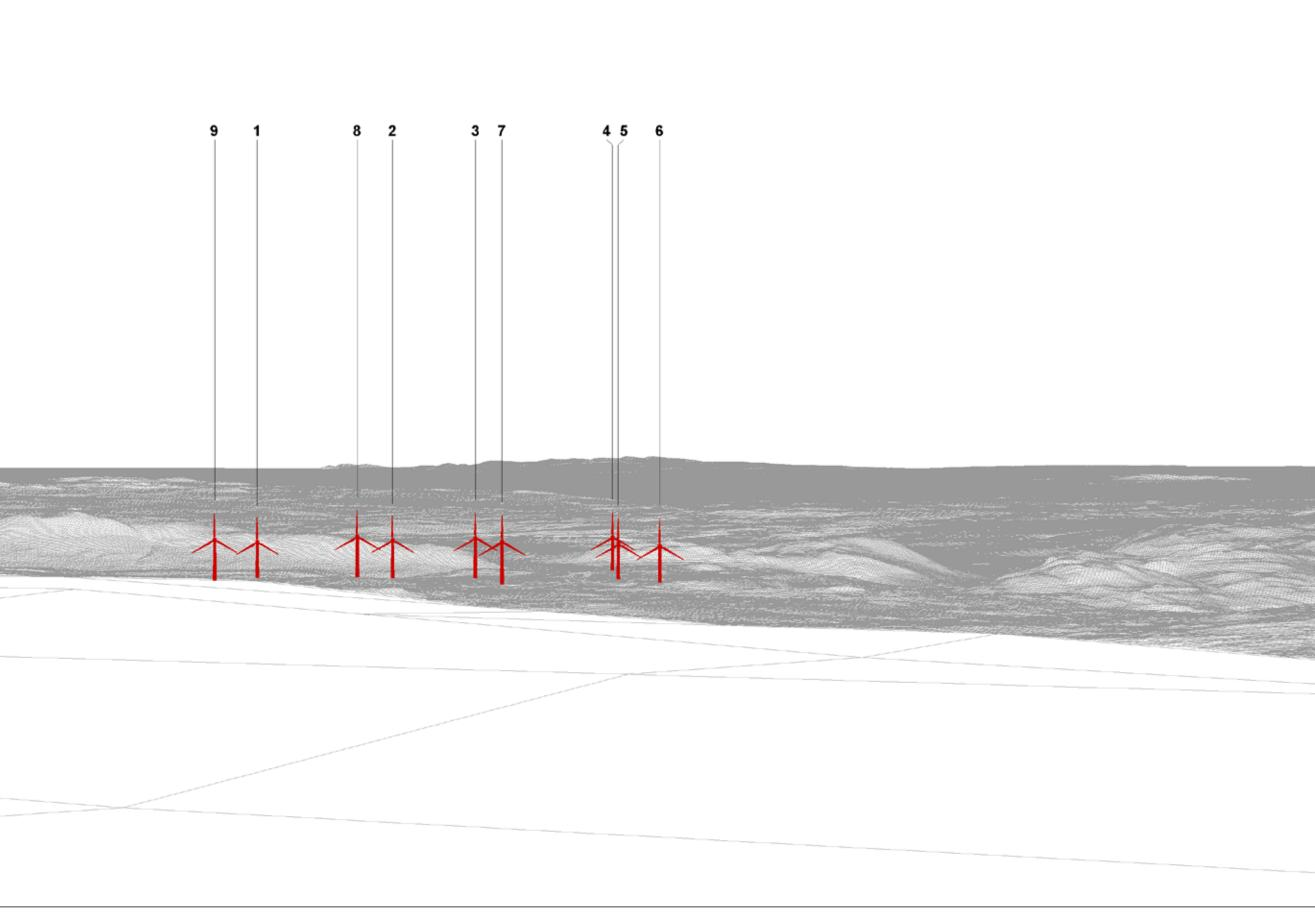




Figure 6.28f Viewpoint 8: Shalloch on Minnoch Knockcronal © Crown copyright, All rights reserved (2021). Licence number 0100031673



 OS reference:
 240467 E 590705 N

 Eye level:
 769.9 mAOD

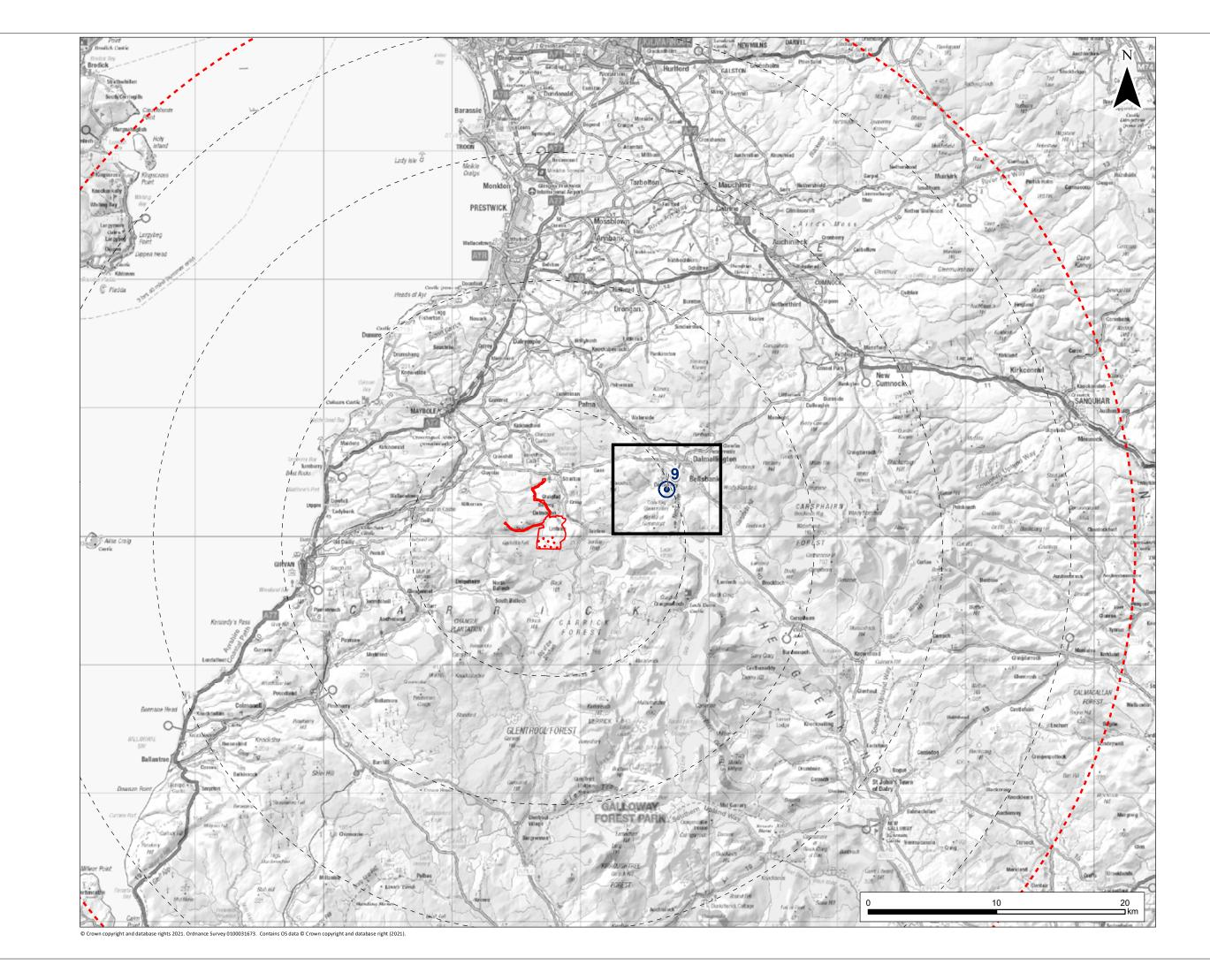
 Direction of view:
 341°

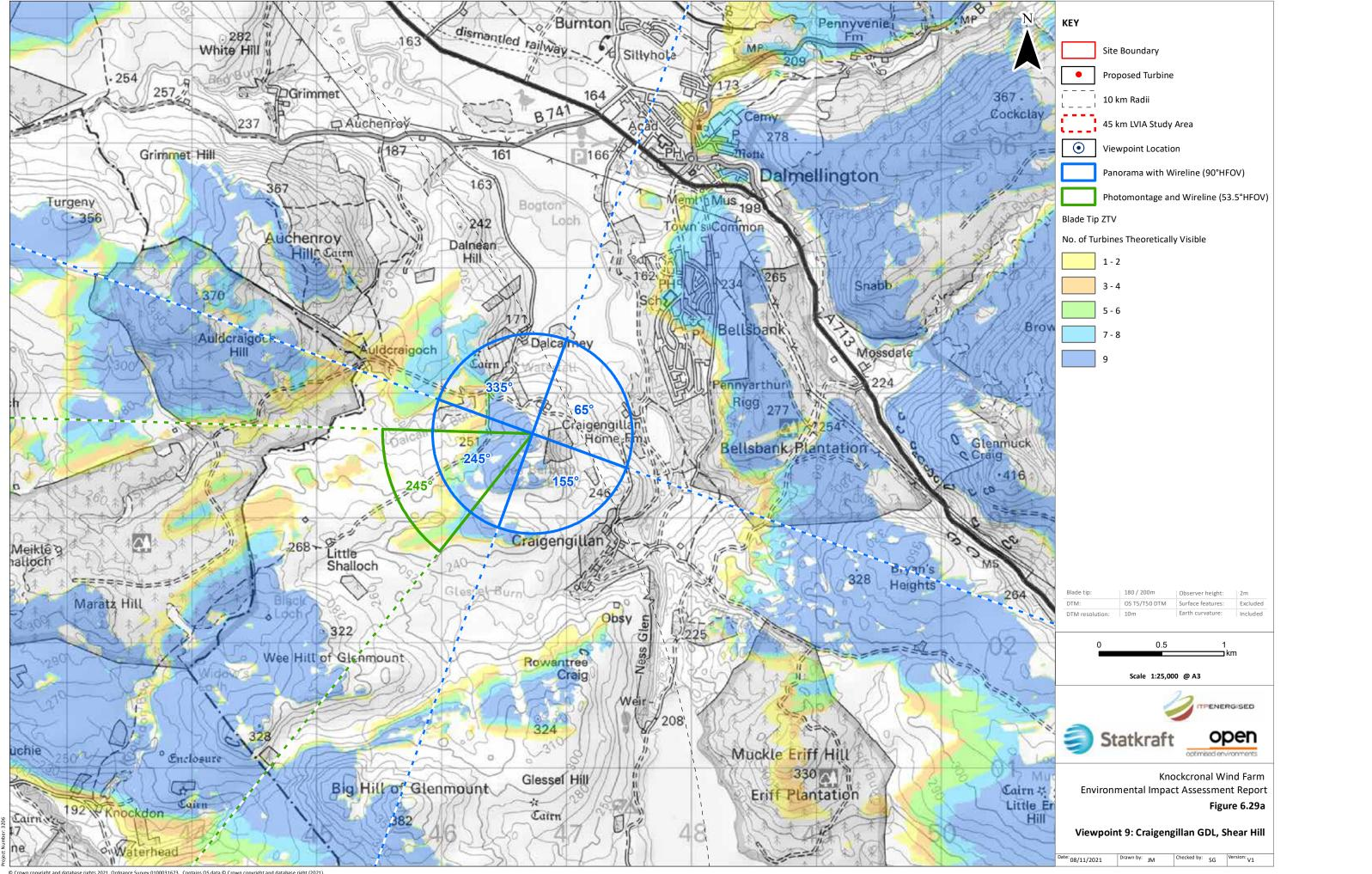
 Nearest turbine:
 8726 m

Horizontal field of view:53.5° (planar projection)Principal distance:812.5 mmPaper size:841 x 297 mm (half A1) Correct printed image size: 820 x 260 mm


Camera:Canon EOS 5DLens:Canon EF 50mm f/1.5Camera height:1.5 mDate and time:09/04/2021 13:25

Figure 6.28g Viewpoint 8: Shalloch on Minnoch Knockcronal © Crown copyright, All rights reserved (2021). Licence number 0100031673





© Crown copyright and database rights 2021. Ordnance Survey 0100031673. Contains OS data © Crown copyright and database right (2021).



OS reference: 246726 E 603675 N Eye level:


283.8 mAOD Direction of view: 245° Nearest turbine: 9647 m

Horizontal field of view: Principal distance: Paper size: Correct printed image size: 820 x 130 mm

90° (cylindrical projection) 522 mm 841 x 297 mm (half A1)

Canon EOS 5D Camera: Canon EF 50mm f/1.5 Lens: Camera height: 1.5 m Date and time: 09/04/2021 10:00

Figure 6.29b Viewpoint 9: Craigengillan GDL, Shear Hill Knockcronal © Crown copyright, All rights reserved (2021). Licence number 0100031673



 OS reference:
 246726 E 603675 N

 Eye level:
 283.8 mAOD

 Direction of view:
 335°

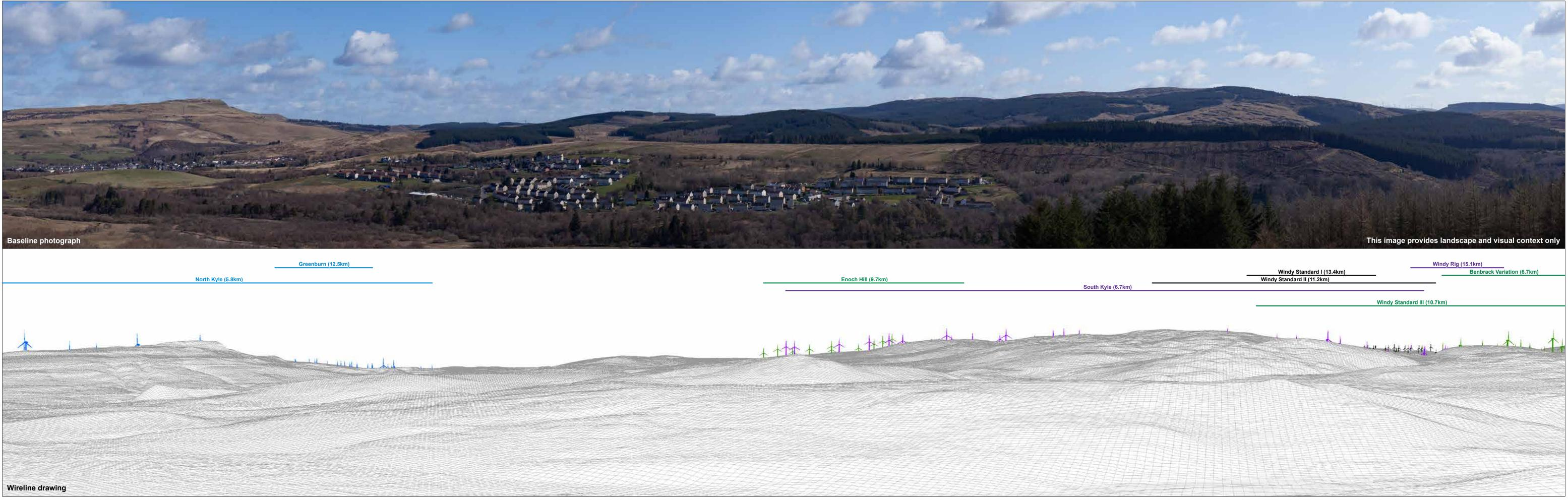
 Nearest turbine:
 9647 m


Horizontal field of view:90° (cylindrical projection)Principal distance:522 mm Paper size: Correct printed image size: 820 x 130 mm

522 mm 841 x 297 mm (half A1)

Camera:Canon EOS 5DLens:Canon EF 50mm f/1.5Camera height:1.5 mDate and time:09/04/2021 10:00

Figure 6.29c Viewpoint 9: Craigengillan GDL, Shear Hill Knockcronal © Crown copyright, All rights reserved (2021). Licence number 0100031673





OS reference: 246726 E 603675 N Eye level: **Direction of view:** 65° Nearest turbine: 9647 m

283.8 mAOD

Horizontal field of view: 90° (cylindrical projection) Principal distance: Paper size: Correct printed image size: 820 x 130 mm

522 mm 841 x 297 mm (half A1)

Camera: Canon EOS 5D Lens: Canon EF 50mm f/1.5 Camera height: 1.5 m Date and time: 09/04/2021 10:00

Figure 6.29d Viewpoint 9: Craigengillan GDL, Shear Hill Knockcronal © Crown copyright, All rights reserved (2021). Licence number 0100031673



OS reference: 246726 E 603675 N Eye level:243720 EEye level:283.8 mA0Direction of view:155°Nearest turbine:9647 m

283.8 mAOD

Horizontal field of view:90° (cylindrical projection)Principal distance:522 mm Paper size: Correct printed image size: 820 x 130 mm

522 mm 841 x 297 mm (half A1)

Canon EOS 5D Camera: Canon EF 50mm f/1.5 Lens: Camera height: 1.5 m Date and time: 09/04/2021 10:00

Figure 6.29e Viewpoint 9: Craigengillan GDL, Shear Hill Knockcronal © Crown copyright, All rights reserved (2021). Licence number 0100031673

Wireline drawing

 OS reference:
 246726 E 603675 N

 Eye level:
 283.8 mAOD

 Direction of view:
 245°

 Nearest turbine:
 9647 m

2422


Horizontal field of view: 53.5° (planar projection) Principal distance: Paper size: Correct printed image size: 820 x 260 mm

the second second second second

812.5 mm 841 x 297 mm (half A1)

And the second s

Camera:Canon EOS 5DLens:Canon EF 50mm f/1.5Camera height:1.5 m Date and time: 09/04/2021 10:00



View flat at a comfortable arm's length

Figure 6.29f Viewpoint 9: Craigengillan GDL, Shear Hill Knockcronal © Crown copyright, All rights reserved (2021). Licence number 0100031673



 OS reference:
 246726 E 603675 N

 Eye level:
 283.8 mAOD

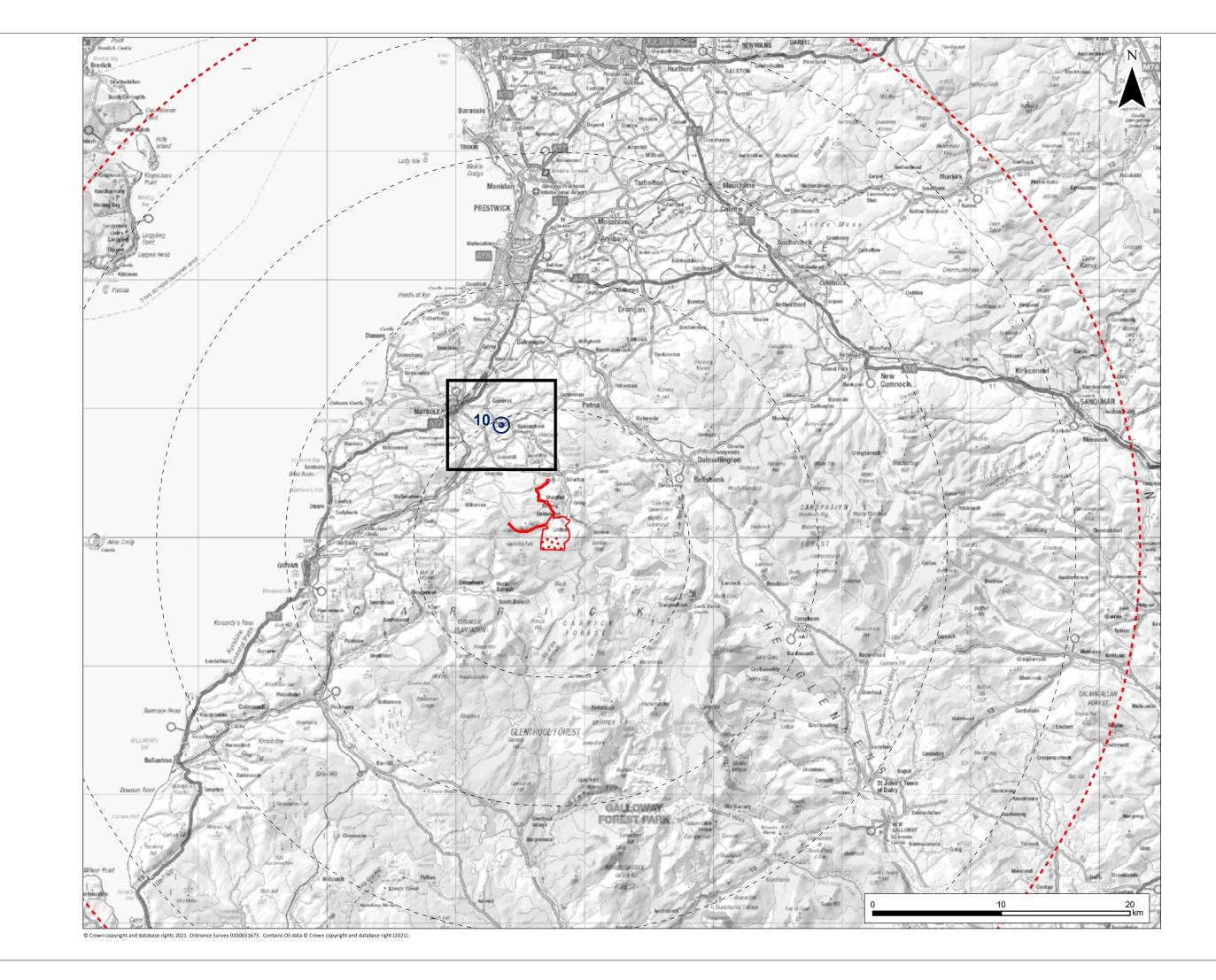
 Direction of view:
 245°

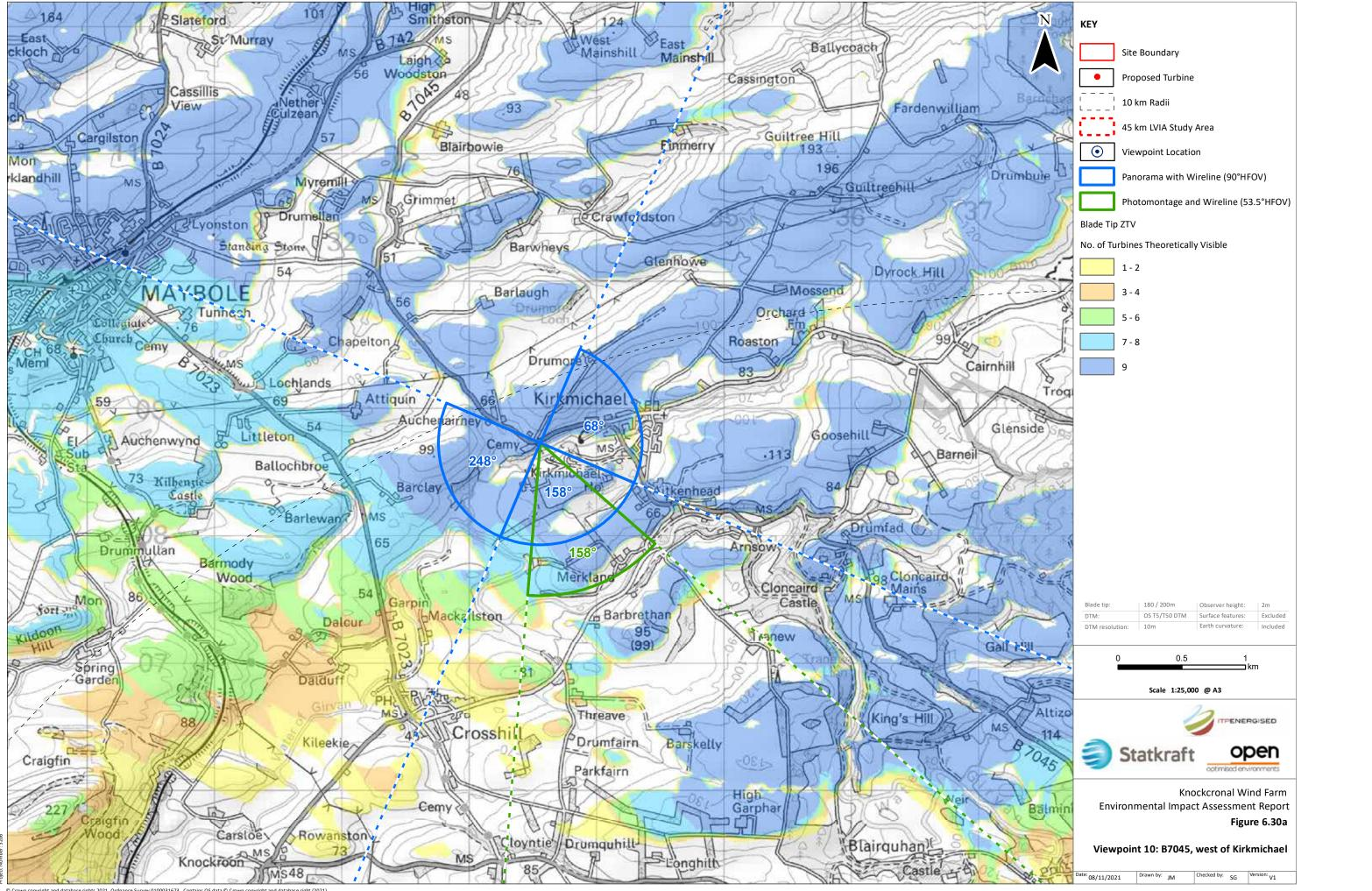
 Nearest turbine:
 9647 m

Horizontal field of view:53.5° (planar projection)Principal distance:812.5 mmPaper size:841 x 297 mm (half A1)Correct printed image size:820 x 260 mm

Camera:Canon EOS 5DLens:Canon EF 50mm f/1.5Camera height:1.5 mDate and time:09/04/2021 10:00

Figure 6.29g Viewpoint 9: Craigengillan GDL, Shear Hill Knockcronal © Crown copyright, All rights reserved (2021). Licence number 0100031673





© Crown copyright and database rights 2021. Ordnance Survey 0100031673. Contains OS data © Crown copyright and database right (2021).



Wireline drawing

OS reference: 233558 E 608730 N Eye level: 69.9 mAOD Direction of view: 68° Nearest turbine: 9560 m

Horizontal field of view: 90° (cylindrical projection) Principal distance: Paper size: Correct printed image size: 820 x 130 mm

522 mm 841 x 297 mm (half A1)

Camera:Canon EOS 5DLens:Canon EF 50mm f/1.4Camera height:1.5 mDate and time:17/09/2020 14:55




Figure 6.30b Viewpoint 10: B7045, west of Kirkmichael Knockcronal © Crown copyright, All rights reserved (2021). Licence number 0100031673

Baseline photograph	Dersalloch (8.2km)			
+ + + + +	h h h h h			

 OS reference:
 233558 E 608730 N

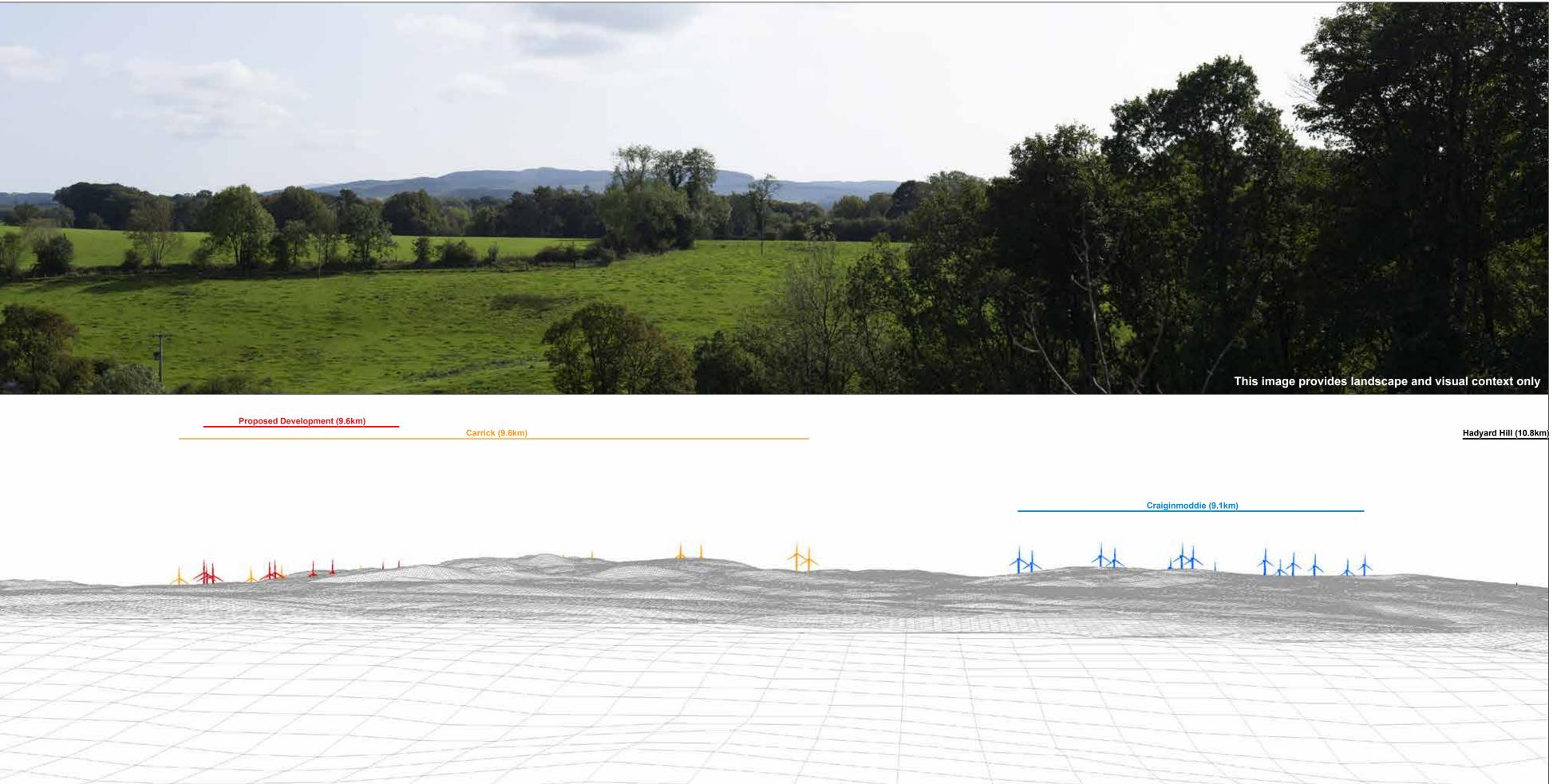
 Eye level:
 69.9 mAOD

 Direction of view:
 158°
 Nearest turbine: 9560 m

Horizontal field of view:90° (cylindrical projection)Principal distance:522 mm Paper size: Correct printed image size: 820 x 130 mm

522 mm 841 x 297 mm (half A1)

Camera:Canon EOS 5DLens:Canon EF 50mm f/1.4Camera height:1.5 mDate and time:17/09/2020 14:55






Figure 6.30c Viewpoint 10: B7045, west of Kirkmichael Knockcronal



 OS reference:
 233558 E 608730 N

 Eye level:
 69.9 mAOD
 Eye level:200000 LEye level:69.9 mACDirection of view:248°Nearest turbine:9560 m

Horizontal field of view: 90° (cylindrical projection) Principal distance: Paper size: Correct printed image size: 820 x 130 mm

522 mm 841 x 297 mm (half A1)

Camera:Canon EOS 5DLens:Canon EF 50mm f/1.4Camera height:1.5 mDate and time:17/09/2020 14:55

Figure 6.30d Viewpoint 10: B7045, west of Kirkmichael Knockcronal

Wireline drawing

 OS reference:
 233558 E 608730 N

 Eye level:
 69.9 mAOD

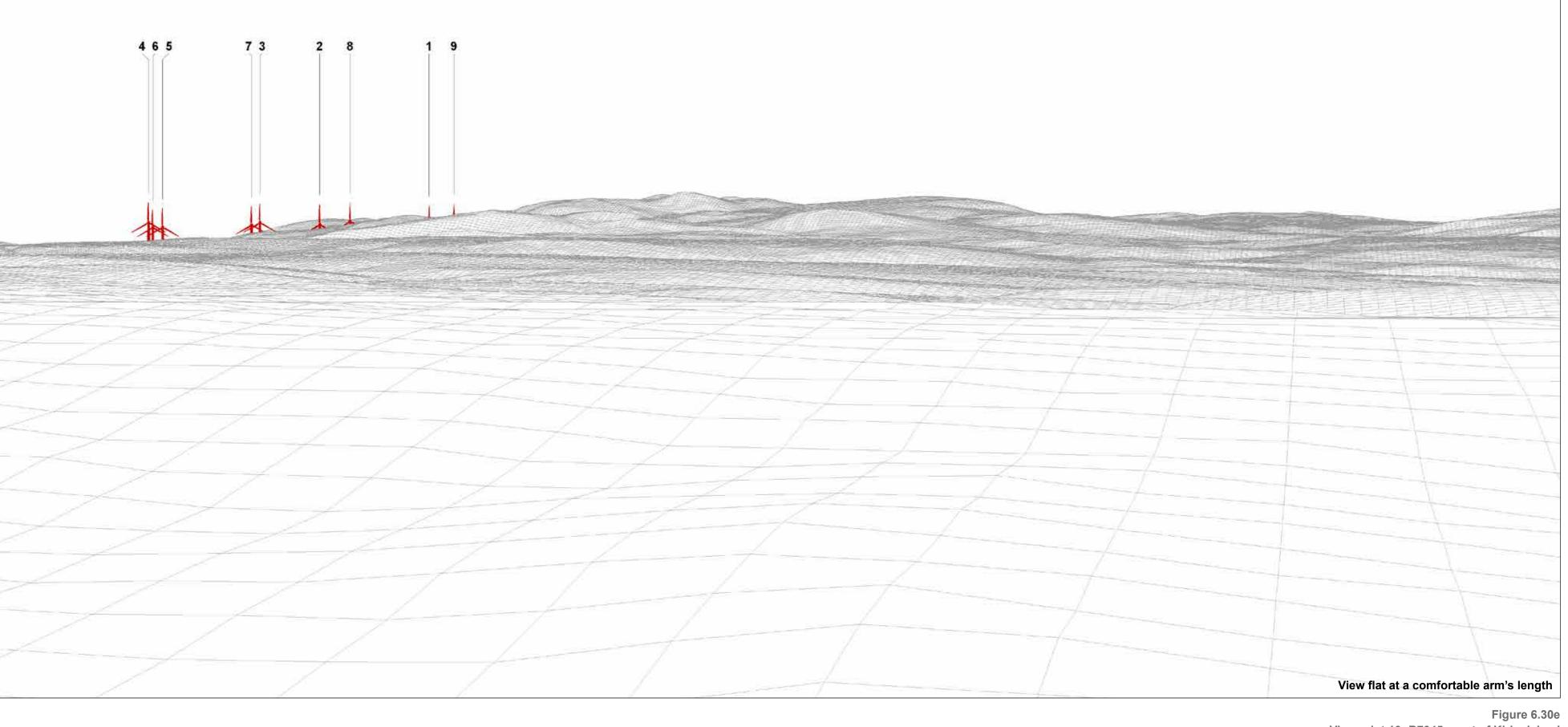
 Direction of view:
 158°

 Nearest turbine:
 9560 m

Paper size:

Horizontal field of view: 53.5° (planar projection) 812.5 mm 841 x 297 mm (half A1) Principal distance: Correct printed image size: 820 x 260 mm

Camera:Canon EOS 5DLens:Canon EF 50mm f/1.4Camera height:1.5 m Date and time: 17/09/2020 14:55



Viewpoint 10: B7045, west of Kirkmichael

© Crown copyright, All rights reserved (2021). Licence number 0100031673



 OS reference:
 233558 E 608730 N

 Eye level:
 69.9 mAOD

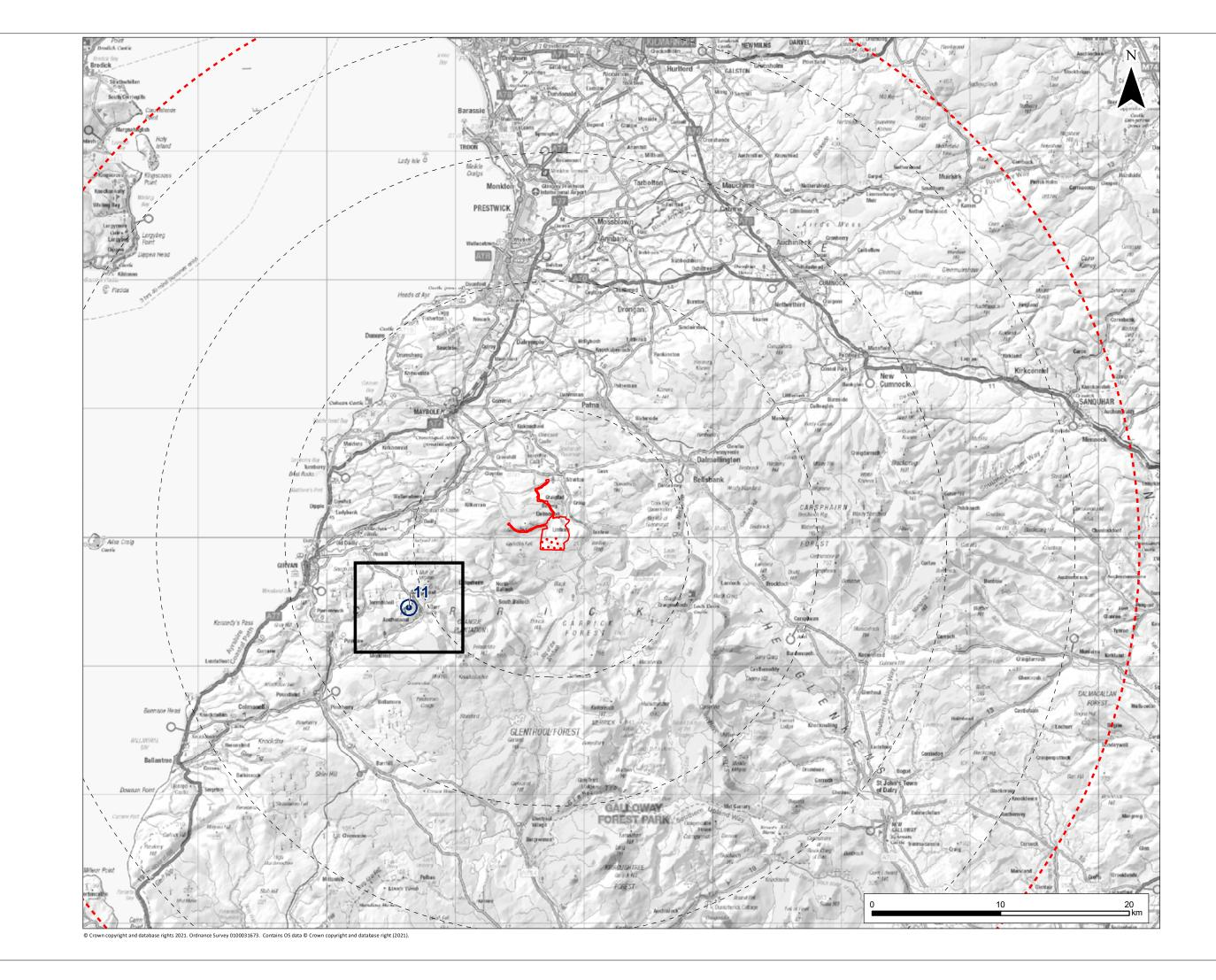
 Direction of view:
 158°

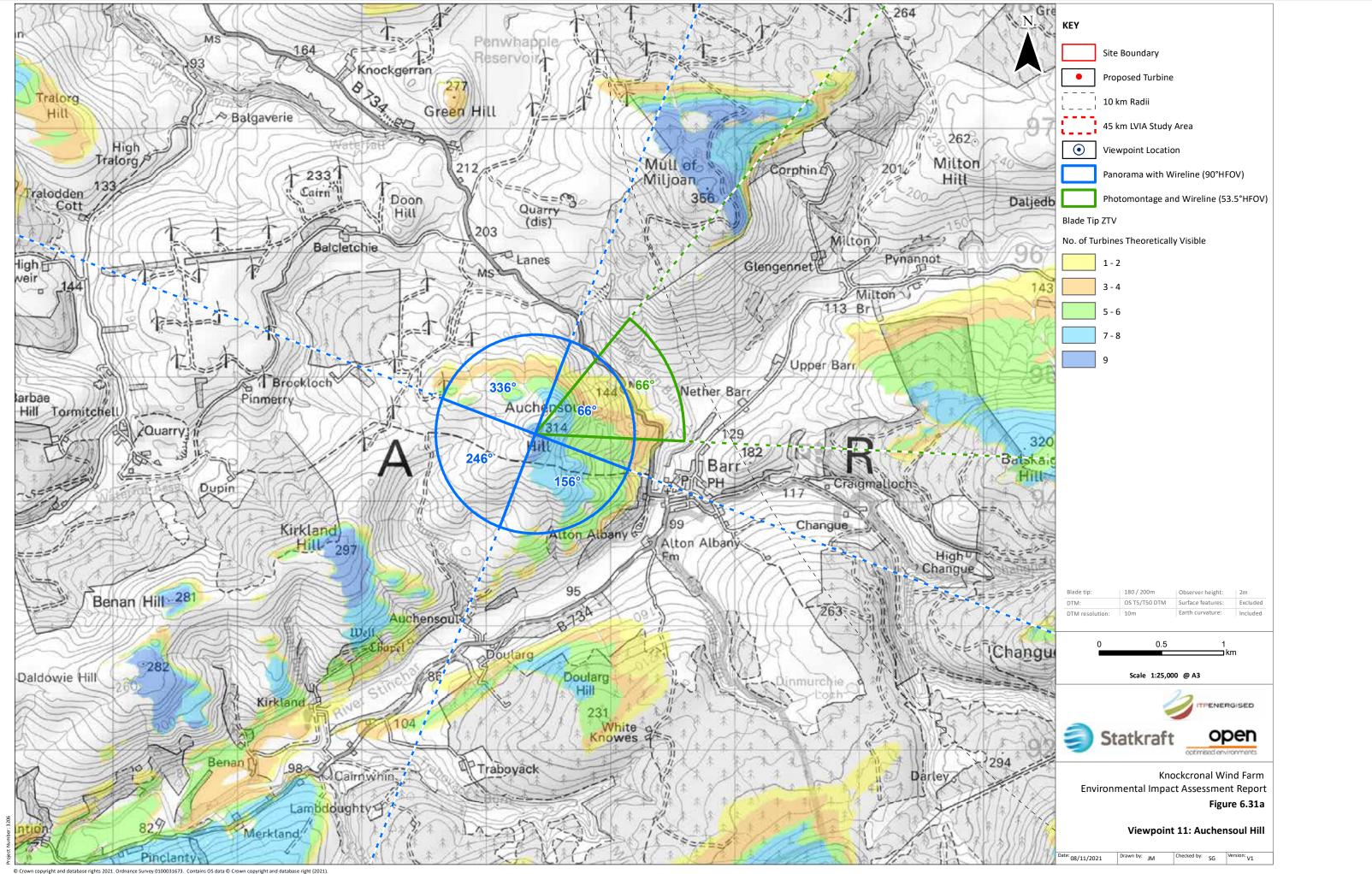
 Nearest turbine:
 9560 m

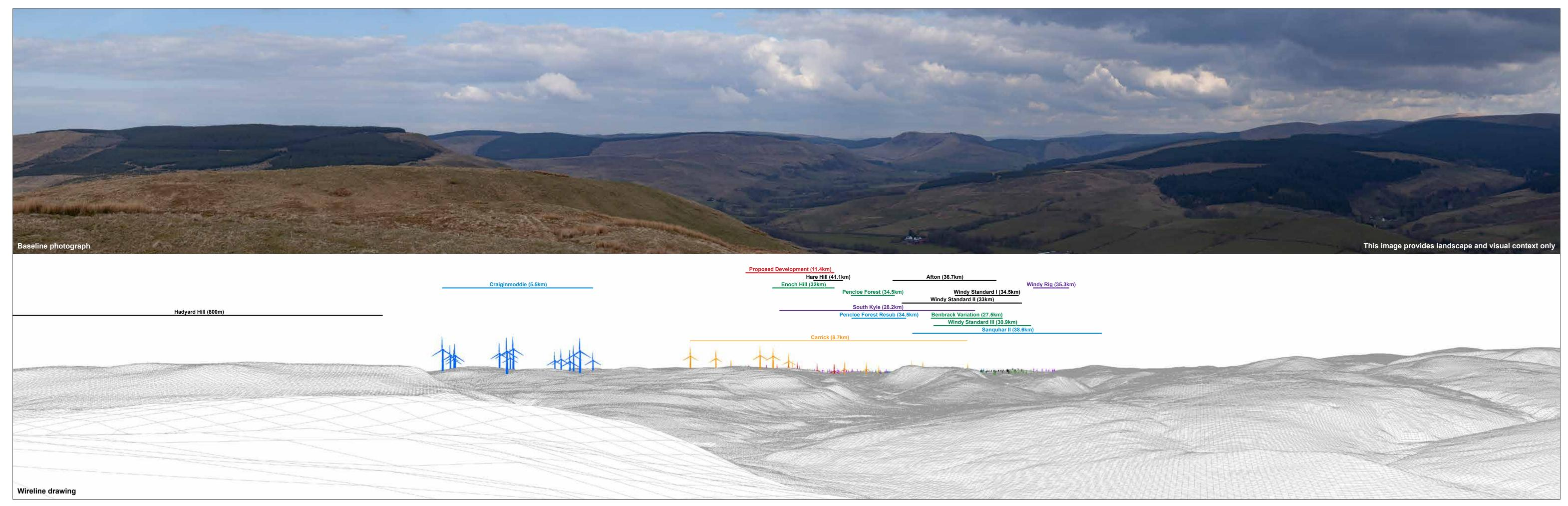
Horizontal field of view:53.5° (planar projection)Principal distance:812.5 mmPaper size:841 x 297 mm (half A1) Correct printed image size: 820 x 260 mm

Camera:Canon EOS 5DLens:Canon EF 50mm f/1.4Camera height:1.5 mDate and time:17/09/2020 14:55

Figure 6.30f Viewpoint 10: B7045, west of Kirkmichael Knockcronal © Crown copyright, All rights reserved (2021). Licence number 0100031673







OS reference: 226394 E 594542 N Eye level: 314.5 mAOD Direction of view: 66° Nearest turbine: 11405 m

Horizontal field of view: 90° (cylindrical projection) Principal distance: Paper size: Correct printed image size: 820 x 130 mm

522 mm 841 x 297 mm (half A1)

Canon EOS 5D Canon EF 50mm f/1.4 Camera: Lens: Camera height: 1.5 m Date and time: 15/04/2021 15:15

Figure 6.31b Viewpoint 11: Auchensoul Hill Knockcronal © Crown copyright, All rights reserved (2021). Licence number 0100031673



OS reference: 226394 E 594542 N Eye level: 314.5 mAOD **Direction of view:** 156° **Nearest turbine:** 11405 m

Horizontal field of view: Principal distance: Paper size: Correct printed image size: 820 x 130 mm

90° (cylindrical projection) 522 mm 841 x 297 mm (half A1)

Canon EOS 5D Camera: Canon EF 50mm f/1.4 Lens: Camera height: 1.5 m Date and time: 15/04/2021 15:15

Figure 6.31c Viewpoint 11: Auchensoul Hill Knockcronal © Crown copyright, All rights reserved (2021). Licence number 0100031673



 OS reference:
 226394 E 594542 N

 Eye level:
 314.5 mAOD

 Direction of view:
 246°

 Nearest turbine:
 11405 m

Horizontal field of view:90° (cylindrical projection)Principal distance:522 mm Paper size: Correct printed image size: 820 x 130 mm

522 mm 841 x 297 mm (half A1)

Camera:Canon EOS 5DLens:Canon EF 50mm f/1.4Camera height:1.5 mDate and time:15/04/2021 15:15

Figure 6.31d Viewpoint 11: Auchensoul Hill Knockcronal © Crown copyright, All rights reserved (2021). Licence number 0100031673



OS reference: 226394 E 594542 N Eye level:314.5 mA0Direction of view:336°Nearest turbine:11405 m 314.5 mAOD

Horizontal field of view: 90° (cylindrical projection) Principal distance: Paper size: Correct printed image size: 820 x 130 mm

522 mm 841 x 297 mm (half A1)

Camera:Canon EOS 5DLens:Canon EF 50mm f/1.4Camera height:1.5 mDate and time:15/04/2021 15:15

Figure 6.31e Viewpoint 11: Auchensoul Hill Knockcronal © Crown copyright, All rights reserved (2021). Licence number 0100031673

Wireline drawing

 OS reference:
 226394 E 594542 N

 Eye level:
 313.5 mAOD

 Direction of view:
 66°

 Nearest turbine:
 11405 m

State of the second

Horizontal field of view: 53.5° (planar projection) Principal distance: Paper size: Correct printed image size: 820 x 260 mm

Street of the second

812.5 mm 841 x 297 mm (half A1)

Camera:Canon EOS 5DLens:Canon EF 50mm f/1.4Camera height:1.5 m Date and time: 15/04/2021 15:15

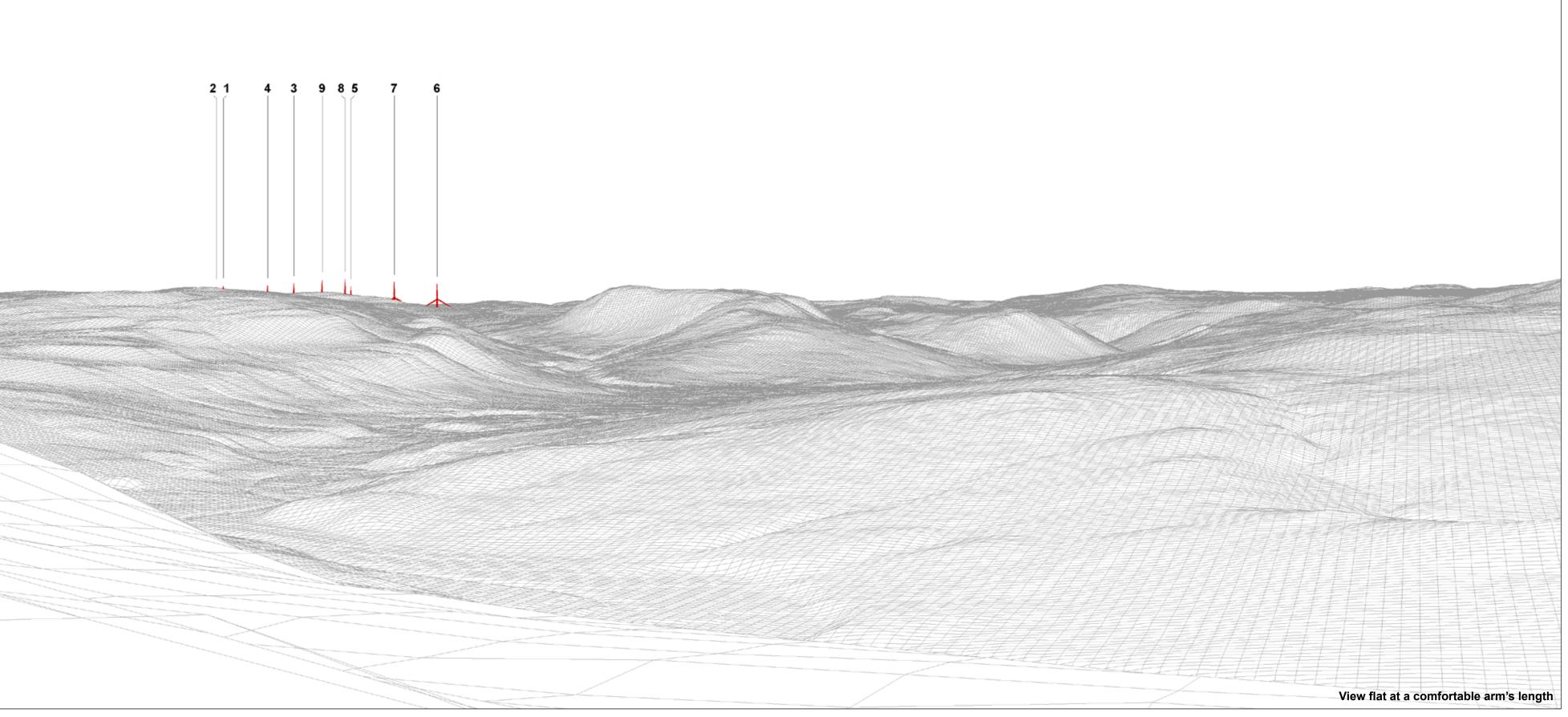


Figure 6.31f Viewpoint 11: Auchensoul Hill Knockcronal © Crown copyright, All rights reserved (2021). Licence number 0100031673



 OS reference:
 226394 E 594542 N

 Eye level:
 313.5 mAOD

 Direction of view:
 66°

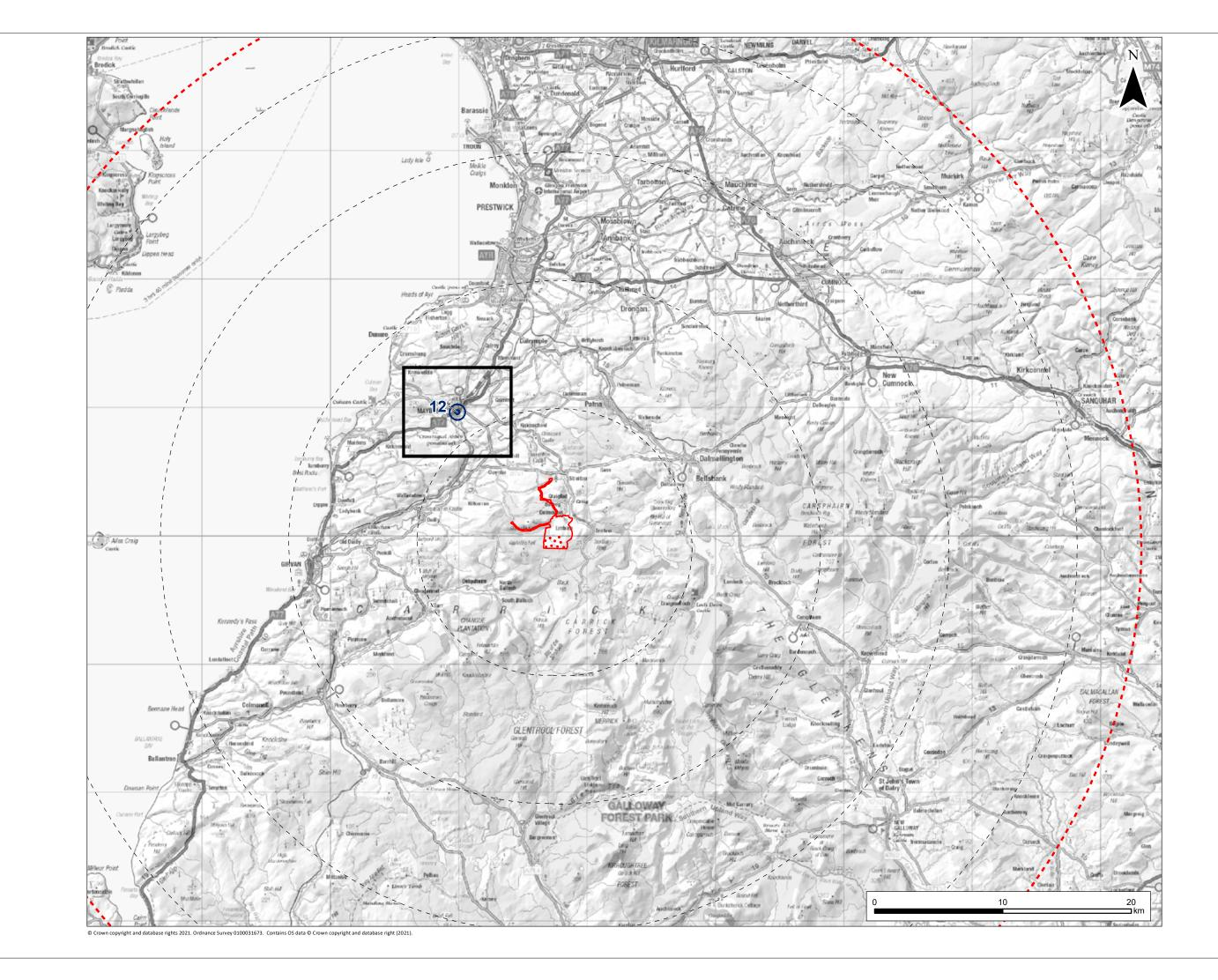
 Nearest turbine:
 11405 m

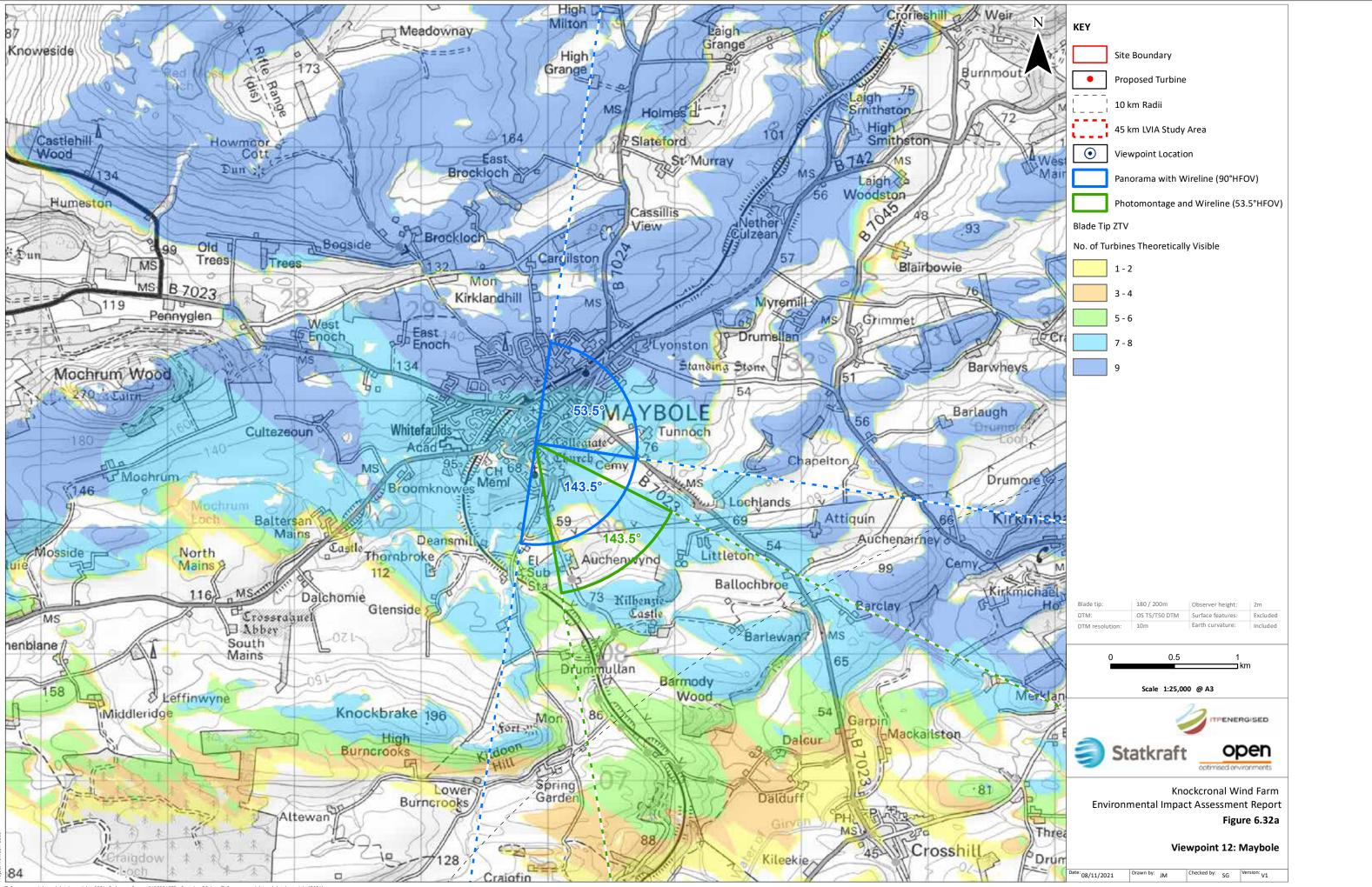
Horizontal field of view:53.5° (planar projection)Principal distance:812.5 mmPaper size:841 x 297 mm (half A1) Correct printed image size: 820 x 260 mm

Camera:Canon EOS 5DLens:Canon EF 50mm f/1.4Camera height:1.5 mDate and time:15/04/2021 15:15


View flat at a comfortable arm's length

Figure 6.31g Viewpoint 11: Auchensoul Hill Knockcronal © Crown copyright, All rights reserved (2021). Licence number 0100031673





© Crown copyright and database rights 2021. Ordnance Survey 0100031673. Contains OS data © Crown copyright and database right (2021)



Eye level: 77.2 mAOD **Direction of view:** 53.5° Nearest turbine: 12142 m

Principal distance: Paper size: Correct printed image size: 820 x 130 mm

522 mm 841 x 297 mm (half A1)

Canon EOS 5D Canon EF 50mm f/1.4 Lens: Camera height: 1.5 m Date and time: 17/09/2020 14:20

Viewpoint 12: Maybole Knockcronal © Crown copyright, All rights reserved (2021). Licence number 0100031673


			and a second second	
	A second se			
Baseline photograph				
South Kyle (24.1km)	Benbrack Variation (24.5km)	Dersalloch (11.9km)		
Sanquhar II (33.8km)				
A AL AL AL AL	<u></u>	* 1 * * * * * * *		
Wireline drawing				

OS reference: 229905 E 609666 N Eye level: 77.2 mAOD Direction of view: 143.5° Nearest turbine: 12142 m

Horizontal field of view: 90° (cylindrical projection) Principal distance: Paper size: Correct printed image size: 820 x 130 mm

522 mm 841 x 297 mm (half A1)

Camera:Canon EOS 5DLens:Canon EF 50mm f/1.4Camera height:1.5 mDate and time:17/09/2020 14:20






Figure 6.32c Viewpoint 12: Maybole Knockcronal © Crown copyright, All rights reserved (2021). Licence number 0100031673

	and the more than	
Wireline drawing		

Lens: Canon EF 50mm f/1.4 Camera height: 1.5 m

Date and time: 17/09/2020 14:20

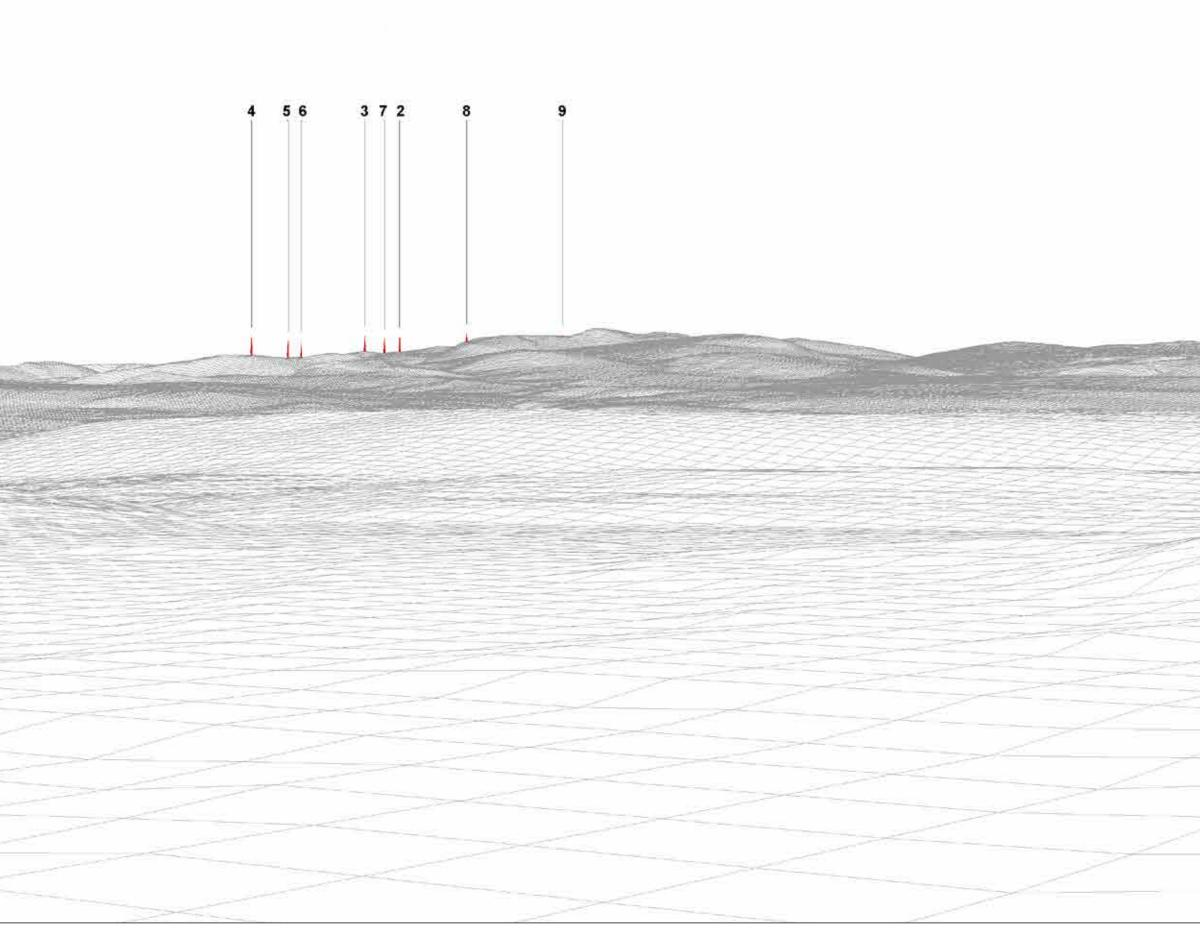
 OS reference:
 229905 E 609

 Eye level:
 77.2 mAOD

 Direction of view:
 143.5°

 Nearest turbine:
 12142 m

Horizontal field of view:53.5° (planar projection)Principal distance:812.5 mmPaper size:841 x 297 mm (half A1)Correct printed image size:820 x 260 mm



View flat at a comfortable arm's length

Figure 6.32d Viewpoint 12: Maybole Knockcronal



 OS reference:
 229905 E 609666 N


 Eye level:
 77.2 mAOD
 Eye level:77.2 mAODDirection of view:143.5°Nearest turbine:12142 m

Horizontal field of view:53.5° (planar projection)Principal distance:812.5 mmPaper size:841 x 297 mm (half A1) Correct printed image size: 820 x 260 mm

Camera:Canon EOS 5DLens:Canon EF 50mm f/1.4Camera height:1.5 mDate and time:17/09/2020 14:20

View flat at a comfortable arm's length

Figure 6.32f Viewpoint 12: Maybole Knockcronal © Crown copyright, All rights reserved (2021). Licence number 0100031673



OS reference: Eye level: 77.2 mAOD **Direction of view:** 143.5° Nearest turbine: 12139 m

229911 E 609666 N

Horizontal field of view: 53.5° (planar projection) Principal distance: Paper size: Correct printed image size: 820 x 260 mm

812.5 mm 841 x 297 mm (half A1)

Canon EOS 5D Camera: Lens: Canon EF 50mm f/1.4 Camera height: 1.5 m Date and time: 15/04/2020 20:10

Figure 6.32g Viewpoint 12: Maybole (night time view) Knockcronal © Crown copyright, All rights reserved (2021). Licence number 0100031673

Photomontage: 2000 Candela lighting - Proposed Development (Proposed Reduced Aviation Lighting Scheme)

OS reference: Eye level: 77.2 mAOD **Direction of view:** 143.5° Nearest turbine: 12139 m

229911 E 609666 N

Horizontal field of view: 53.5° (planar projection) Principal distance: Paper size: Correct printed image size: 820 x 260 mm

812.5 mm 841 x 297 mm (half A1)

Canon EOS 5D Camera: Lens: Canon EF 50mm f/1.4 Camera height: 1.5 m Date and time: 15/04/2020 20:10





Figure 6.32h Viewpoint 12: Maybole (night time view) Knockcronal © Crown copyright, All rights reserved (2021). Licence number 0100031673



OS reference: Eye level: **Direction of view:** 143.5° Nearest turbine: 12139 m


229911 E 609666 N 77.2 mAOD

Horizontal field of view: 53.5° (planar projection) Principal distance: Paper size: Correct printed image size: 820 x 260 mm

812.5 mm 841 x 297 mm (half A1)

Canon EOS 5D Camera: Lens: Canon EF 50mm f/1.4 Camera height: 1.5 m Date and time: 15/04/2020 20:10

Figure 6.32i Viewpoint 12: Maybole (night time view) Knockcronal © Crown copyright, All rights reserved (2021). Licence number 0100031673



OS reference: Eye level: **Direction of view:** 143.5° Nearest turbine: 12139 m

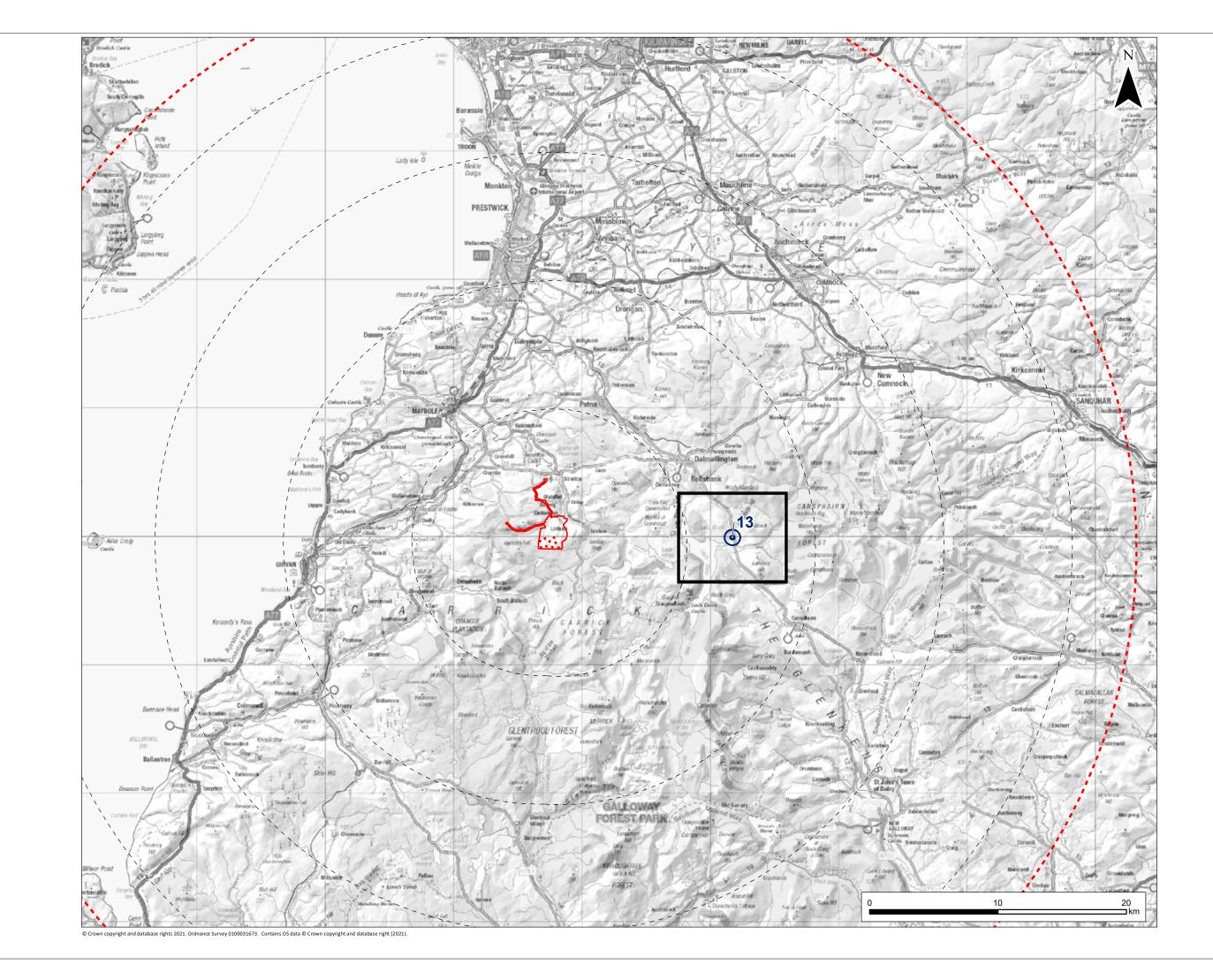
229911 E 609666 N 77.2 mAOD

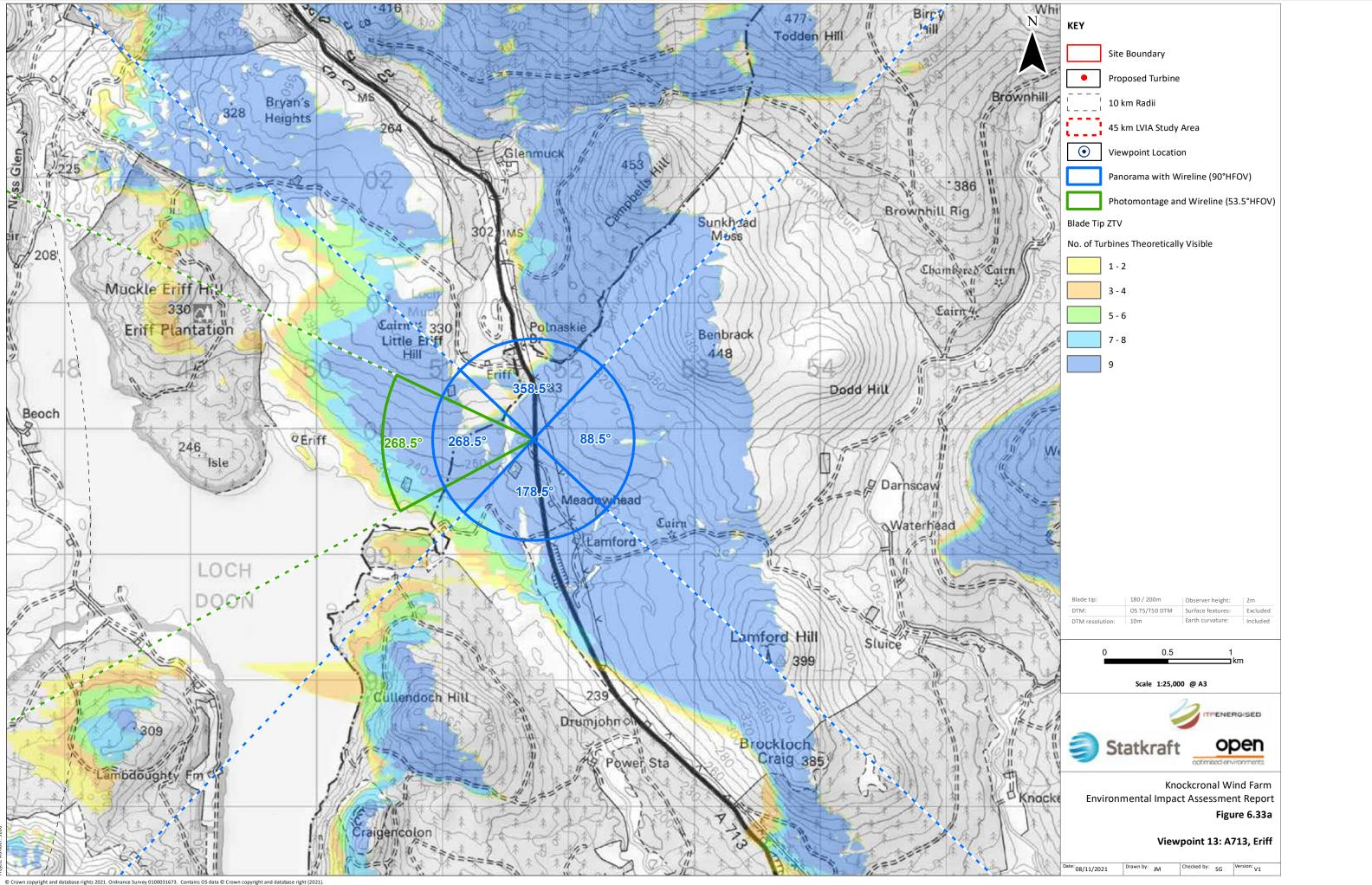
Horizontal field of view: 53.5° (planar projection) Principal distance: Paper size: Correct printed image size: 820 x 260 mm

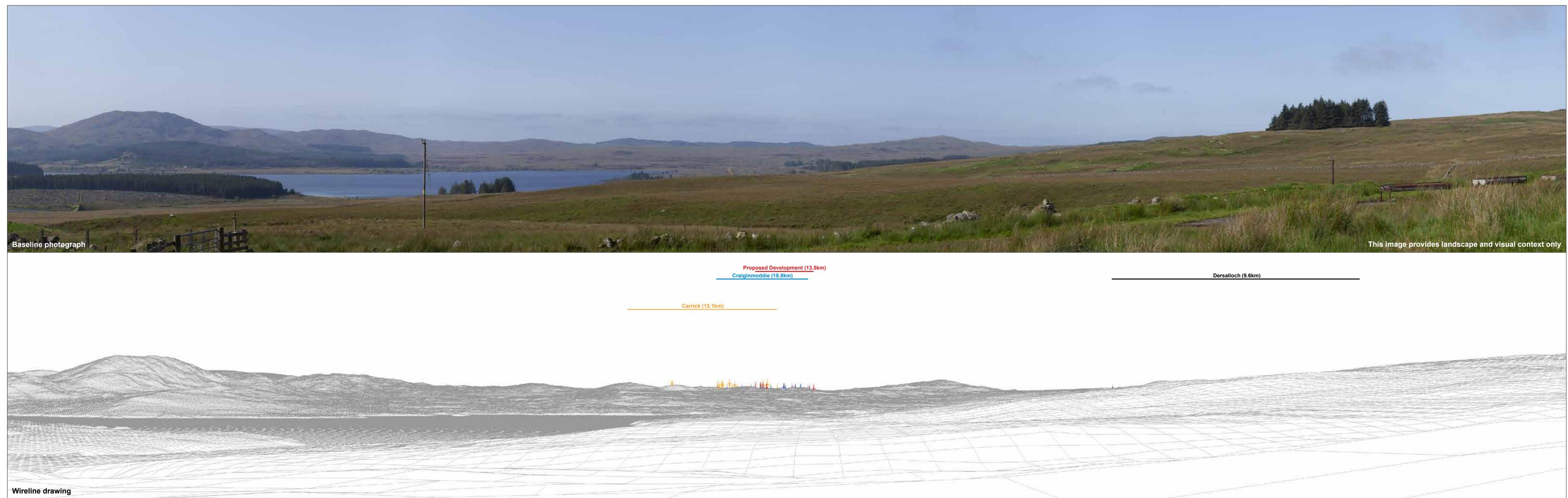
812.5 mm 841 x 297 mm (half A1)

Canon EOS 5D Camera: Lens: Canon EF 50mm f/1.4 Camera height: 1.5 m Date and time: 15/04/2020 20:10

Figure 6.32j Viewpoint 12: Maybole (night time view) Knockcronal © Crown copyright, All rights reserved (2021). Licence number 0100031673







OS reference: 251721 E 599914 N Eye level: 276.9 mAOD Direction of view: 268.5° Nearest turbine: 13542 m

Horizontal field of view: 90° (cylindrical projection) Principal distance: Paper size: Correct printed image size: 820 x 130 mm

522 mm 841 x 297 mm (half A1)

Camera:Canon EOS 5DLens:Canon EF 50mm f/1.4Camera height:1.5 m Date and time: 17/09/2020 11:35

Figure 6.33b Viewpoint 13: A713, Eriff Knockcronal © Crown copyright, All rights reserved (2021). Licence number 0100031673



 OS reference:
 251721 E 599914 N


 Eye level:
 276.9 mAOD
 Direction of view: 358.5° **Nearest turbine:** 13542 m

Horizontal field of view:90° (cylindrical projection)Principal distance:522 mm Paper size: Correct printed image size: 820 x 130 mm

522 mm 841 x 297 mm (half A1)

Camera:Canon EOS 5DLens:Canon EF 50mm f/1.4Camera height:1.5 mDate and time:17/09/2020 11:35

Figure 6.33c Viewpoint 13: A713, Eriff Knockcronal © Crown copyright, All rights reserved (2021). Licence number 0100031673



Eye level:276.9 mACDirection of view:88.5°Nearest turbine:13542 m 276.9 mAOD Paper size: Correct printed image size: 820 x 130 mm

522 mm 841 x 297 mm (half A1)

Camera:Canon EOS 5DLens:Canon EF 50mm f/1.4Camera height:1.5 m Date and time: 17/09/2020 11:35

Figure 6.33d Viewpoint 13: A713, Eriff Knockcronal © Crown copyright, All rights reserved (2021). Licence number 0100031673



 OS reference:
 251721 E 599914 N

 Eye level:
 276.9 mAOD
 Eye level:276.9 mACDirection of view:178.5°Nearest turbine:13542 m

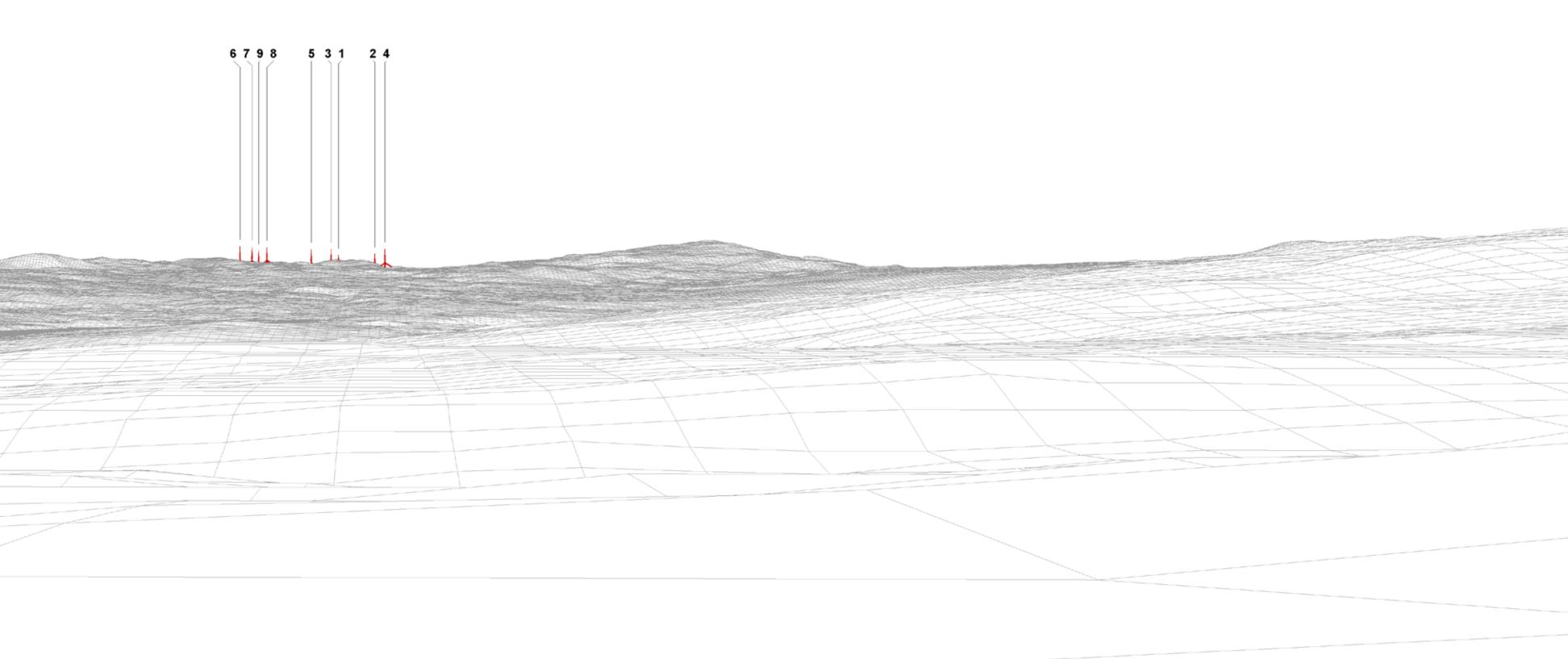
Horizontal field of view: Principal distance: Paper size: Correct printed image size: 820 x 130 mm

90° (cylindrical projection) 522 mm 841 x 297 mm (half A1)

Camera:Canon EOS 5DLens:Canon EF 50mm f/1.4Camera height:1.5 mDate and time:17/09/2020 11:35

Figure 6.33e Viewpoint 13: A713, Eriff Knockcronal © Crown copyright, All rights reserved (2021). Licence number 0100031673

Wireline drawing	53.5° (planar projection) 812.5 mm	Canon EOS 5D	
			_
		 2255-226-226-226-226-226-226-226-226-226	attan a



View flat at a comfortable arm's length

Figure 6.33f Viewpoint 13: A713, Eriff Knockcronal



 OS reference:
 251721 E 599914 N

 Eye level:
 276.9 mAOD

 Direction of view:
 268.5°

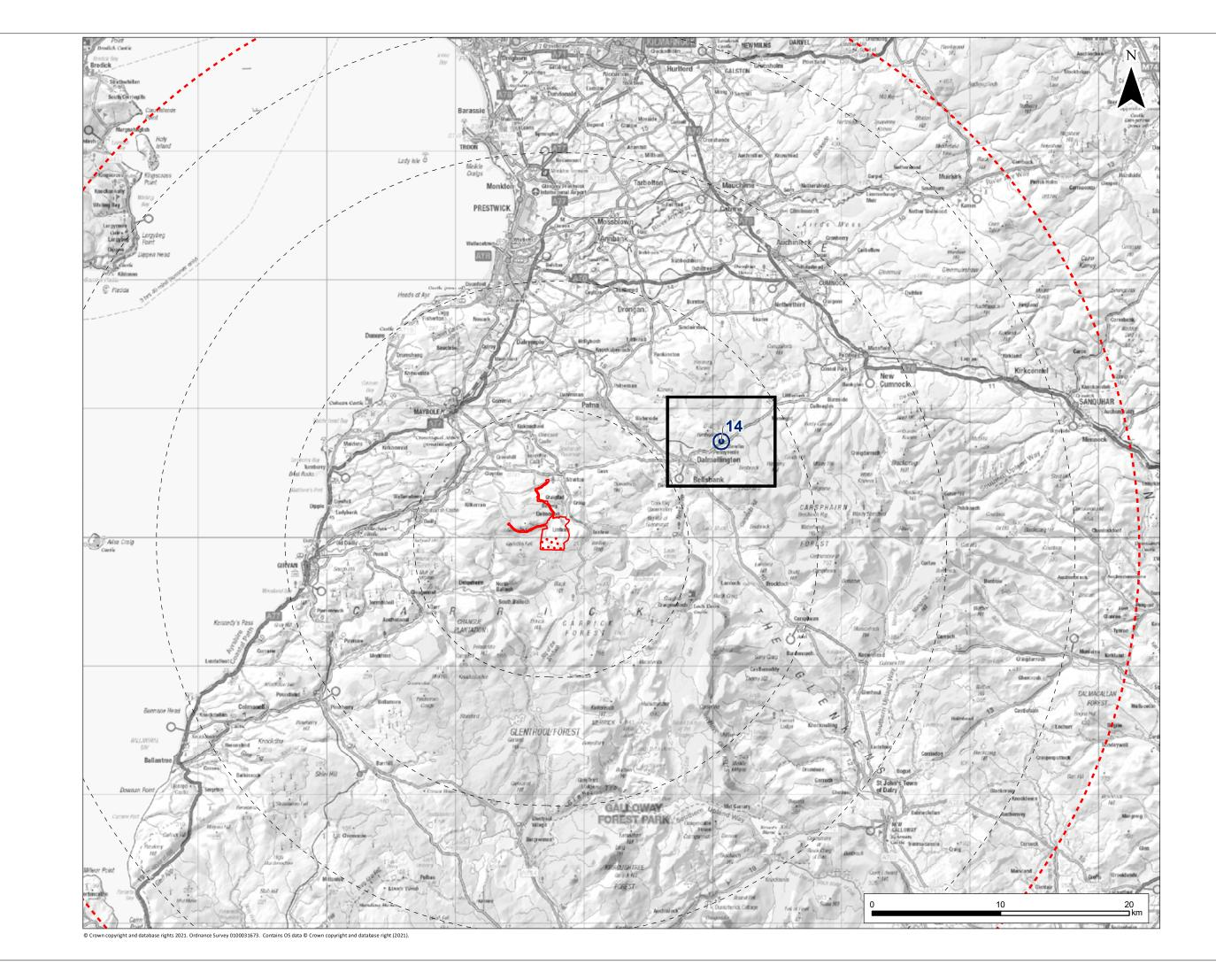
 Nearest turbine:
 13542 m

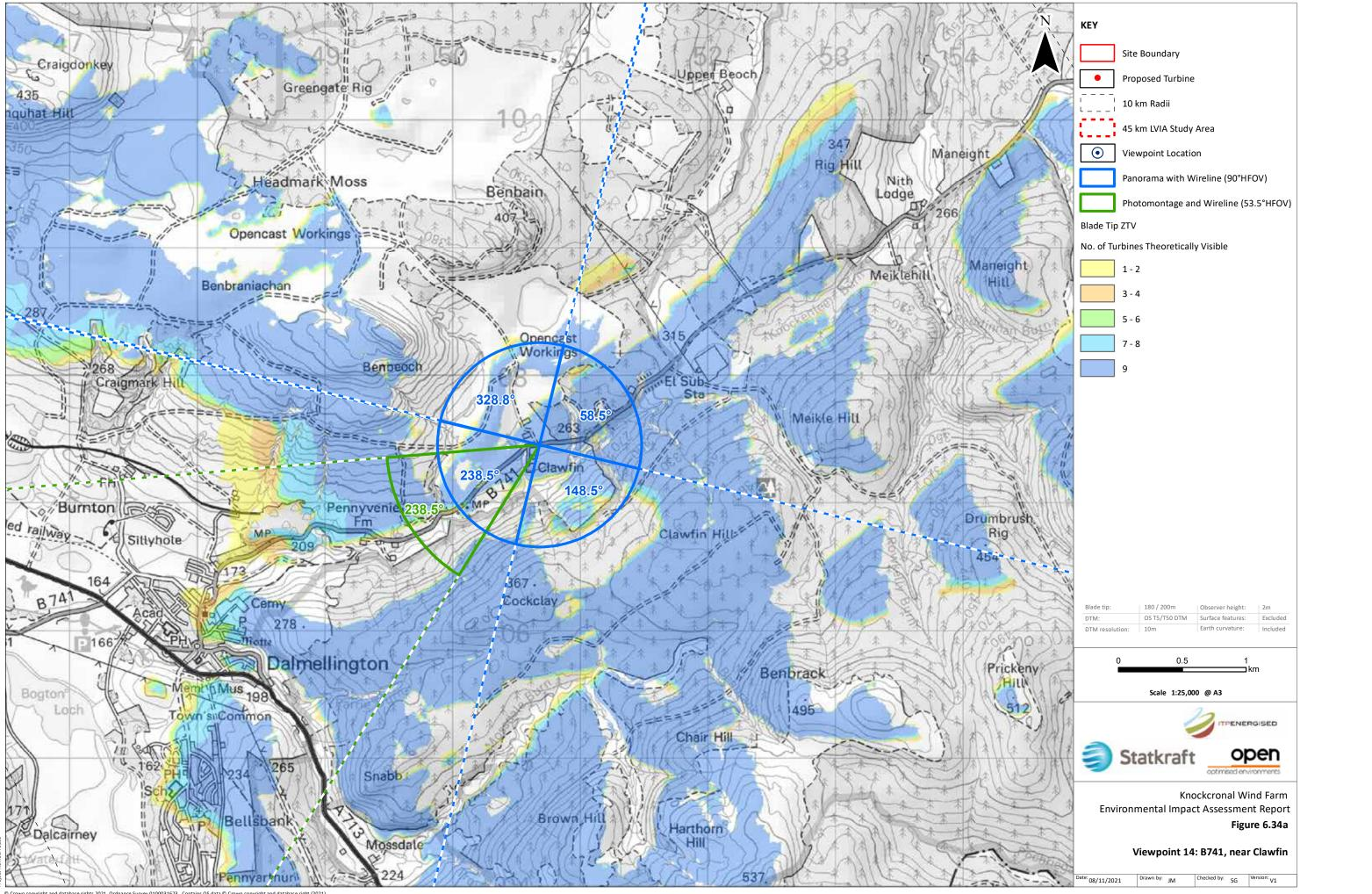
Horizontal field of view: 53.5° (planar projection) Principal distance: Paper size: Correct printed image size: 820 x 260 mm

812.5 mm 841 x 297 mm (half A1)

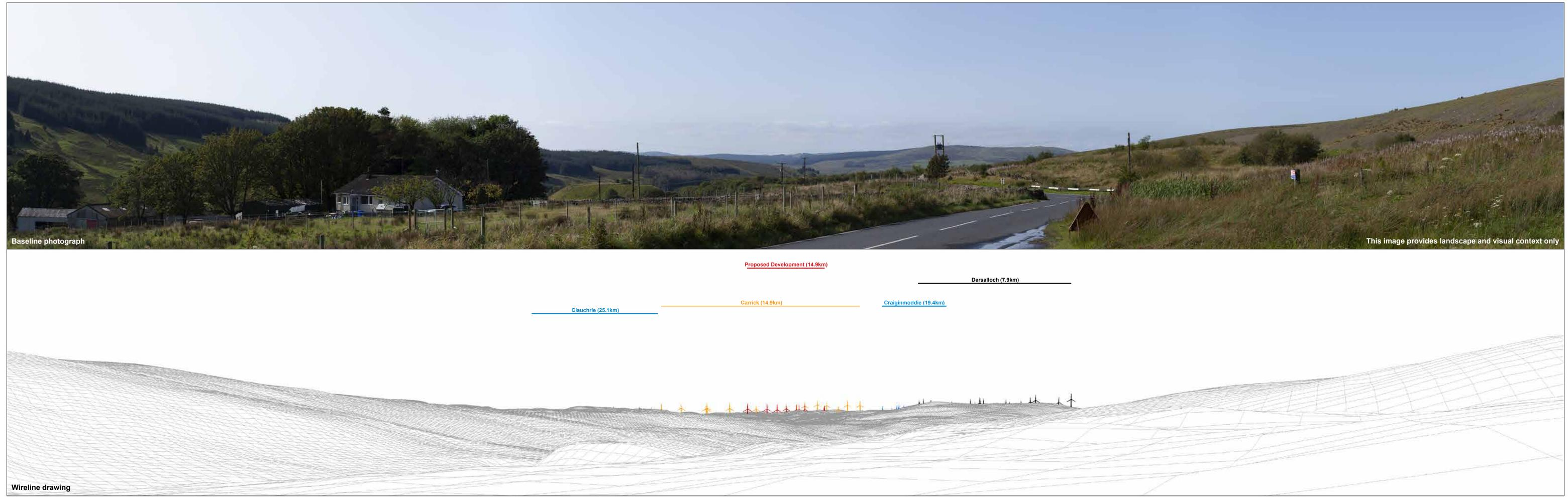
Camera:Canon EOS 5DLens:Canon EF 50mm f/1.4Camera height:1.5 mDate and time:17/09/2020 11:35

Figure 6.33g Viewpoint 13: A713, Eriff Knockcronal © Crown copyright, All rights reserved (2021). Licence number 0100031673





© Crown copyright and database rights 2021. Ordnance Survey 0100031673. Contains OS data © Crown copyright and database right (2021).



OS reference: 250682 E 607455 N Eye level: Direction of view: 238.5° Nearest turbine: 14889 m


269.6 mAOD

Horizontal field of view: 90° (cylindrical projection) Principal distance: Paper size: Correct printed image size: 820 x 130 mm

522 mm 841 x 297 mm (half A1)

Canon EOS 5D Camera: Canon EF 50mm f/1.4 Lens: Camera height: 1.5 m Date and time: 17/09/2020 12:10

Figure 6.34b Viewpoint 14: B741, near Clawfin Knockcronal © Crown copyright, All rights reserved (2021). Licence number 0100031673



 OS reference:
 250682 E 607455 N

 Eye level:
 269.6 mAOD

 Direction of view:
 328.8°

 Nearest turbine:
 14889 m

Horizontal field of view:90° (cylindrical projection)Principal distance:522 mmPaper size:841 x 297 mm (half A1)Correct printed image size:820 x 130 mm

Camera:Canon EOS 5DLens:Canon EF 50mm f/1.4Camera height:1.5 mDate and time:17/09/2020 12:10

Figure 6.34c Viewpoint 14: B741, near Clawfin Knockcronal © Crown copyright, All rights reserved (2021). Licence number 0100031673



 OS reference:
 250682 E 607455 N

 Eye level:
 269.6 mAOD

 Direction of view:
 58.5°


 Nearest turbine:
 14889 m

Horizontal field of view: 90° (cylindrical projection) Principal distance: Paper size: Correct printed image size: 820 x 130 mm

522 mm 841 x 297 mm (half A1)

Camera:Canon EOS 5DLens:Canon EF 50mm f/1.4Camera height:1.5 mDate and time:17/09/2020 12:10

Figure 6.34d Viewpoint 14: B741, near Clawfin Knockcronal © Crown copyright, All rights reserved (2021). Licence number 0100031673



 OS reference:
 250682 E 607455 N

 Eye level:
 269.6 mAOD

 Direction of view:
 148.5°

 Nearest turbine:
 14889 m

Horizontal field of view:90° (cylindrical projection)Principal distance:522 mm Paper size: Correct printed image size: 820 x 130 mm

522 mm 841 x 297 mm (half A1)

Camera:Canon EOS 5DLens:Canon EF 50mm f/1.4Camera height:1.5 mDate and time:17/09/2020 12:10

Figure 6.34e Viewpoint 14: B741, near Clawfin Knockcronal © Crown copyright, All rights reserved (2021). Licence number 0100031673

Wireline drawing OS reference: 250682 E 607455 N	Horizontal field of view:	53.5° (planar projection)	Camera: Canon EO	
			SALATA	4122
			1999 - 1997 -	44.D
		and the second		




Figure 6.34f Viewpoint 14: B741, near Clawfin © Crown copyright, All rights reserved (2021). Licence number 0100031673



 OS reference:
 250682 E 607455 N

 Eye level:
 269.6 mAOD

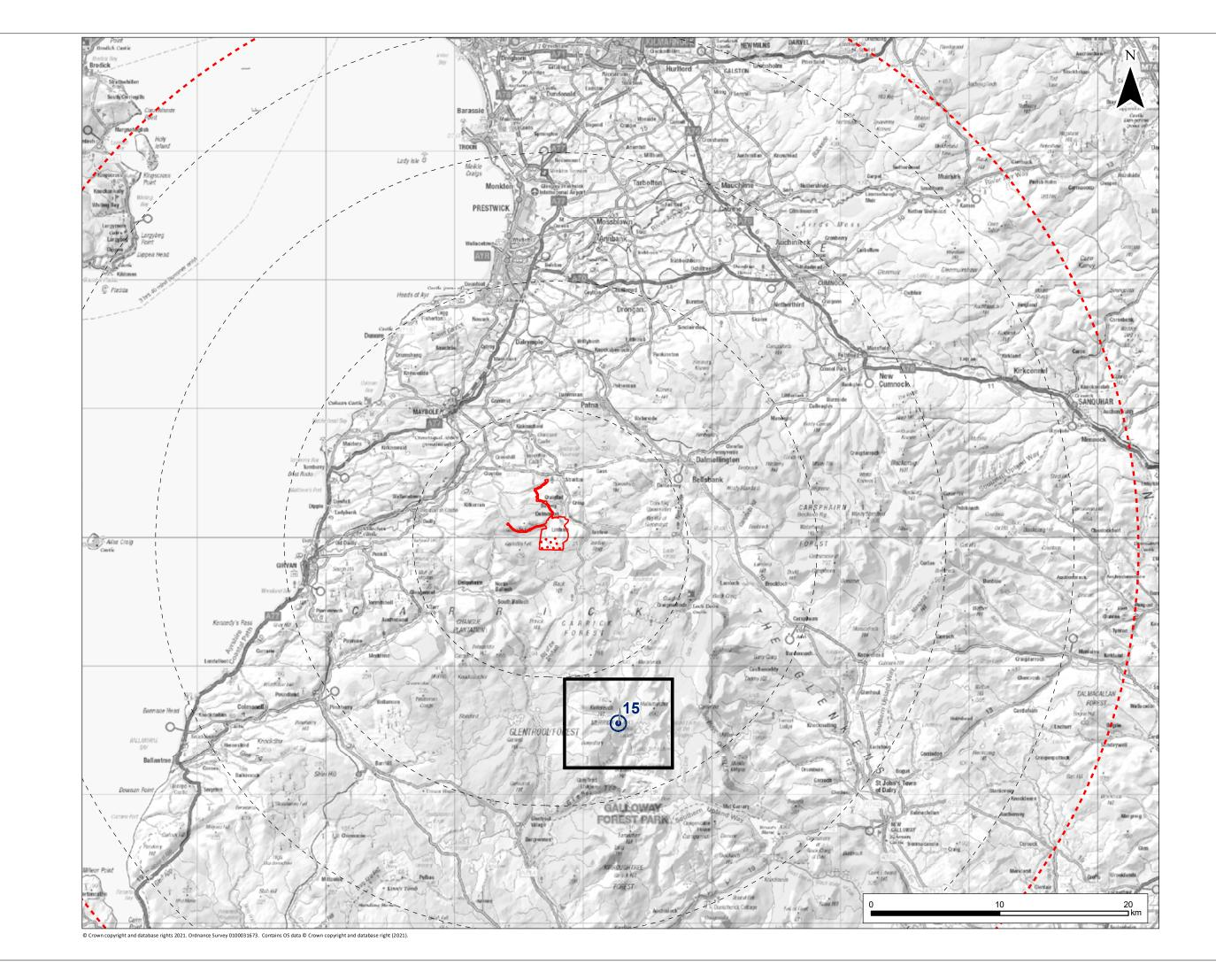
 Direction of view:
 238.5°

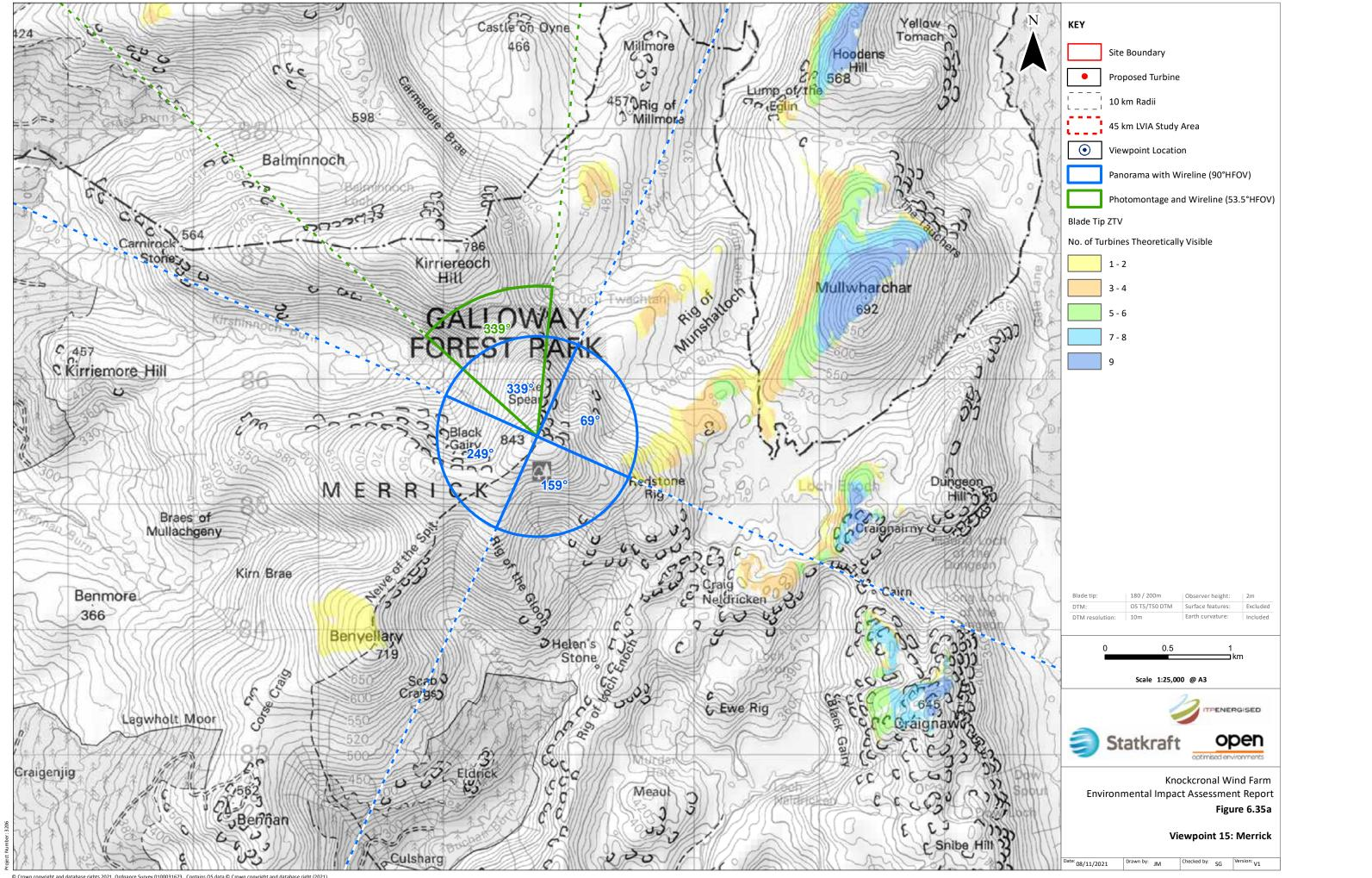
 Nearest turbine:
 14889 m

Horizontal field of view:53.5° (planar projection)Principal distance:812.5 mmPaper size:841 x 297 mm (half A1) Correct printed image size: 820 x 260 mm

Camera:Canon EOS 5DLens:Canon EF 50mm f/1.4Camera height:1.5 mDate and time:17/09/2020 12:10

Figure 6.34g Viewpoint 14: B741, near Clawfin Knockcronal © Crown copyright, All rights reserved (2021). Licence number 0100031673





S data © Crown copyright and database right (202)

Assel Valley (22.9km) Tralorg (23.6km)

Hadyard Hill (18.1km)

North Threave @hapleton Farm (26.8km) Kirk Hill (25.1km) Leffinwyne Farm (27.1km) Craiginmoddie (16.8km)



Wireline drawing

 OS reference:
 237491 E 585542 N

 Eye level:
 845 mAOD

 Direction of view:
 339°
 Nearest turbine: 14330 m


Horizontal field of view:90° (cylindrical projection)Principal distance:522 mmPaper size:841 x 297 mm (half A1) Correct printed image size: 820 x 130 mm

GSK Shewalton (51.4km)

Shewalton Mo<u>ss/ G</u>laxo (51.4km)

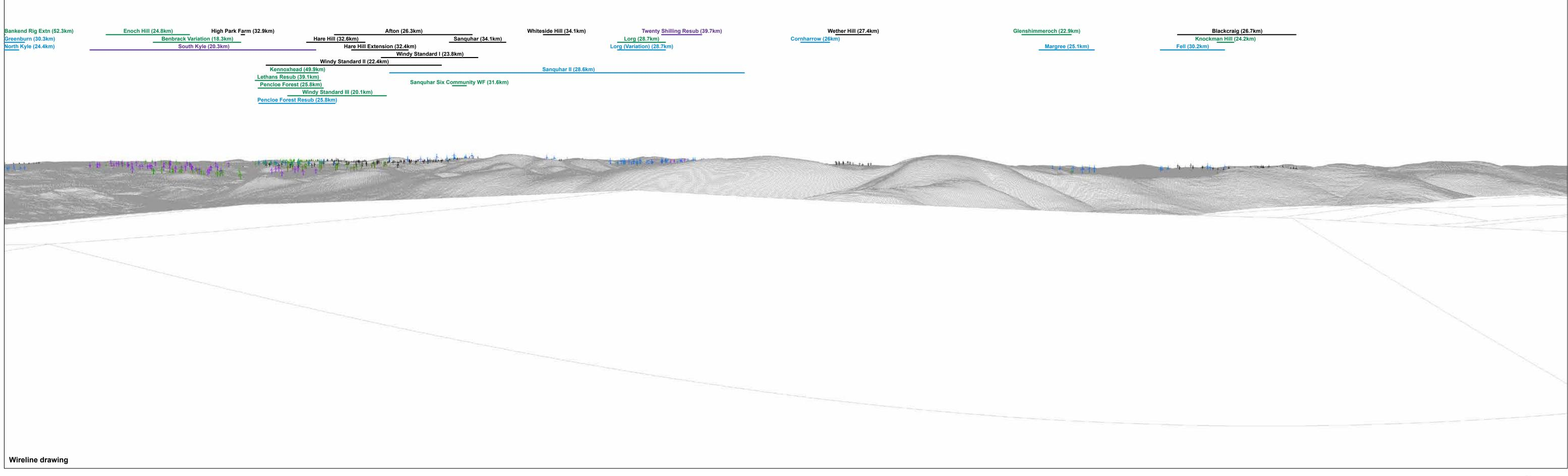
Dersalloch (17.9km)

Carrick (12.7km)



			Crofthead F <u>ar</u> m (42.7	(km)	
		Low Bowh <u>il</u> l (54.9km)	Croitileau P <u>a</u> nn (42.7		Rig Extn (52.3k <u>m)</u>
Knockshin <u>noc</u> h (27.8km)	Bridgehous <u>e</u> Farm (47km)	Whitelee Extn Phase 1 8 Sneddo <u>ns Law (</u> 56.9km) Alton Muirhouse (56km)	& 2 (55.9km)	Overhill (27.5km)	Greenburn (30.3km)
	, 	Polquhairn (28.7km)		North Kyle (24.4km)	
+ <i>↓</i> + <i>↓</i> +		tt - that the star of the start of the start of		an in and and the second se	- 在生物现在。
					Figure 6.35b

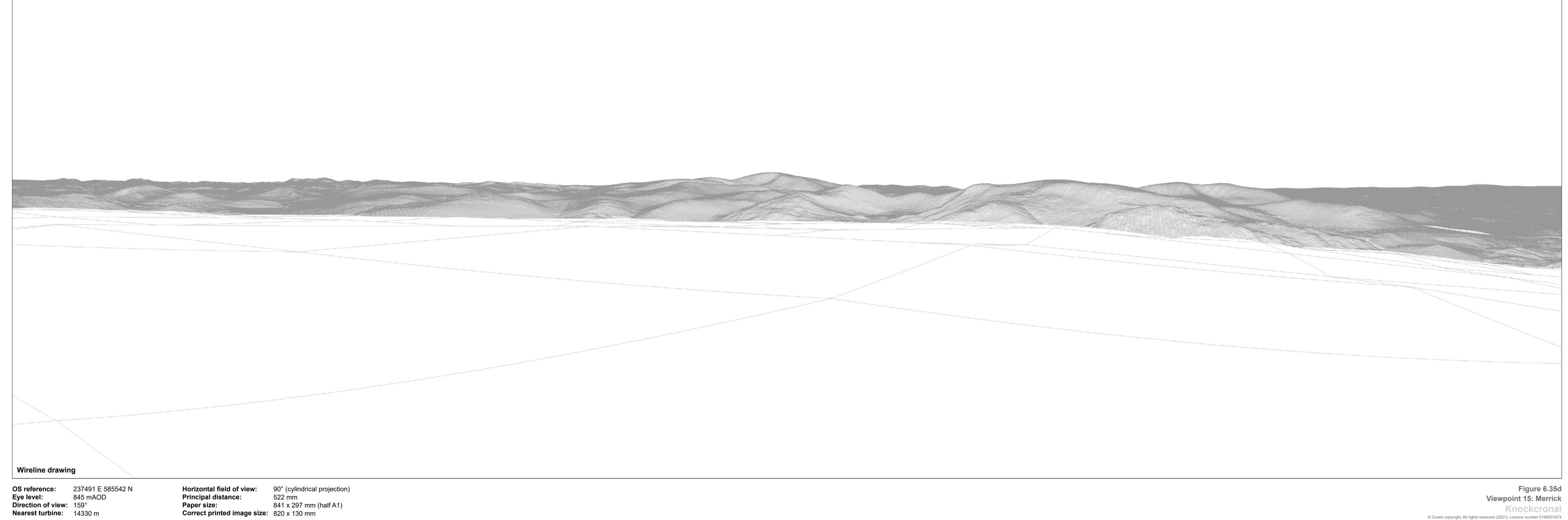
Viewpoint 15: Merrick Knockcronal © Crown copyright, All rights reserved (2021). Licence number 0100031673




OS reference: 237491 E 585542 N Eye level: 845 mAOD **Direction of view:** 69° Nearest turbine: 14330 m

Horizontal field of view: 90° (cylindrical projection) Principal distance: 522 mm 841 x 297 mm (half A1) Paper size: Correct printed image size: 820 x 130 mm

Figure 6.35c Viewpoint 15: Merrick Knockcronal © Crown copyright, All rights reserved (2021). Licence number 0100031673



Knockcronal © Crown copyright, All rights reserved (2021). Licence number 0100031673



Eye level: 845 mAOD Direction of view: 249° Nearest turbine: 14330 m

522 mm 841 x 297 mm (half A1) Principal distance: Paper size: Correct printed image size: 820 x 130 mm

(ilgallioch (19.7km)			Arecleoch (25.1km)	Craigbrae Pinwherry (23.7km)	
	Stranoch 1 (28.2km)	Glen App (35.9km)	Arecleoch Extension (23.3km)	Mark Hill (16.7km)	
		Chirmorie Variation (23.8km)			

Viewpoint 15: Merrick

Knockcronal © Crown copyright, All rights reserved (2021). Licence number 0100031673

Wireline drawing

 OS reference:
 237491 E 585542 N

 Eye level:
 845 mAOD


 Direction of view:
 339°

 Nearest turbine:
 14330 m

- M. C. M. MINT

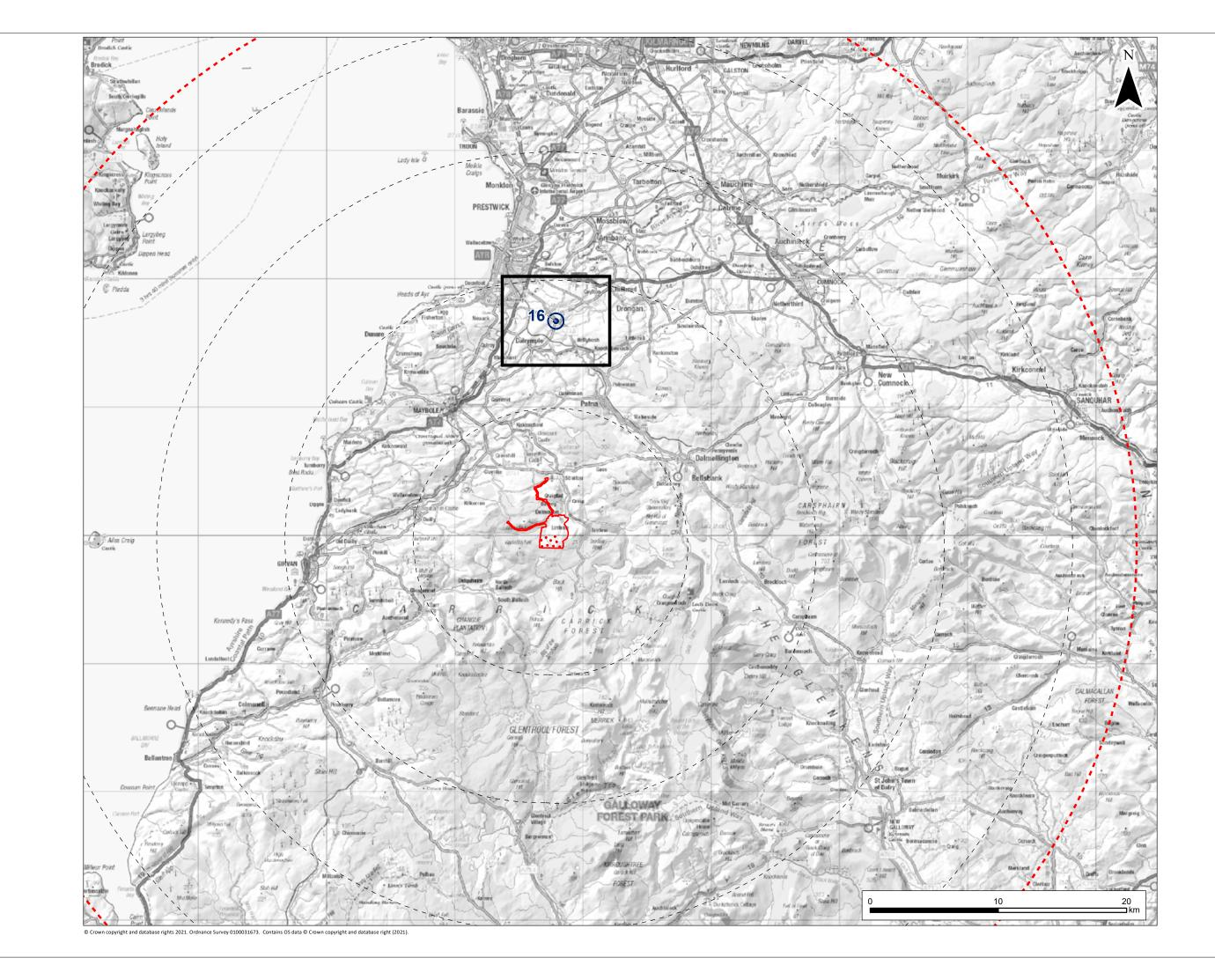
5542 N Hoi Pri Pai Coi

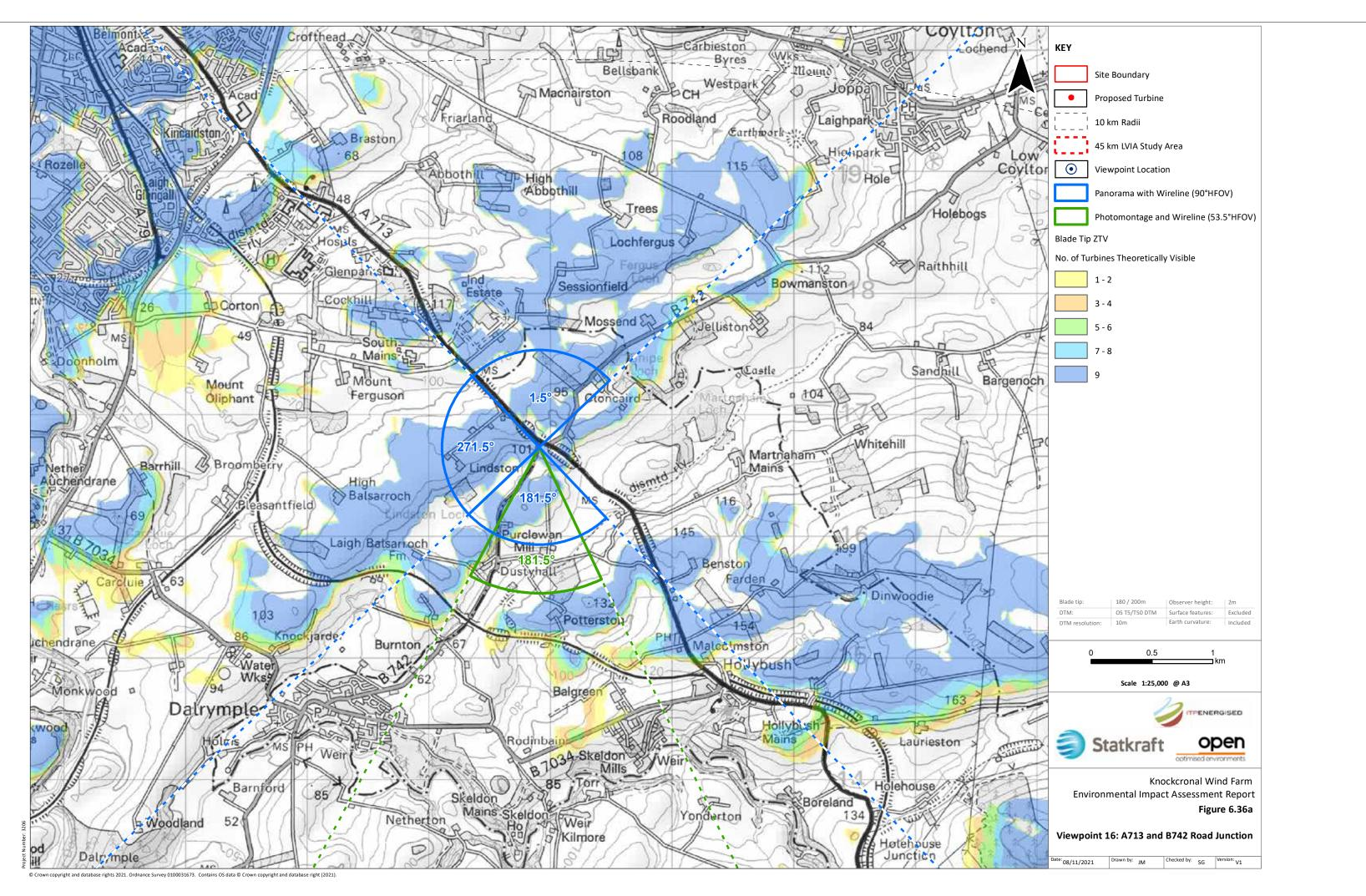
Horizontal field of view:53.5° (planar projection)Principal distance:812.5 mmPaper size:841 x 297 mm (half A1)Correct printed image size:820 x 260 mm




View flat at a comfortable arm's length

Figure 6.35f Viewpoint 15: Merrick Knockcronal








OS reference: 237908 E 616734 N 105.2 mAOD Eye level: Direction of view: 181.5° Nearest turbine: 16810 m

Horizontal field of view: Principal distance: Paper size: Correct printed image size: 820 x 130 mm

90° (cylindrical projection) 522 mm 841 x 297 mm (half A1)

Canon EOS 5D Canon EF 50mm f/1.5 Camera: Lens: Camera height: 1.5 m Date and time: 07/05/2021 15:50

Figure 6.36b Viewpoint 16: A713 and B742 Road Junction



 OS reference:
 237908 E 616734 N

 Eye level:
 105.2 mAOD
 Direction of view: 271.5° **Nearest turbine:** 16810 m

Horizontal field of view:90° (cylindrical projection)Principal distance:522 mm Paper size: Correct printed image size: 820 x 130 mm

522 mm 841 x 297 mm (half A1)

Camera:Canon EOS 5DLens:Canon EF 50mm f/1.5Camera height:1.5 mDate and time:07/05/2021 15:50



Figure 6.36c Viewpoint 16: A713 and B742 Road Junction



 OS reference:
 237908 E 616734 N

 Eye level:
 105.2 mAOD

 Direction of view:
 1.5°

 Nearest turbine:
 16810 m


Horizontal field of view:90° (cylindrical projection)Principal distance:522 mm Paper size: Correct printed image size: 820 x 130 mm

522 mm 841 x 297 mm (half A1)

Camera:Canon EOS 5DLens:Canon EF 50mm f/1.5Camera height:1.5 mDate and time:07/05/2021 15:50

Figure 6.36d Viewpoint 16: A713 and B742 Road Junction

Knockcronal © Crown copyright, All rights reserved (2021). Licence number 0100031673



Wireline drawing

OS reference: 237908 E 616734 N Eye level: 105.2 mAOD Direction of view: 91.5° Nearest turbine: 16810 m

Horizontal field of view:90° (cylindrical projection)Principal distance:522 mm Paper size: Correct printed image size: 820 x 130 mm

522 mm 841 x 297 mm (half A1)

Camera:Canon EOS 5DLens:Canon EF 50mm f/1.5Camera height:1.5 mDate and time:07/05/2021 15:50


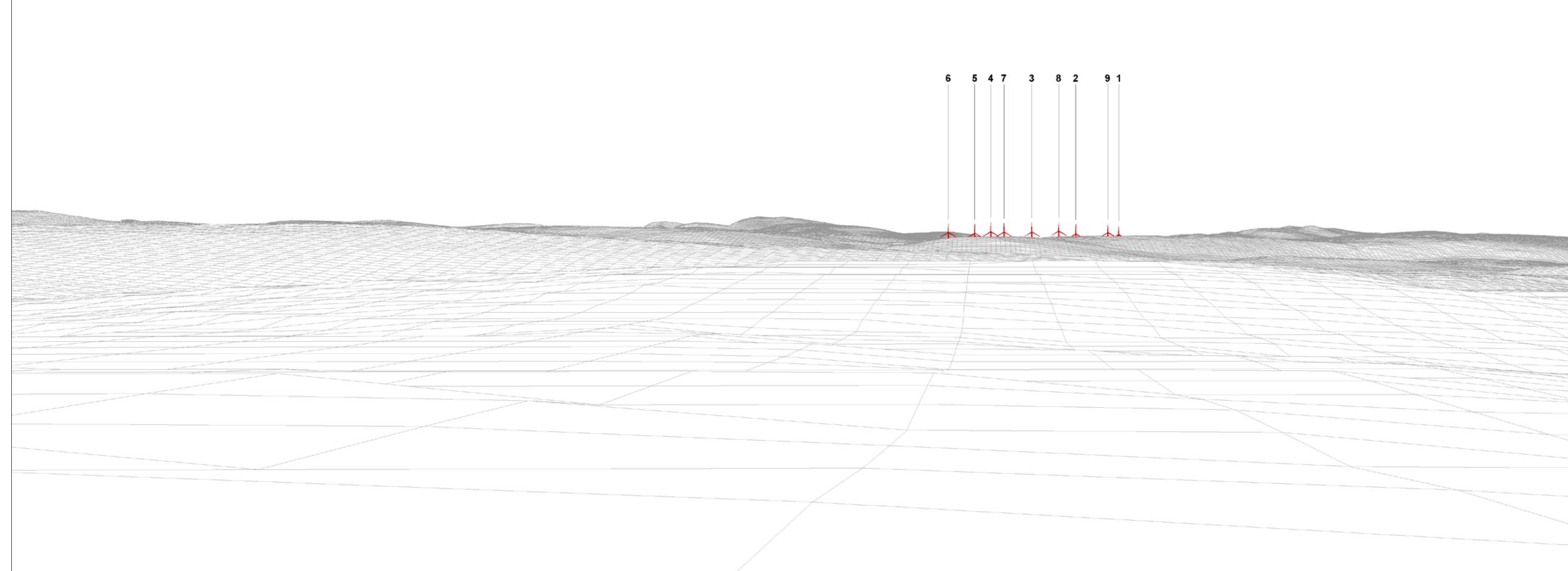


Figure 6.36e Viewpoint 16: A713 and B742 Road Junction



Wireline drawing

 OS reference:
 237908 E 616734 N

 Eye level:
 105.2 mAOD

 Direction of view:
 181.5°

 Nearest turbine:
 16810 m

Horizontal field of view: 53.5° (planar projection) Principal distance: Paper size: Correct printed image size: 820 x 260 mm

812.5 mm 841 x 297 mm (half A1)

Camera:Canon EOS 5DLens:Canon EF 50mm f/1.5Camera height:1.5 mDate and time:07/05/2021 15:50

View flat at a comfortable arm's length
Figure 6.36f

Viewpoint 16: A713 and B742 Road Junction

© Crown copyright, All rights reserved (2021). Licence number 0100031673



 OS reference:
 237908 E 616734 N

 Eye level:
 105.2 mAOD

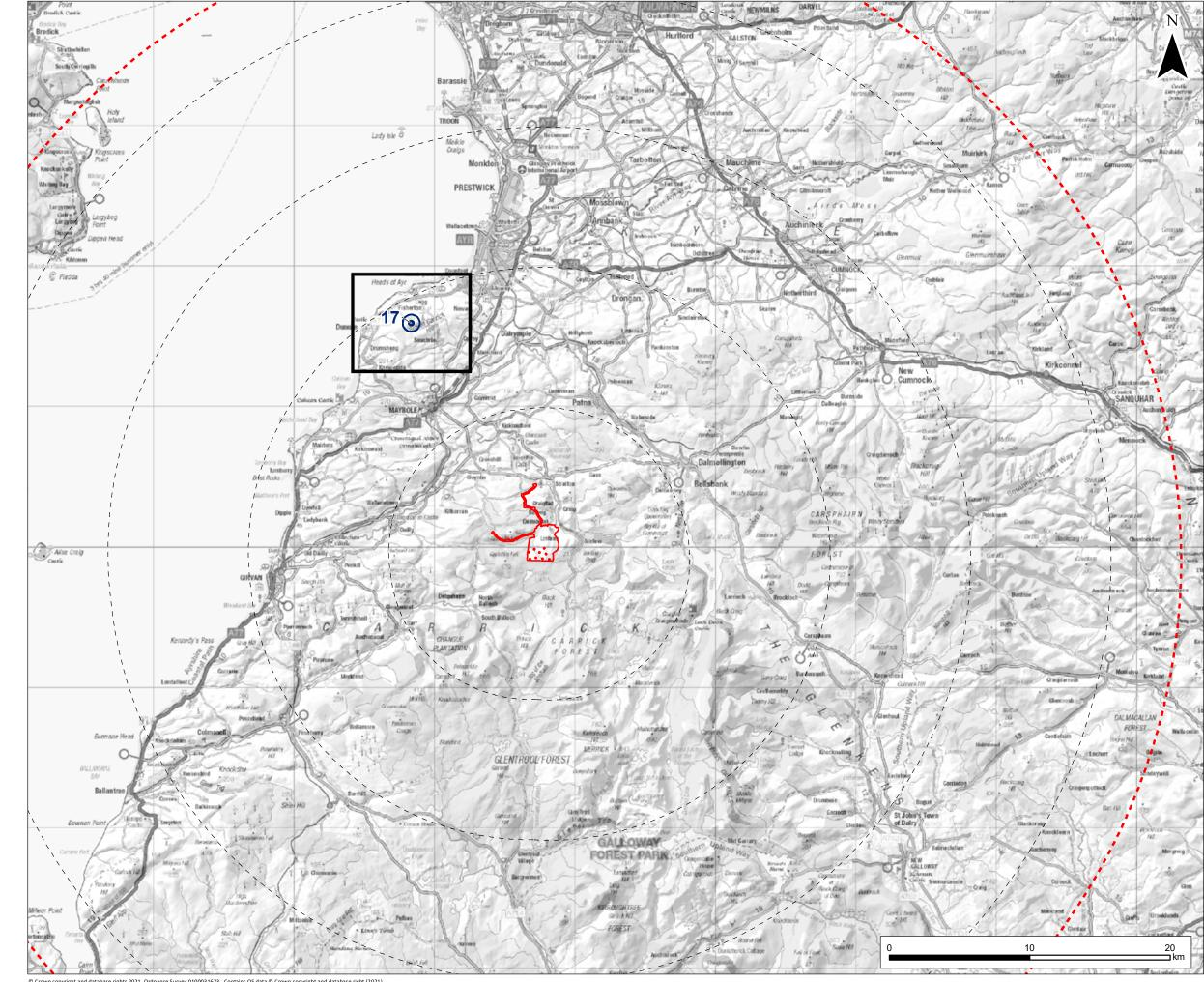
 Direction of view:
 181.5°

 Nearest turbine:
 16810 m

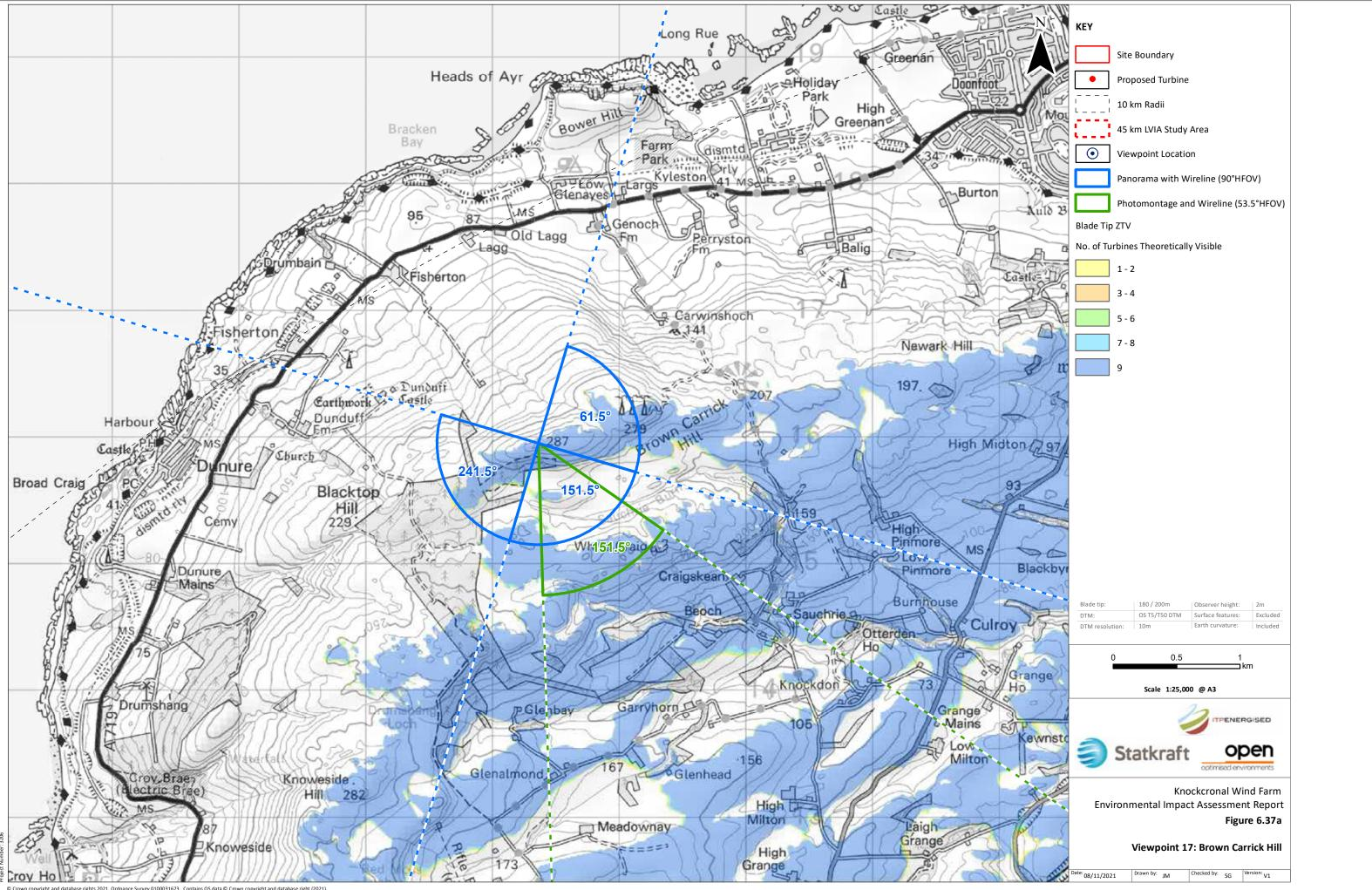
Horizontal field of view:53.5° (planar projection)Principal distance:812.5 mmPaper size:841 x 297 mm (half A1) Principal distance:812.5 mmPaper size:841 x 297 mm (half A1)Correct printed image size:820 x 260 mm

Camera:Canon EOS 5DLens:Canon EF 50mm f/1.5Camera height:1.5 mDate and time:07/05/2021 15:50

Figure 6.36g Viewpoint 16: A713 and B742 Road Junction Knockcronal



base rights 2021. Ordnance Survey 0100031673. Contains OS data © Crown copyright and database right (2021). Crown copyrigh



© Crown copyright and database rights 2021. Ordnance Survey 0100031673. Contains OS data © Crown copyright and database right (2021).



Camera height: 1.5 m

Date and time: 15/04/2021 17:10

Direction of view: 61.5° **Nearest turbine:** 18321 m

Paper size:

Correct printed image size: 820 x 130 mm

		Sa	anq <u>uhar (41.</u> 2km)	
Glenmuckloch (41)	km)	Hare Hill (36.6k	<u>(m)</u>	Pencloe
Lethans Resub (38.7km)	Polquhairn (18.6km) Greenburn (26.2km)	Hare Hill Ex	tension (37.9km)	Forest (32.3km)
	· · · ·	Overhill (23.1km) North Kyle	Sanquhar Six Commu	nity WF (40.1kn
	High F	Park F <u>a</u> rm (34.8km)	Pencloe Fores	t Res <mark>ub (32.3kı</mark>
			Sanquhar II (36	6.6km)
1 + + A				

Viewpoint 17: Brown Carrick Hill Knockcronal © Crown copyright, All rights reserved (2021). Licence number 0100031673



Nearest turbine: 18321 m

Correct printed image size: 820 x 130 mm

Date and time: 15/04/2021 17:10

	Leffi	Arecleo <u>ch (36.2km)</u>		
Clauchrie (26.1km)	Penwhapp	ble (19.2km) Kirk Hill (10.3km)	Stranoch 2 (42.9km)	
			Stranoch 1 (43.4km)	
	Hadyard Hill (17.4km)	Are	cleoch Extension (35.3km	
	Mark Hill (29.3km)	Chirmorie Var	iation (38.6km)	
	the entry wind a	h • • • • • • • • • • • • • • • • • • •	n a definition of the filles of	

Knockcronal © Crown copyright, All rights reserved (2021). Licence number 0100031673



OS reference: 228363 E 615950 N Eye level: 287.8 mAOD Direction of view: 241.5° Nearest turbine: 18321 m

Horizontal field of view: 90° (cylindrical projection) Principal distance: Paper size: Correct printed image size: 820 x 130 mm

522 mm 841 x 297 mm (half A1)

Canon EOS 5D Camera: Lens: Canon EF 50mm f/1.4 Camera height: 1.5 m Date and time: 15/04/2021 17:10


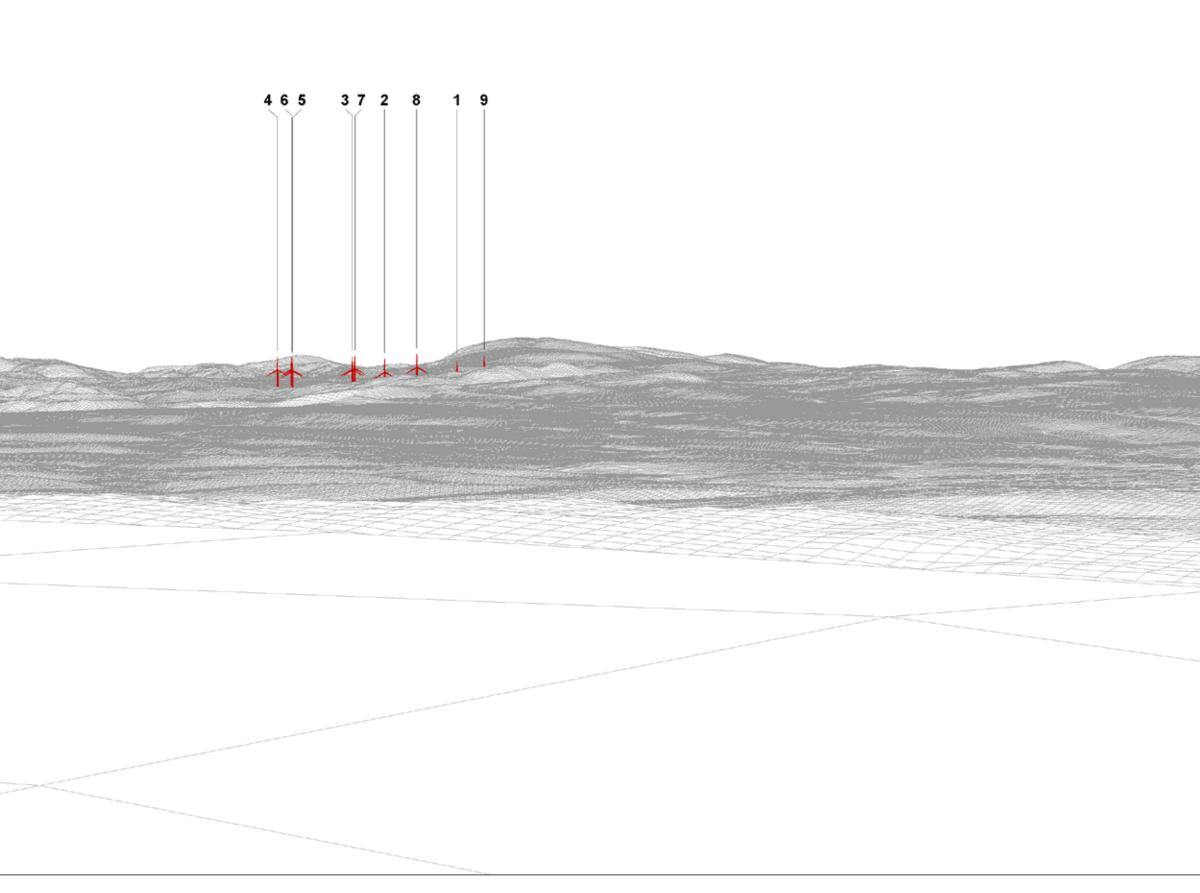


Figure 6.37d Viewpoint 17: Brown Carrick Hill Knockcronal © Crown copyright, All rights reserved (2021). Licence number 0100031673

OS reference: 228363 E 615950 N Eye level: 287.8 mAOD Direction of view: 151.5° Nearest turbine: 18321 m	Horizontal field of view: Principal distance: Paper size: Correct printed image size:	53.5° (planar projection) 812.5 mm 841 x 297 mm (half A1) 820 x 260 mm	Camera: Lens: Camera height: Date and time:	Canon EOS 5D Canon EF 50mm f/1.4 1.5 m 15/04/2021 17:10	
Wireline drawing					
				State Contraction	



View flat at a comfortable arm's length

Figure 6.37e Viewpoint 17: Brown Carrick Hill Knockcronal © Crown copyright, All rights reserved (2021). Licence number 0100031673



 OS reference:
 228363 E 615950 N

 Eye level:
 287.8 mAOD

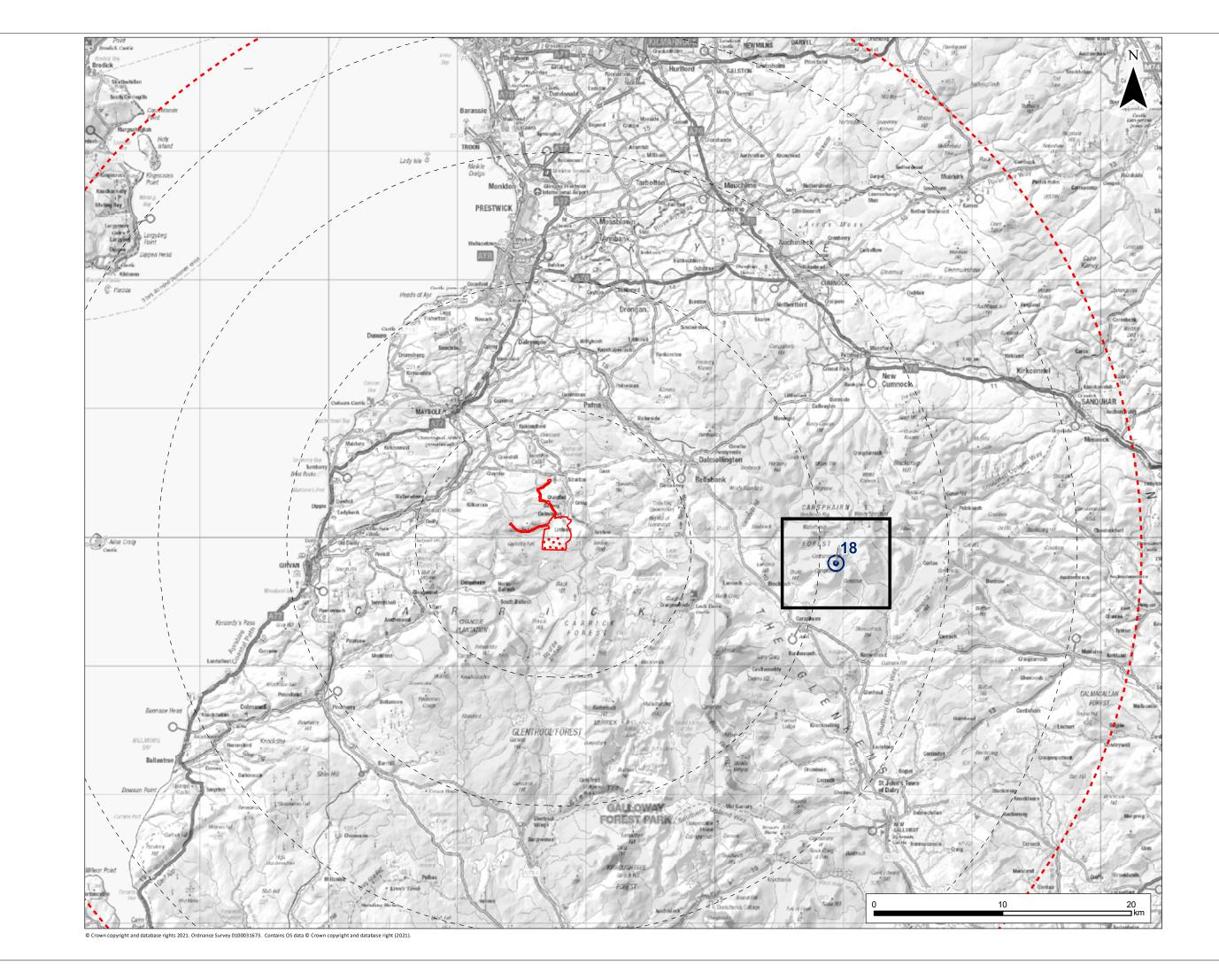
 Direction of view:
 151.5°

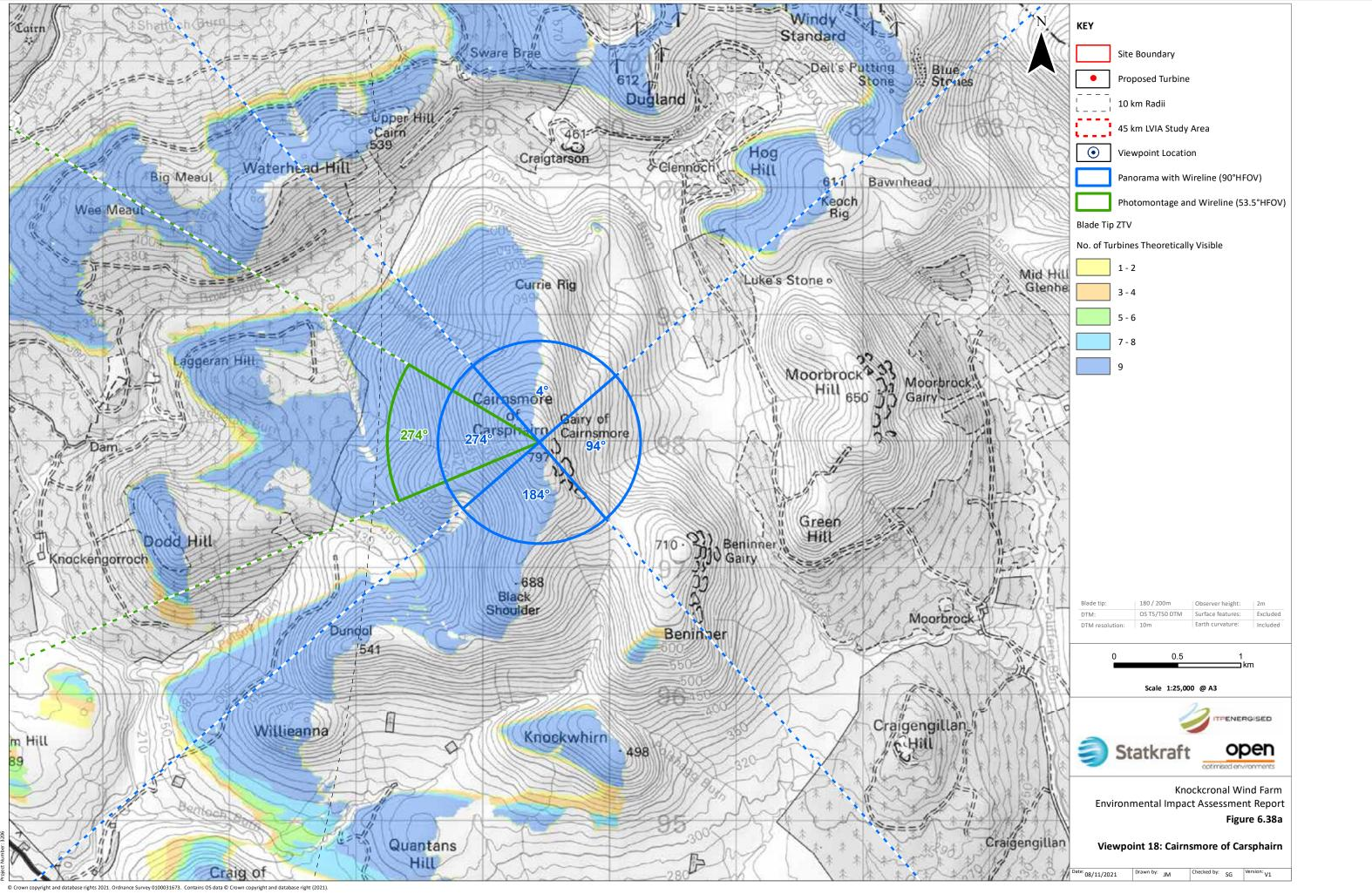
 Nearest turbine:
 18321 m


Horizontal field of view:53.5° (planar projection)Principal distance:812.5 mmPaper size:841 x 297 mm (half A1) Correct printed image size: 820 x 260 mm

Camera:Canon EOS 5DLens:Canon EF 50mm f/1.4Camera height:1.5 mDate and time:15/04/2021 17:10

Figure 6.37f Viewpoint 17: Brown Carrick Hill Knockcronal © Crown copyright, All rights reserved (2021). Licence number 0100031673







OS reference: 259446 E 597989 N Eye level: 797.6 mAOD Direction of view: 274° Nearest turbine: 21275 m

Horizontal field of view: 90° (cylindrical projection) Principal distance: Paper size: Correct printed image size: 820 x 130 mm

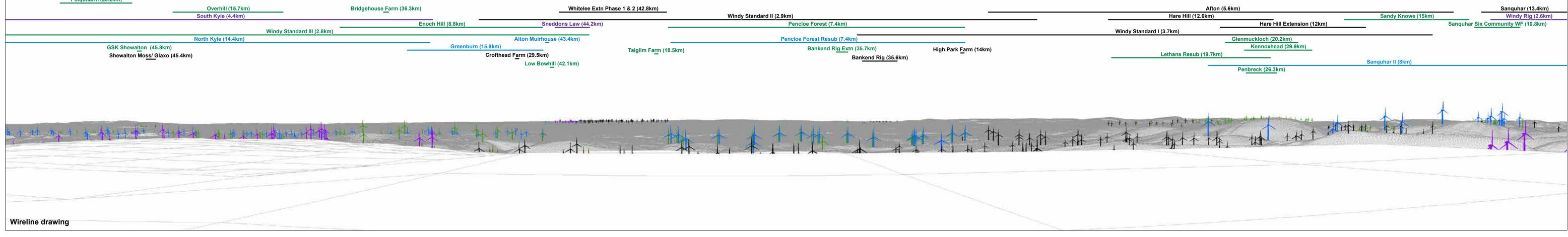
522 mm 841 x 297 mm (half A1)

Canon EOS 5D Camera: Lens: Canon EF 50mm f/1.4 Camera height: 1.5 m Date and time: 15/04/2021 11:35

Figure 6.38b Viewpoint 18: Cairnsmore of Carsphairn Knockcronal



	Overhill (15.7km)		Bridgehouse Farm (36.3km)		Whitelee
	South Kyle (4.4km)		_		
			Enoc	h Hill (8.8km)	Sneddons Law (44.
		Windy Standard III (2.8km)			
N	lorth Kyle (14.4km)				Alton Muirhouse (43.4km)
GSK Shewalton (45.8km)				Greenburn (15.9km)	
Shewalton Moss/ Glaxo (45.4km)				Crofthea	d F <u>a</u> rm (29.5km)
					Low Bowhill (42.1km)



OS reference: 259446 E 597989 N Eye level: 797.6 mAOD Direction of view: 4° Nearest turbine: 21275 m

Horizontal field of view: Principal distance: Paper size: Correct printed image size: 820 x 130 mm

90° (cylindrical projection) 522 mm 841 x 297 mm (half A1)

Canon EOS 5D Camera: Canon EF 50mm f/1.4 Lens: Camera height: 1.5 m Date and time: 15/04/2021 11:35

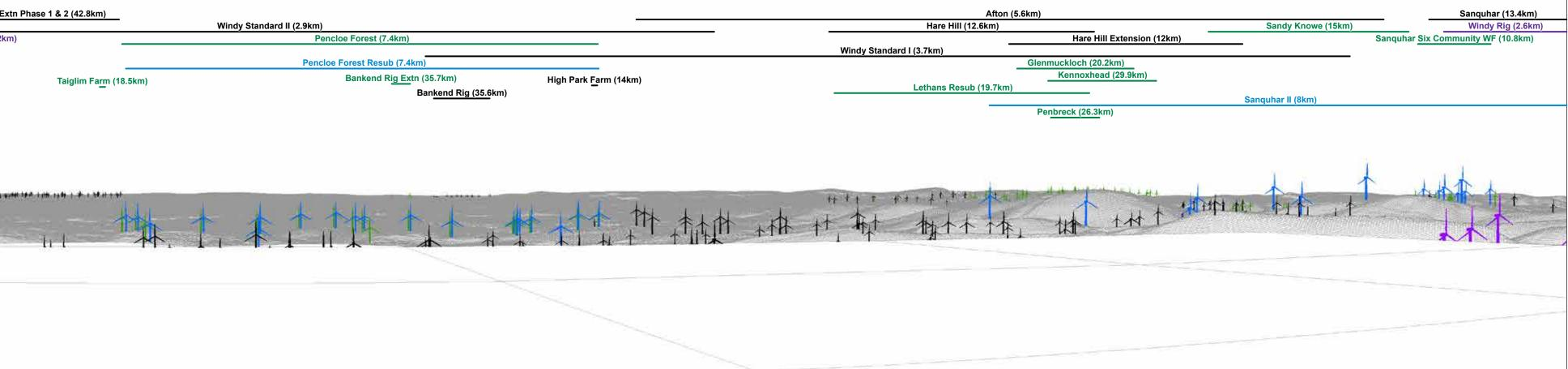


Figure 6.38c Viewpoint 18: Cairnsmore of Carsphairn

Knockcronal © Crown copyright, All rights reserved (2021). Licence number 0100031673




OS reference: 259446 E 597989 N Eye level: 797.6 mAOD Direction of view: 94° Nearest turbine: 21275 m

Horizontal field of view: 90° (cylindrical projection) Principal distance: Paper size: Correct printed image size: 820 x 130 mm

522 mm 841 x 297 mm (half A1)

Canon EOS 5D Camera: Canon EF 50mm f/1.4 Lens: Camera height: 1.5 m Date and time: 15/04/2021 11:35

Figure 6.38d Viewpoint 18: Cairnsmore of Carsphairn Knockcronal





 OS reference:
 259446 E 597989 N

 Eye level:
 797.6 mAOD

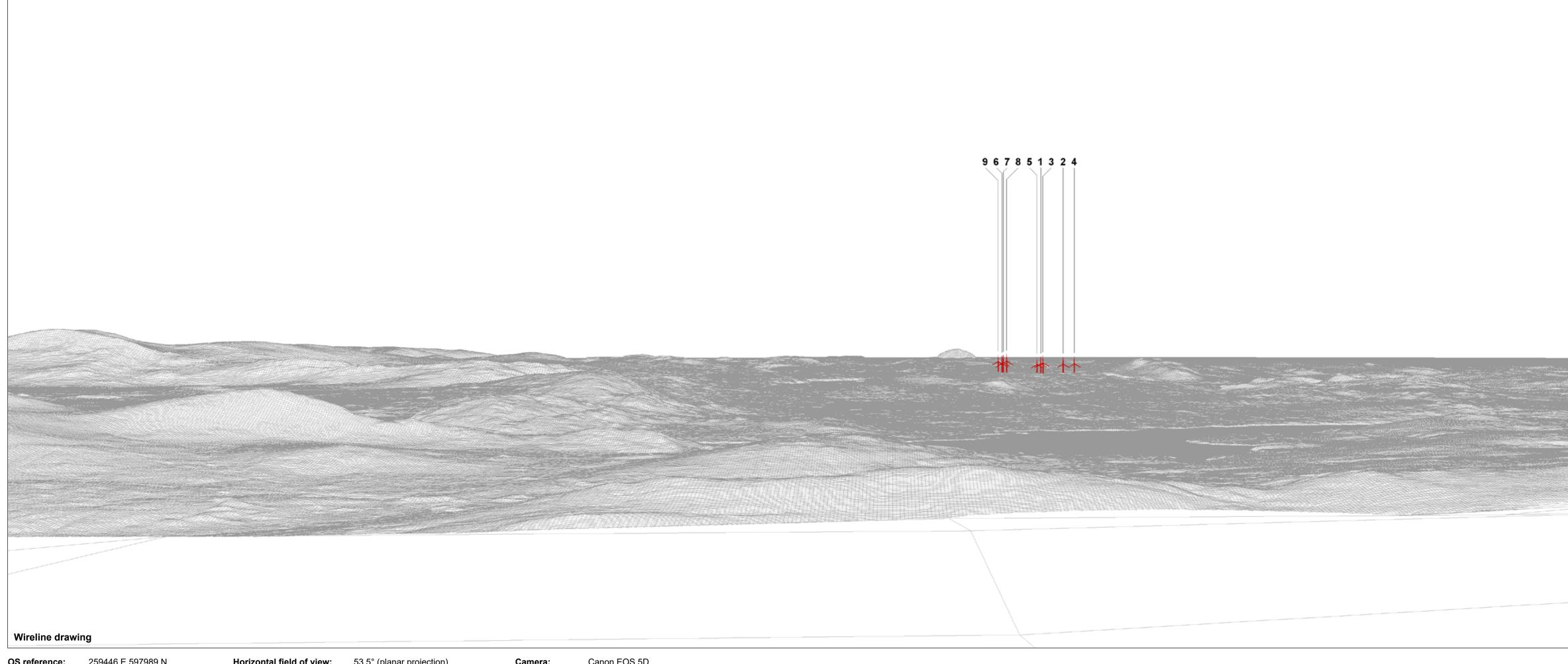
 Direction of view:
 184°
 Nearest turbine: 21275 m

Horizontal field of view: Principal distance: Paper size: Correct printed image size: 820 x 130 mm

90° (cylindrical projection) 522 mm 841 x 297 mm (half A1)

Camera:Canon EOS 5DLens:Canon EF 50mm f/1.4Camera height:1.5 mDate and time:15/04/2021 11:35

Figure 6.38e Viewpoint 18: Cairnsmore of Carsphairn Knockcronal



 OS reference:
 259446 E 597989 N

 Eye level:
 797.6 mAOD

 Direction of view:
 274°

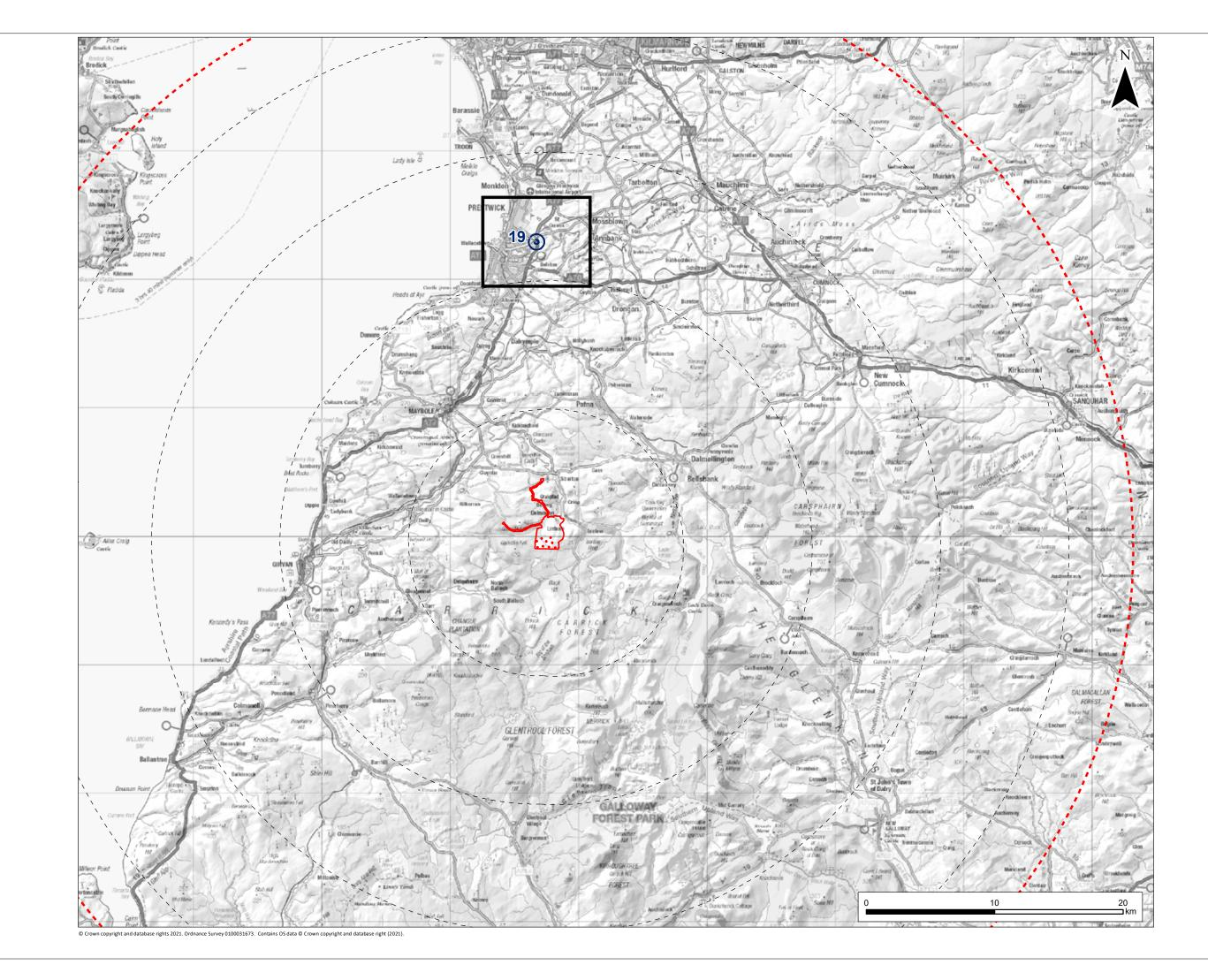
 Nearest turbine:
 21275 m

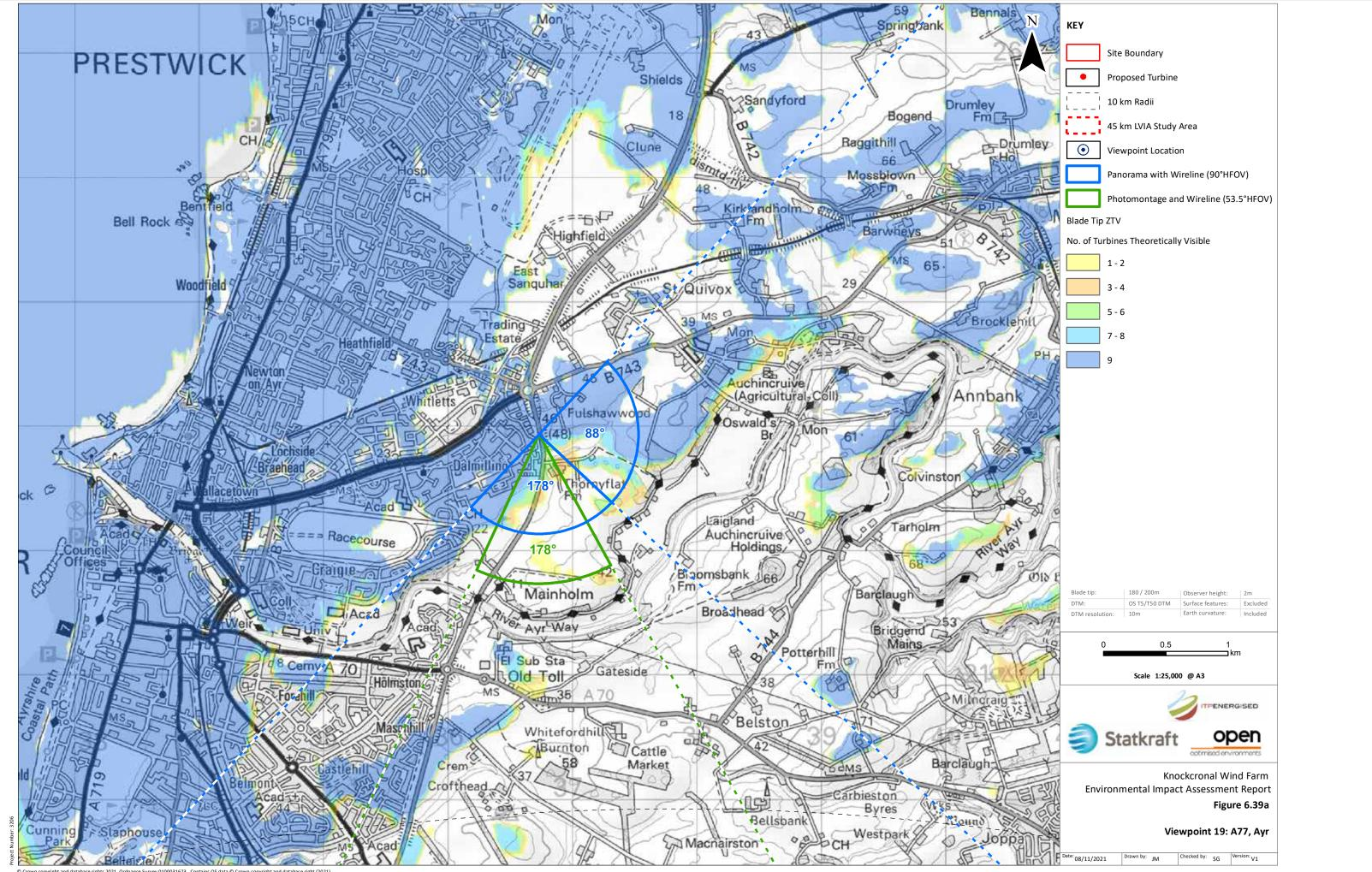
Horizontal field of view:53.5° (planar projection)Principal distance:812.5 mmPaper size:841 x 297 mm (half A1) Correct printed image size: 820 x 260 mm

Camera:Canon EOS 5DLens:Canon EF 50mm f/1.4Camera height:1.5 mDate and time:15/04/2021 11:35

View flat at a comfortable arm's length

Figure 6.38f Viewpoint 18: Cairnsmore of Carsphairn Knockcronal





. Contains OS data © Crown copyright and database right (2021)

		s and a s	×4	
	B			A CA
Baseline photograph				
Wireline drawing				

Eye level: 29.2 mAOD Direction of view: 88° Nearest turbine: 23038 m

Principal distance:522 mmPaper size:841 x 297 mm (half A1)Correct printed image size:820 x 130 mm


 Lens:
 Canon EF 50mm f/1.4

 Camera height:
 1.5 m

 Date and time:
 17/09/2020
 16:15




Glenmuckloch (33.4km) Lethans Resub (31.1km)



Hare Hill (30.6km)	Afton (30.2km)	
Hare Hill Extension (32km)		Windy Standard II
Sanquhar Six Community WF (34.9km)	Overhill (17.8km)	(28.3km)
Sanquhar (35.5km)	Pencloe Forest (28km)	South Kyle (23.9km)
	Enoch Hill (2	
Greenburn (19.7km)	Polquhairn (1	3.4km)
Sanquhar II (32km)	North Kulo (46 Ekm)	
	North Kyle (16.5km) Pencloe Forest Resub (28.1km)	
The second s	and the second	i contrance of
the man to be what the hard the holder	A thread a shade and the particular of the	A ANTINIAN INALA
		a second s
the second s		

Figure 6.39b Viewpoint 19: A77, Ayr Knockcronal © Crown copyright, All rights reserved (2021). Licence number 0100031673




Eye level: 29.2 mAOD Direction of view: 178° Nearest turbine: 23038 m

Horizontal field of view: Principal distance: Paper size: Correct printed image size: 820 x 130 mm

90° (cylindrical projection) 522 mm 841 x 297 mm (half A1)

Canon EOS 5D Canon EF 50mm f/1.4 Camera: Lens: Camera height: 1.5 m Date and time: 17/09/2020 16:15

Figure 6.39c Viewpoint 19: A77, Ayr Knockcronal © Crown copyright, All rights reserved (2021). Licence number 0100031673

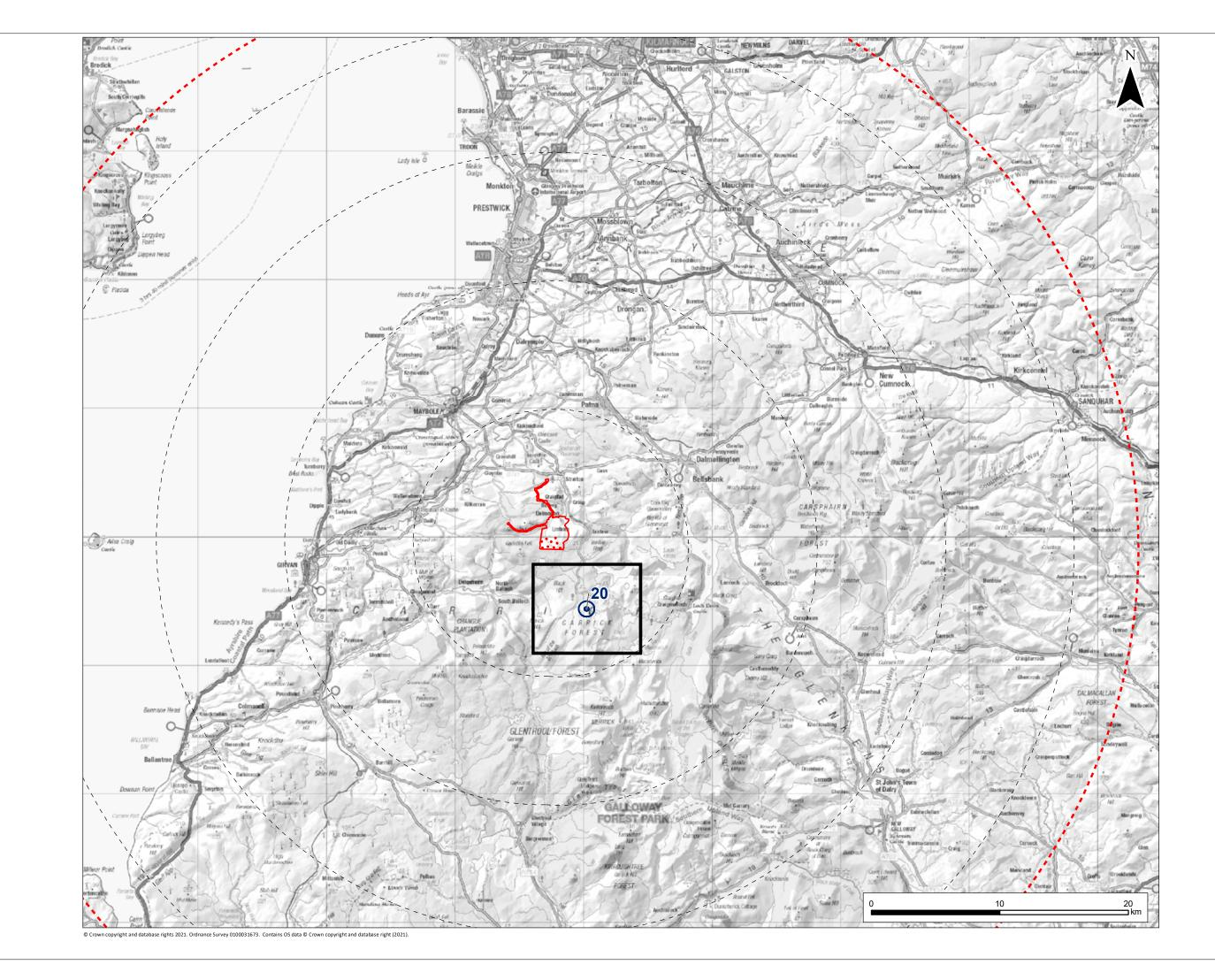


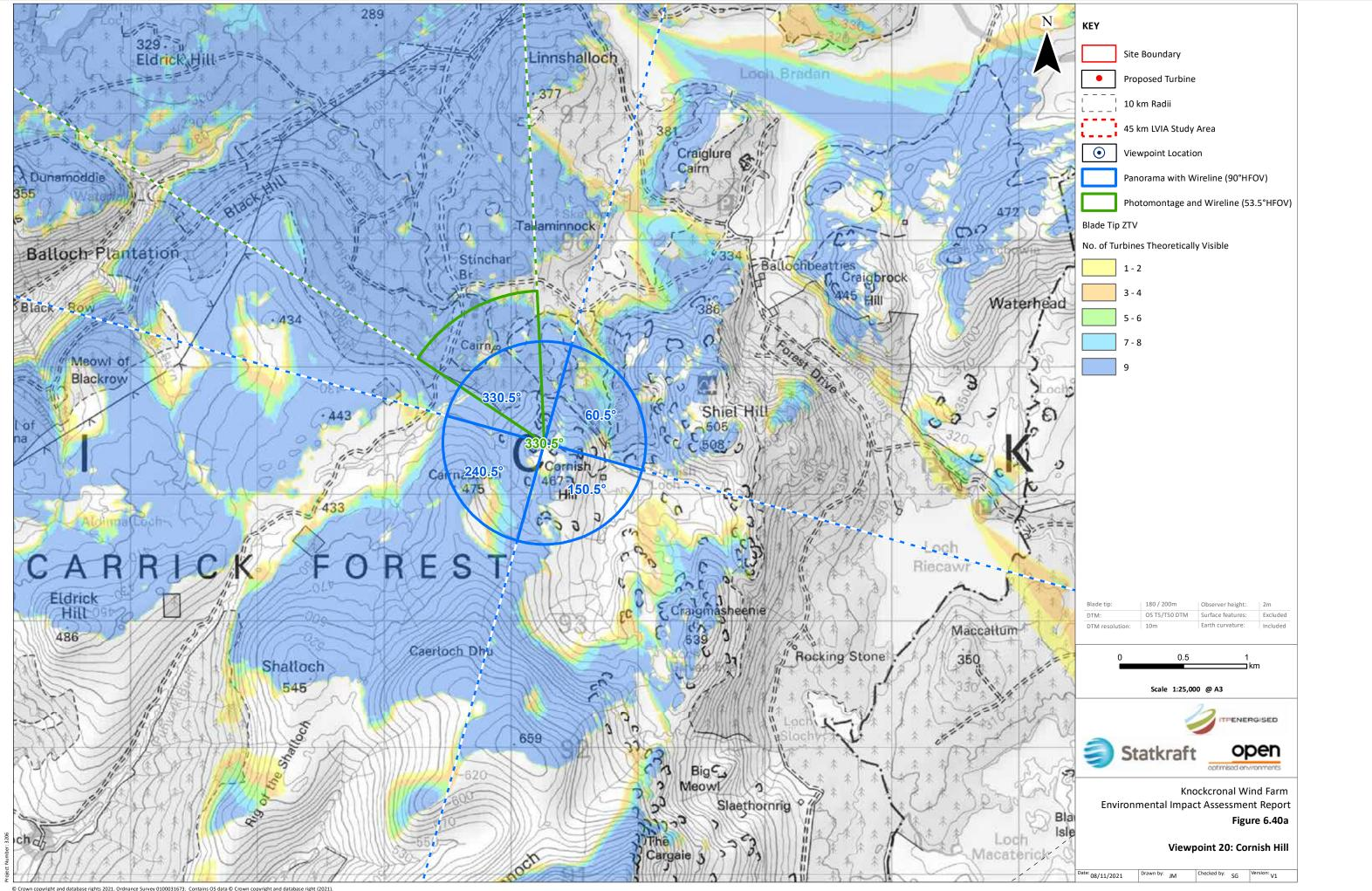
Paper size: Correct printed image size: 820 x 260 mm

812.5 mm 841 x 297 mm (half A1)


Contraction of Contra	and the second se	
	the second se	
	and the second se	
	the second se	
	View flat at a	a comfortable arm's length
		a complete and s length
		· · · · · · · · · · · · · · · · · · ·

Figure 6.39d Viewpoint 19: A77, Ayr Knockcronal © Crown copyright, All rights reserved (2021). Licence number 0100031673





© Crown copyright and database rights 2021. Ordnance Survey 0100031673. Contains OS data © Crown copyright and database right (2021)



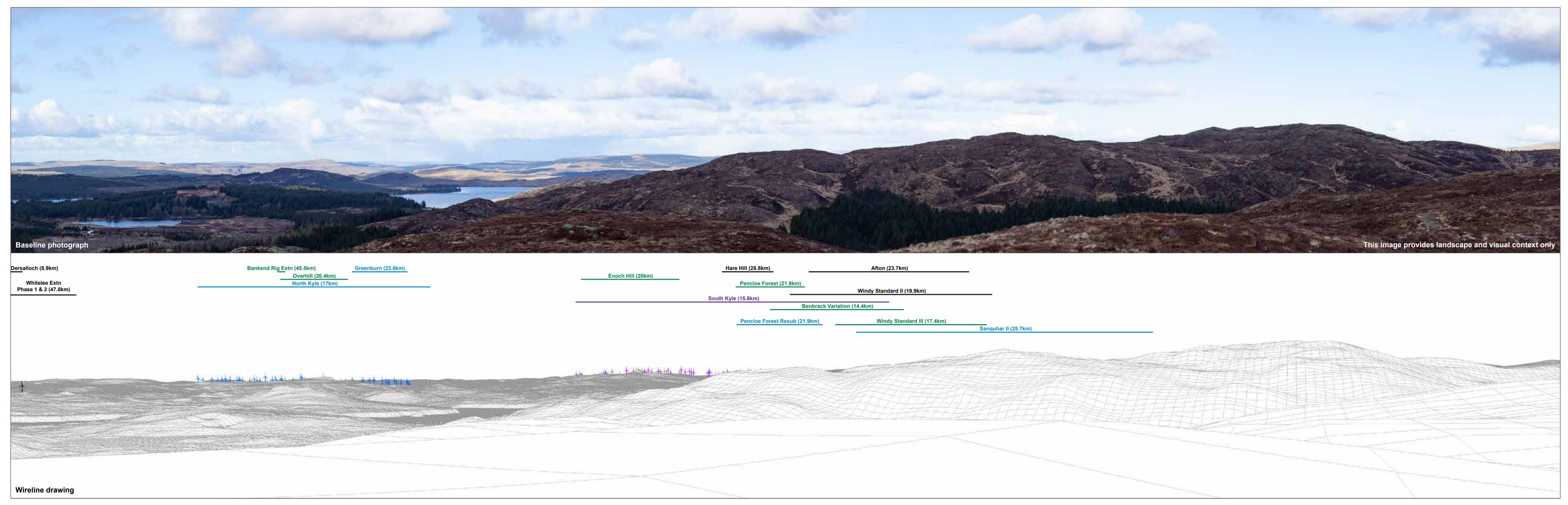
456.1 mAOD Eye level: Direction of view: 330.5° Nearest turbine: 5158 m

Principal distance: Paper size: Correct printed image size: 820 x 130 mm

522 mm 841 x 297 mm (half A1)

Canon EOS 5D Canon EF 50mm f/1.5 Lens: Camera height: 1.5 m Date and time: 09/04/2021 16:45

Viewpoint 20: Cornish Hill Knockcronal © Crown copyright, All rights reserved (2021). Licence number 0100031673




OS reference: 240261 E 594403 N Eye level: 456.1 mAOD **Direction of view:** 60.5° Nearest turbine: 5158 m

Horizontal field of view: 90° (cylindrical projection) Principal distance: Paper size: Correct printed image size: 820 x 130 mm

522 mm 841 x 297 mm (half A1)

Canon EOS 5D Camera: Lens: Canon EF 50mm f/1.5 Camera height: 1.5 m Date and time: 09/04/2021 16:45

Figure 6.40c Viewpoint 20: Cornish Hill Knockcronal © Crown copyright, All rights reserved (2021). Licence number 0100031673



 OS reference:
 240261 E 594403 N


 Eye level:
 456.1 mAOD

 Direction of view:
 150.5°

 Nearest turbine:
 5158 m

Correct printed image size: 820 x 130 mm

Figure 6.40d Viewpoint 20: Cornish Hill Knockcronal © Crown copyright, All rights reserved (2021). Licence number 0100031673



 OS reference:
 240261 E 594403 N

 Eye level:
 456.1 mAOD

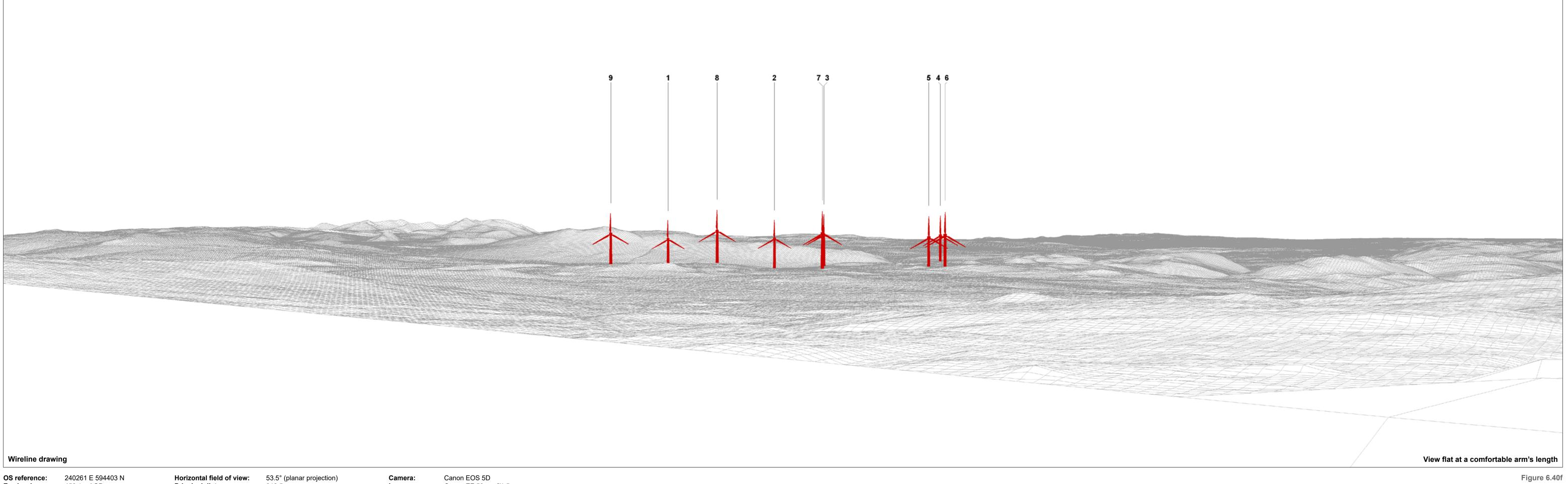
 Direction of view:
 240.5°

 Nearest turbine:
 5158 m

Horizontal field of view:90° (cylindrical projection)Principal distance:522 mm Paper size: Correct printed image size: 820 x 130 mm

522 mm 841 x 297 mm (half A1)

Camera:Canon EOS 5DLens:Canon EF 50mm f/1.5Camera height:1.5 mDate and time:09/04/2021 16:45



 OS reference:
 240261 E 594403 N

 Eye level:
 456.1 mAOD

 Direction of view:
 330.5°

 Nearest turbine:
 5158 m

Principal distance: Paper size: Correct printed image size: 820 x 260 mm

812.5 mm 841 x 297 mm (half A1)

Camera:Canon EOS 5DLens:Canon EF 50mm f/1.5Camera height:1.5 m Date and time: 09/04/2021 16:45

Viewpoint 20: Cornish Hill Knockcronal © Crown copyright, All rights reserved (2021). Licence number 0100031673



 OS reference:
 240261 E 594403 N

 Eye level:
 456.1 mAOD

 Direction of view:
 330.5°

 Nearest turbine:
 5158 m

Horizontal field of view:53.5° (planar projection)Principal distance:812.5 mmPaper size:841 x 297 mm (half A1)Correct printed image size:820 x 260 mm

Camera:Canon EOS 5DLens:Canon EF 50mm f/1.5Camera height:1.5 mDate and time:09/04/2021 16:45

Figure 6.40g Viewpoint 20: Cornish Hill Knockcronal © Crown copyright, All rights reserved (2021). Licence number 0100031673

Photomontage: 2000 Candela lighting - Proposed Development (Worst Case Aviation Lighting Scheme)


 OS reference:
 240262 E 594405 N

 Eye level:
 456.9 mAOD
 Direction of view: 330.5° Nearest turbine: 5156 m

Horizontal field of view: 53.5° (planar projection) Principal distance: Paper size: Correct printed image size: 820 x 260 mm

812.5 mm 841 x 297 mm (half A1)

Canon EOS 5D Canon EF 50mm f/1.5 Camera: Lens: Camera height: 1.5 m Date and time: 09/04/2021 16:45



View flat at a comfortable arm's length

Figure 6.40h Viewpoint 20: Cornish Hill (night time view) Knockcronal © Crown copyright, All rights reserved (2021). Licence number 0100031673

Photomontage: 2000 Candela lighting - Proposed Development (Proposed Reduced Aviation Lighting Scheme)


 OS reference:
 240262 E 594405 N

 Eye level:
 456.9 mAOD
 Direction of view: 330.5° Nearest turbine: 5156 m

Horizontal field of view: 53.5° (planar projection) Principal distance: Paper size: Correct printed image size: 820 x 260 mm

812.5 mm 841 x 297 mm (half A1)

Canon EOS 5D Canon EF 50mm f/1.5 Camera: Lens: Camera height: 1.5 m Date and time: 09/04/2021 16:45



View flat at a comfortable arm's length

Figure 6.40i Viewpoint 20: Cornish Hill (night time view) Knockcronal © Crown copyright, All rights reserved (2021). Licence number 0100031673

Photomontage: 200 Candela lighting - Proposed Development (Worst Case Aviation Lighting Scheme)


OS reference: 240262 E 594405 N Eye level: Direction of view: 330.5° Nearest turbine: 5156 m

456.9 mAOD

Horizontal field of view: 53.5° (planar projection) Principal distance: Paper size: Correct printed image size: 820 x 260 mm

812.5 mm 841 x 297 mm (half A1)

Canon EOS 5D Canon EF 50mm f/1.5 Camera: Lens: Camera height: 1.5 m Date and time: 09/04/2021 16:45



View flat at a comfortable arm's length

Figure 6.40j Viewpoint 20: Cornish Hill (night time view) Knockcronal © Crown copyright, All rights reserved (2021). Licence number 0100031673

Photomontage: 200 Candela lighting - Proposed Development (Proposed Reduced Aviation Lighting Scheme)


 OS reference:
 240262 E 594405 N

 Eye level:
 456.9 mAOD
 Direction of view: 330.5° Nearest turbine: 5156 m

Horizontal field of view: 53.5° (planar projection) Principal distance: Paper size: Correct printed image size: 820 x 260 mm

812.5 mm 841 x 297 mm (half A1)

Canon EOS 5D Canon EF 50mm f/1.5 Camera: Lens: Camera height: 1.5 m Date and time: 09/04/2021 16:45



View flat at a comfortable arm's length

Figure 6.40k Viewpoint 20: Cornish Hill (night time view) Knockcronal © Crown copyright, All rights reserved (2021). Licence number 0100031673


Photomontage: 2000 Candela lighting - Craiginmoddie & Carrick

OS reference: 240262 E 594405 N Eye level: 456.9 mAOD Direction of view: 277° Nearest turbine: 5156 m

Horizontal field of view: 53.5° (planar projection) Principal distance: Paper size: Correct printed image size: 820 x 260 mm


812.5 mm 841 x 297 mm (half A1)

Canon EOS 5D Camera: Lens: Canon EF 50mm f/1.5 Camera height: 1.5 m Date and time: 09/04/2021 16:45



View flat at a comfortable arm's length

Figure 6.40I Viewpoint 20: Cornish Hill (cumulative night time view) Knockcronal © Crown copyright, All rights reserved (2021). Licence number 0100031673



Photomontage: 2000 Candela lighting - Craiginmoddie, Carrick and Proposed Development (Worst Case Aviation Lighting Scheme)

 OS reference:
 240262 E 594405 N

 Eye level:
 456.9 mAOD
 Direction of view: 330.5° Nearest turbine: 5156 m


Horizontal field of view: 53.5° (planar projection) Principal distance: Paper size: Correct printed image size: 820 x 260 mm

812.5 mm 841 x 297 mm (half A1)

Canon EOS 5D Camera: Canon EF 50mm f/1.5 Lens: Camera height: 1.5 m Date and time: 09/04/2021 16:45



Figure 6.40m Viewpoint 20: Cornish Hill (cumulative night time view) Knockcronal © Crown copyright, All rights reserved (2021). Licence number 0100031673



Photomontage: 2000 Candela lighting - Craiginmoddie, Carrick and Proposed Development (Proposed Reduced Aviation Lighting Scheme)

 OS reference:
 240262 E 594405 N

 Eye level:
 456.9 mAOD
 Direction of view: 330.5° Nearest turbine: 5156 m

Horizontal field of view: 53.5° (planar projection) Principal distance: Paper size: Correct printed image size: 820 x 260 mm

812.5 mm 841 x 297 mm (half A1)

Canon EOS 5D Canon EF 50mm f/1.5 Camera: Lens: Camera height: 1.5 m Date and time: 09/04/2021 16:45



Figure 6.40n Viewpoint 20: Cornish Hill (cumulative night time view) Knockcronal © Crown copyright, All rights reserved (2021). Licence number 0100031673


Photomontage: 200 Candela lighting - Craiginmoddie & Carrick

OS reference: 240262 E 594405 N Eye level: 456.9 mAOD Direction of view: 277° Nearest turbine: 5156 m

Horizontal field of view: 53.5° (planar projection) Principal distance: Paper size: Correct printed image size: 820 x 260 mm


812.5 mm 841 x 297 mm (half A1)

Canon EOS 5D Camera: Lens: Canon EF 50mm f/1.5 Camera height: 1.5 m Date and time: 09/04/2021 16:45



View flat at a comfortable arm's length

Figure 6.40o Viewpoint 20: Cornish Hill (cumulative night time view) Knockcronal © Crown copyright, All rights reserved (2021). Licence number 0100031673



Photomontage: 200 Candela lighting - Craiginmoddie, Carrick and Proposed Development (Worst Case Aviation Lighting Scheme)

OS reference: 240262 E 594405 N Eye level: 456.9 mAOD Direction of view: 330.5° Nearest turbine: 5156 m


Horizontal field of view: 53.5° (planar projection) Principal distance: Paper size: Correct printed image size: 820 x 260 mm

812.5 mm 841 x 297 mm (half A1)

Canon EOS 5D Camera: Canon EF 50mm f/1.5 Lens: Camera height: 1.5 m Date and time: 09/04/2021 16:45



Figure 6.40p Viewpoint 20: Cornish Hill (cumulative night time view) Knockcronal © Crown copyright, All rights reserved (2021). Licence number 0100031673



Photomontage: 200 Candela lighting - Craiginmoddie, Carrick and Proposed Development (Proposed Reduced Aviation Lighting Scheme)

 OS reference:
 240262 E 594405 N

 Eye level:
 456.9 mAOD
 Direction of view: 330.5° Nearest turbine: 5156 m

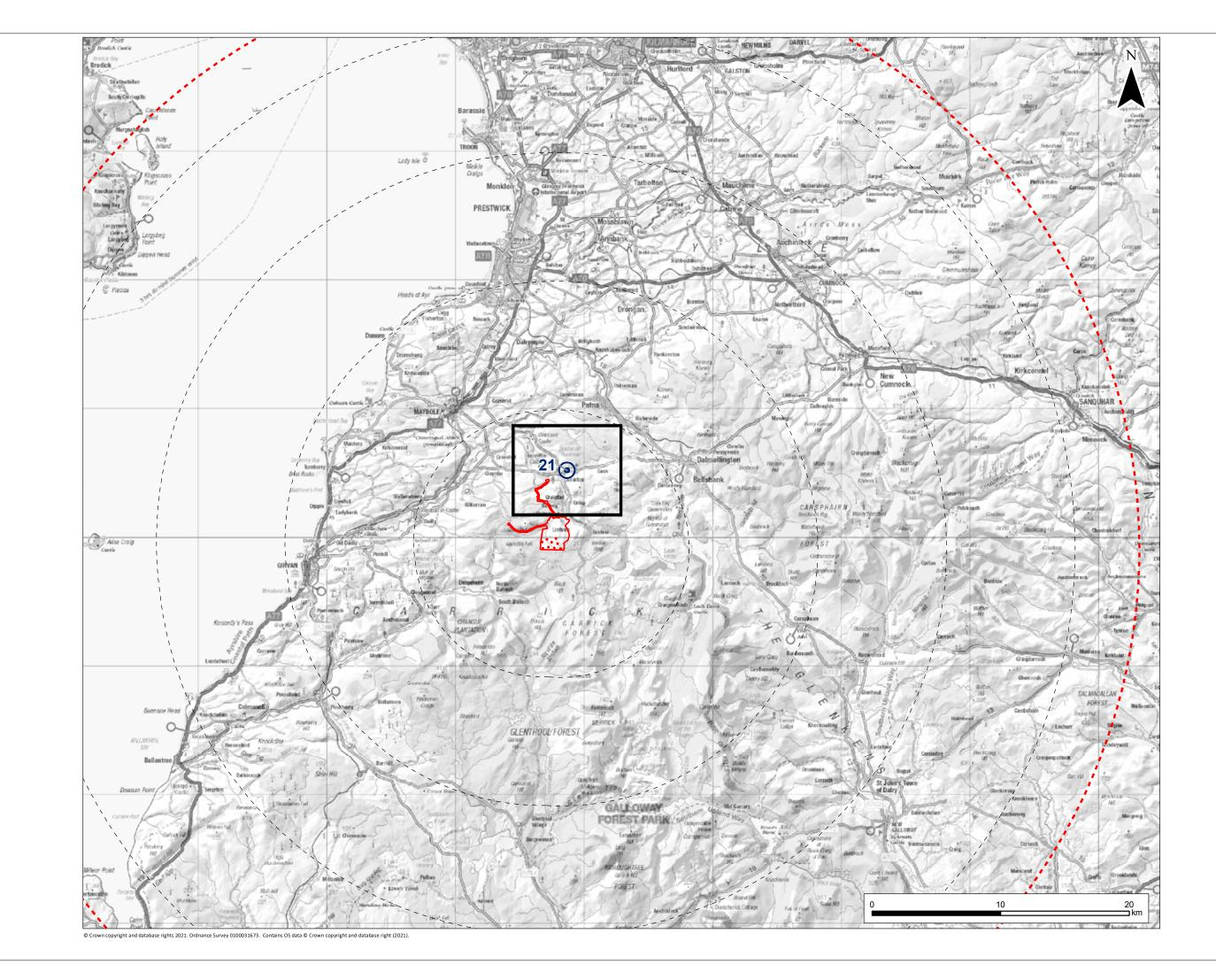
Horizontal field of view: 53.5° (planar projection) Principal distance: Paper size: Correct printed image size: 820 x 260 mm

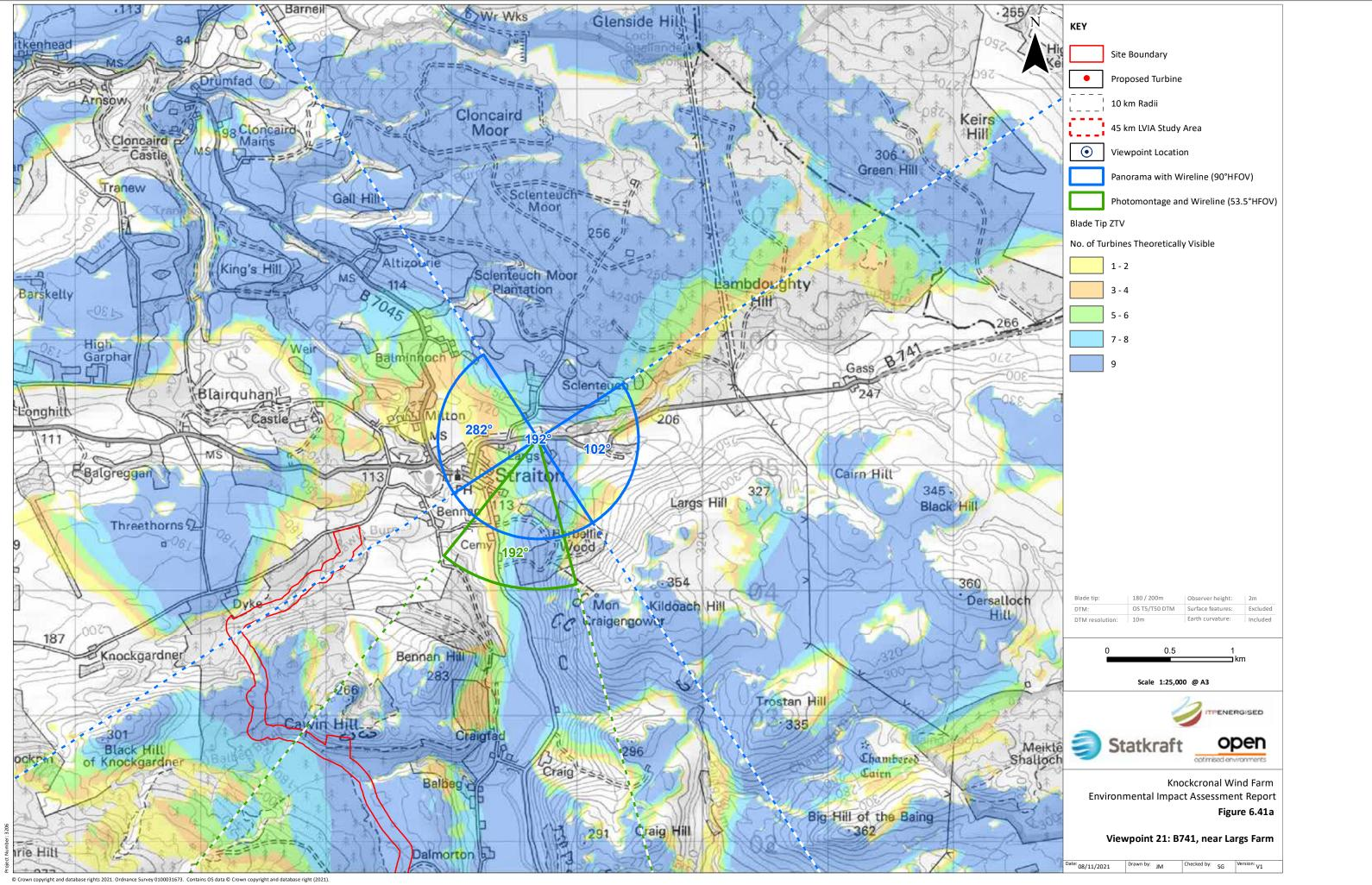
812.5 mm 841 x 297 mm (half A1)

Canon EOS 5D Camera: Canon EF 50mm f/1.5 Lens: Camera height: 1.5 m Date and time: 09/04/2021 16:45



Figure 6.40q Viewpoint 20: Cornish Hill (cumulative night time view) Knockcronal © Crown copyright, All rights reserved (2021). Licence number 0100031673







 OS reference:
 238690 E 605212 N

 Eye level:
 138.3 mAOD

 Direction of view:
 102°

 Nearest turbine:
 5356 m


Horizontal field of view: 90° (cylindrical projection) Principal distance: Paper size: Correct printed image size: 820 x 130 mm

522 mm 841 x 297 mm (half A1)

Camera:Canon EOS 5DLens:Canon EF 50mm f/1.5Camera height:1.5 mDate and time:07/05/2021 16:40

Figure 6.41b Viewpoint 21: B741 near Largs Farm

Knockcronal



OS reference: 238690 E 605212 N Eye level: 138.3 mAOD Direction of view: 192° Nearest turbine: 5356 m

Horizontal field of view: 90° (cylindrical projection) Principal distance: Paper size: Correct printed image size: 820 x 130 mm

522 mm 841 x 297 mm (half A1)

Canon EOS 5D Canon EF 50mm f/1.5 Camera: Lens: Camera height: 1.5 m Date and time: 07/05/2021 16:40

Figure 6.41c Viewpoint 21: B741 near Largs Farm Knockcronal © Crown copyright, All rights reserved (2021). Licence number 0100031673



OS reference: 238690 E 605212 N Eye level: 138.3 mAOD Direction of view: 282° Nearest turbine: 5356 m

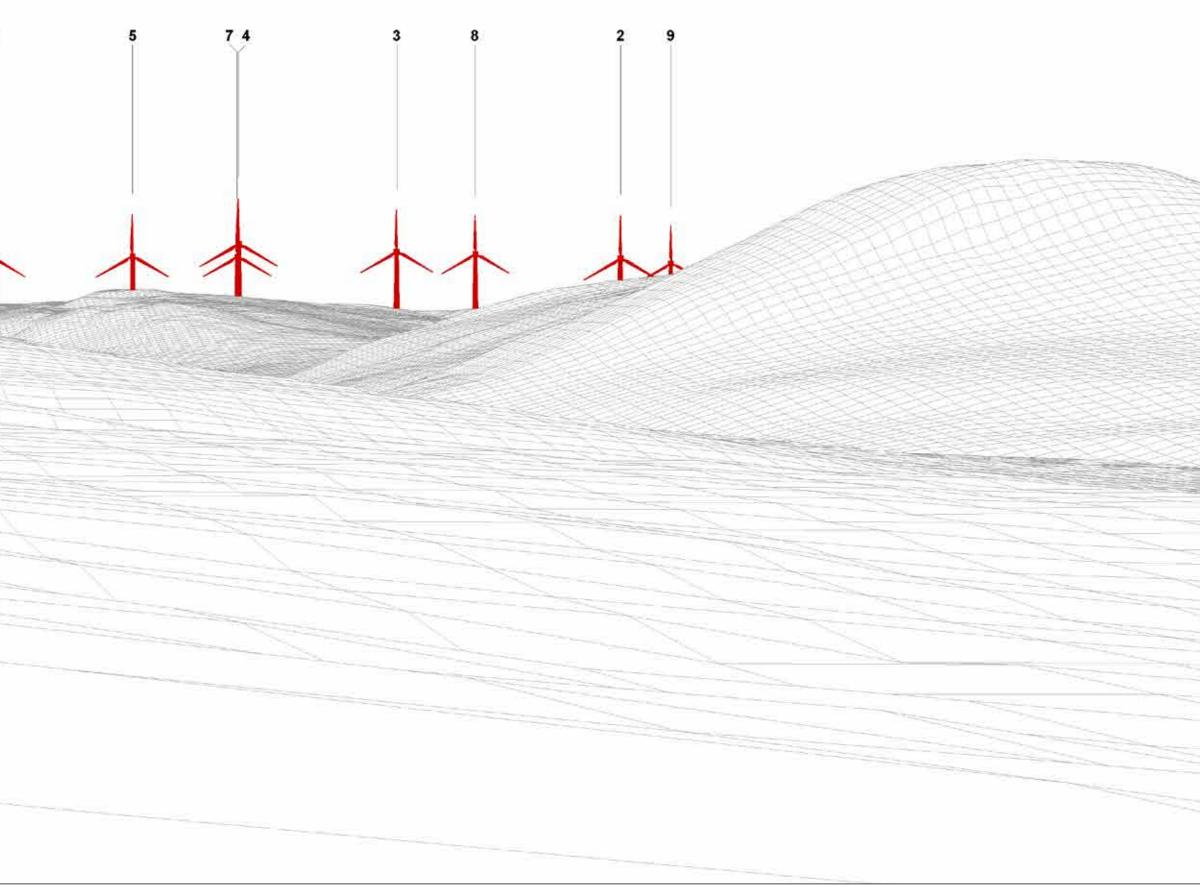
Horizontal field of view: 90° (cylindrical projection) Principal distance: Paper size: Correct printed image size: 820 x 130 mm

522 mm 841 x 297 mm (half A1)

Camera:Canon EOS 5DLens:Canon EF 50mm f/1.5Camera height:1.5 mDate and time:07/05/2021 16:40

Figure 6.41d Viewpoint 21: B741 near Largs Farm Knockcronal © Crown copyright, All rights reserved (2021). Licence number 0100031673

OS reference: 238690 E 605212 N Eye level: 138.3 mAOD Direction of view: 192° Nearest turbine: 5356 m	Horizontal field of view: Principal distance: Paper size: Correct printed image size:	53.5° (planar projection) 812.5 mm 841 x 297 mm (half A1) 820 x 260 mm	Camera: Lens: Camera height: Date and time:	Canon EOS 5D Canon EF 50mm f/1.5 1.5 m 07/05/2021 16:40
Wireline drawing				
			1	
			1/1/1	
				/



View flat at a comfortable arm's length

Figure 6.41e Viewpoint 21: B741 near Largs Farm Knockcronal © Crown copyright, All rights reserved (2021). Licence number 0100031673



 OS reference:
 238690 E 605212 N

 Eye level:
 138.3 mAOD

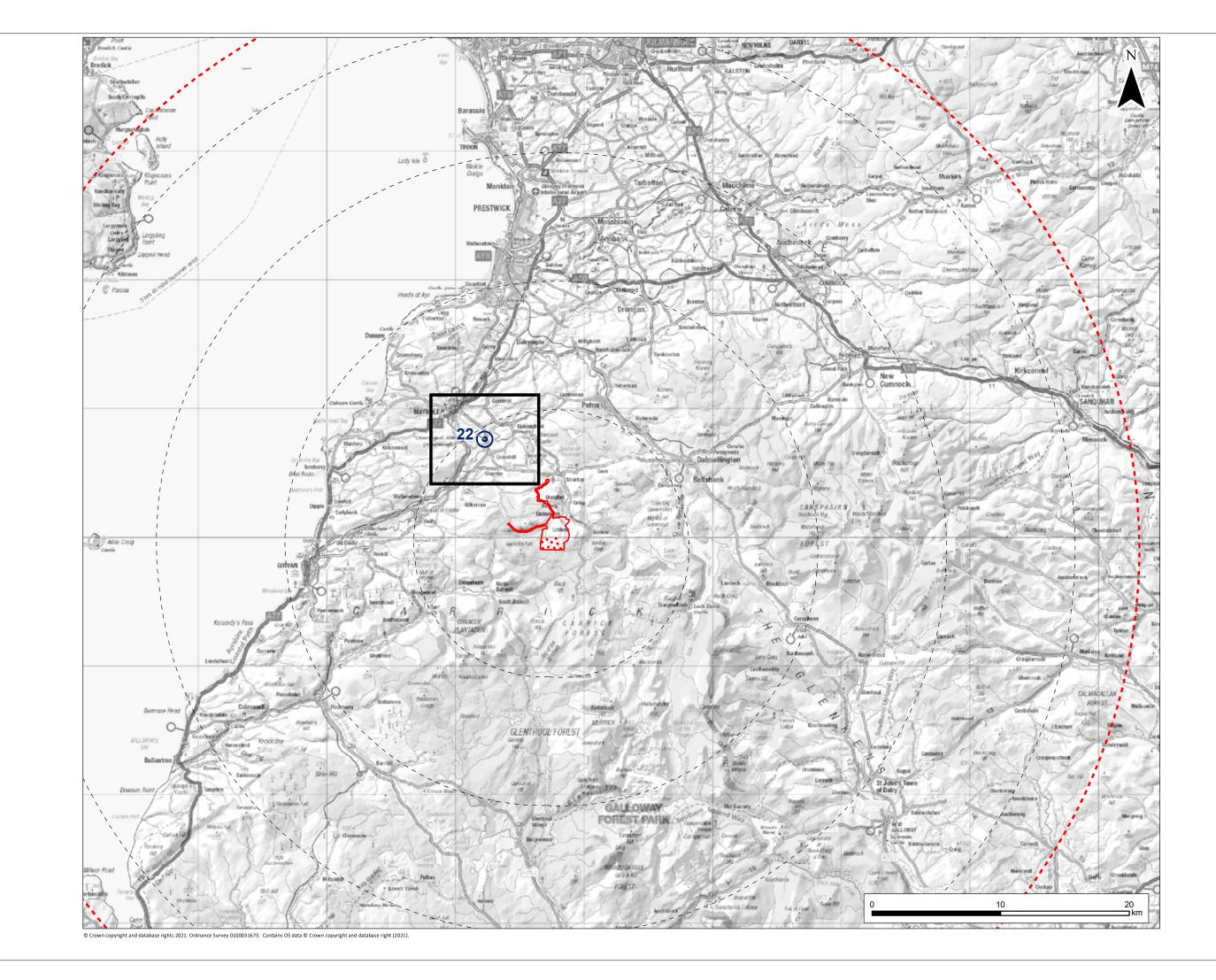
 Direction of view:
 192°

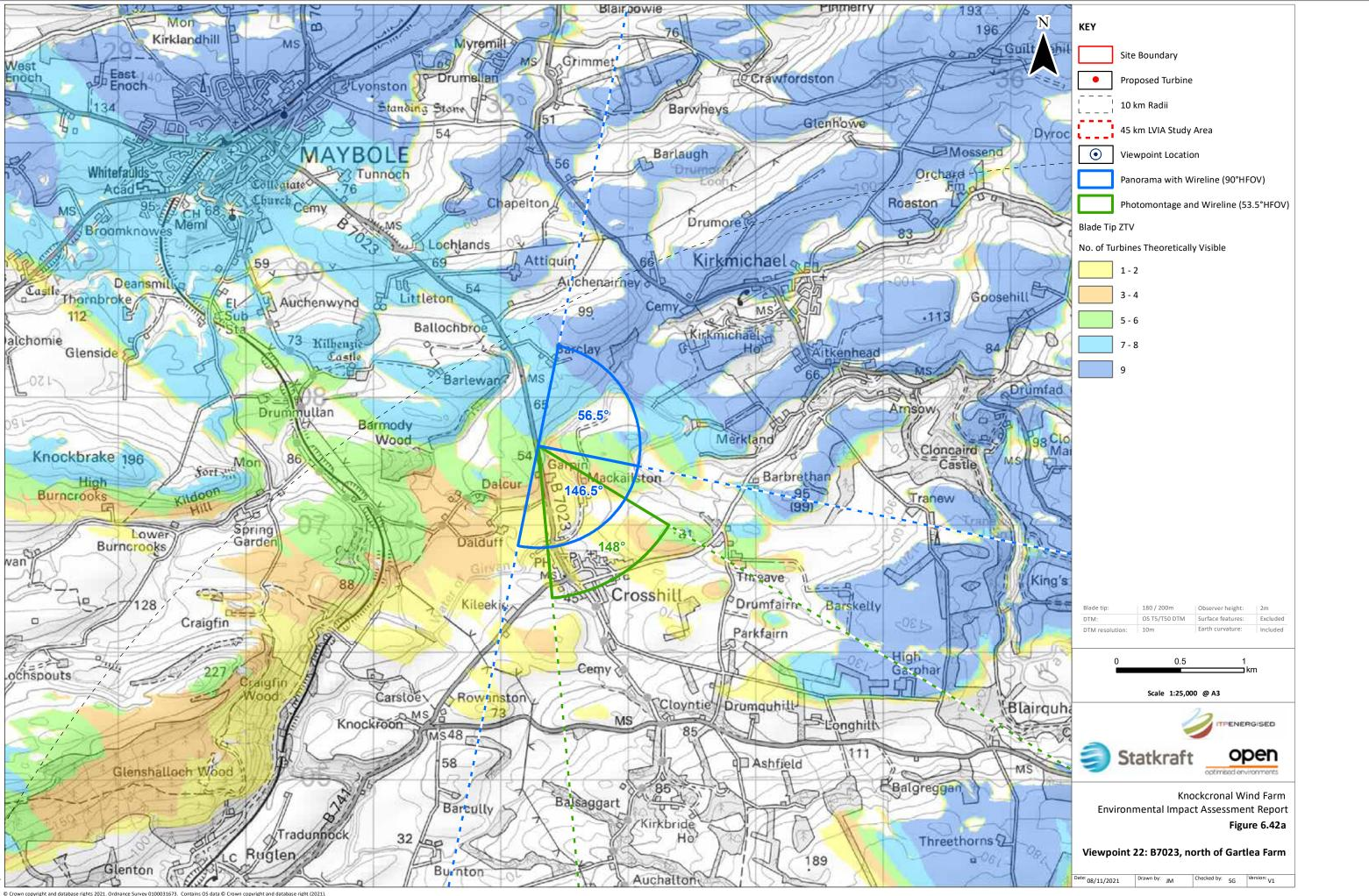
 Nearest turbine:
 5356 m

Horizontal field of view:53.5° (planar projection)Principal distance:812.5 mmPaper size:841 x 297 mm (half A1)Correct printed image size:820 x 260 mm

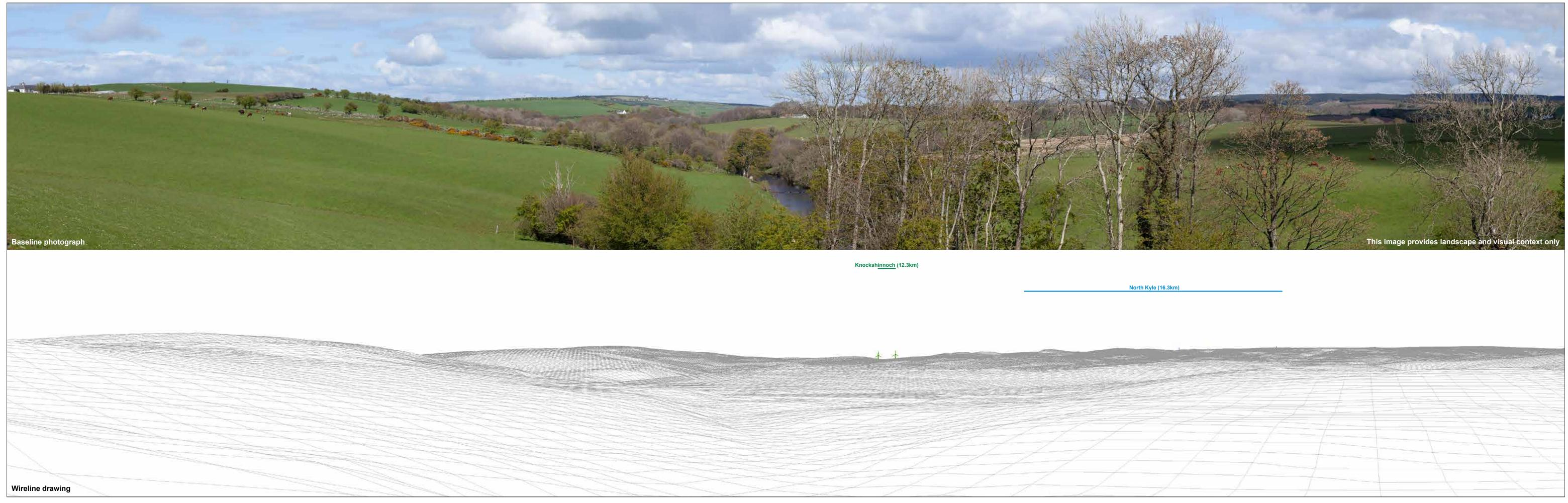
Camera:Canon EOS 5DLens:Canon EF 50mm f/1.5Camera height:1.5 mDate and time:07/05/2021 16:40

Figure 6.41f Viewpoint 21: B741 near Largs Farm Knockcronal © Crown copyright, All rights reserved (2021). Licence number 0100031673





© Crown copyright and database rights 2021. Ordnance Survey 0100031673. Contains OS data © Crown copyright and database right (2021).



OS reference: 232293 E 607622 N Eye level:54.9 mAODirection of view:56.5°Nearest turbine:9144 m 54.9 mAOD

Horizontal field of view: Principal distance: Paper size: Correct printed image size: 820 x 130 mm

90° (cylindrical projection) 522 mm 841 x 297 mm (half A1)

Canon EOS 5D Camera: Canon EF 50mm f/1.5 Lens: Camera height: 1.5 m Date and time: 07/05/2021 15:20

Figure 6.42b Viewpoint 22: B7023 north of Gartlea Farm Knockcronal © Crown copyright, All rights reserved (2021). Licence number 0100031673



OS reference: 232293 E 607622 N 54.9 mAOD Eye level: Direction of view: 146.5° Nearest turbine: 9144 m

Horizontal field of view: 90° (cylindrical projection) Principal distance: Paper size: Correct printed image size: 820 x 130 mm

522 mm 841 x 297 mm (half A1)

Canon EOS 5D Canon EF 50mm f/1.5 Camera: Lens: Camera height: 1.5 m Date and time: 07/05/2021 15:20

Figure 6.42c Viewpoint 22: B7023 north of Gartlea Farm Knockcronal

© Crown copyright, All rights reserved (2021). Licence number 0100031673

Wireline drawing

 OS reference:
 232293 E 607622 N

 Eye level:
 54.9 mAOD

 Direction of view:
 148°

 Nearest turbine:
 9144 m

Horizontal field of view:53.5° (planar projection)Principal distance:812.5 mm Principal distance:812.5 mmPaper size:841 x 297 mm (half A1)Correct printed image size:820 x 260 mm

Camera:Canon EOS 5DLens:Canon EF 50mm f/1.5Camera height:1.5 mDate and time:07/05/2021 15:20




Figure 6.42d Viewpoint 22: B7023 north of Gartlea Farm Knockcronal © Crown copyright, All rights reserved (2021). Licence number 0100031673



 OS reference:
 232293 E 607622 N

 Eye level:
 54.9 mAOD

 Direction of view:
 148°

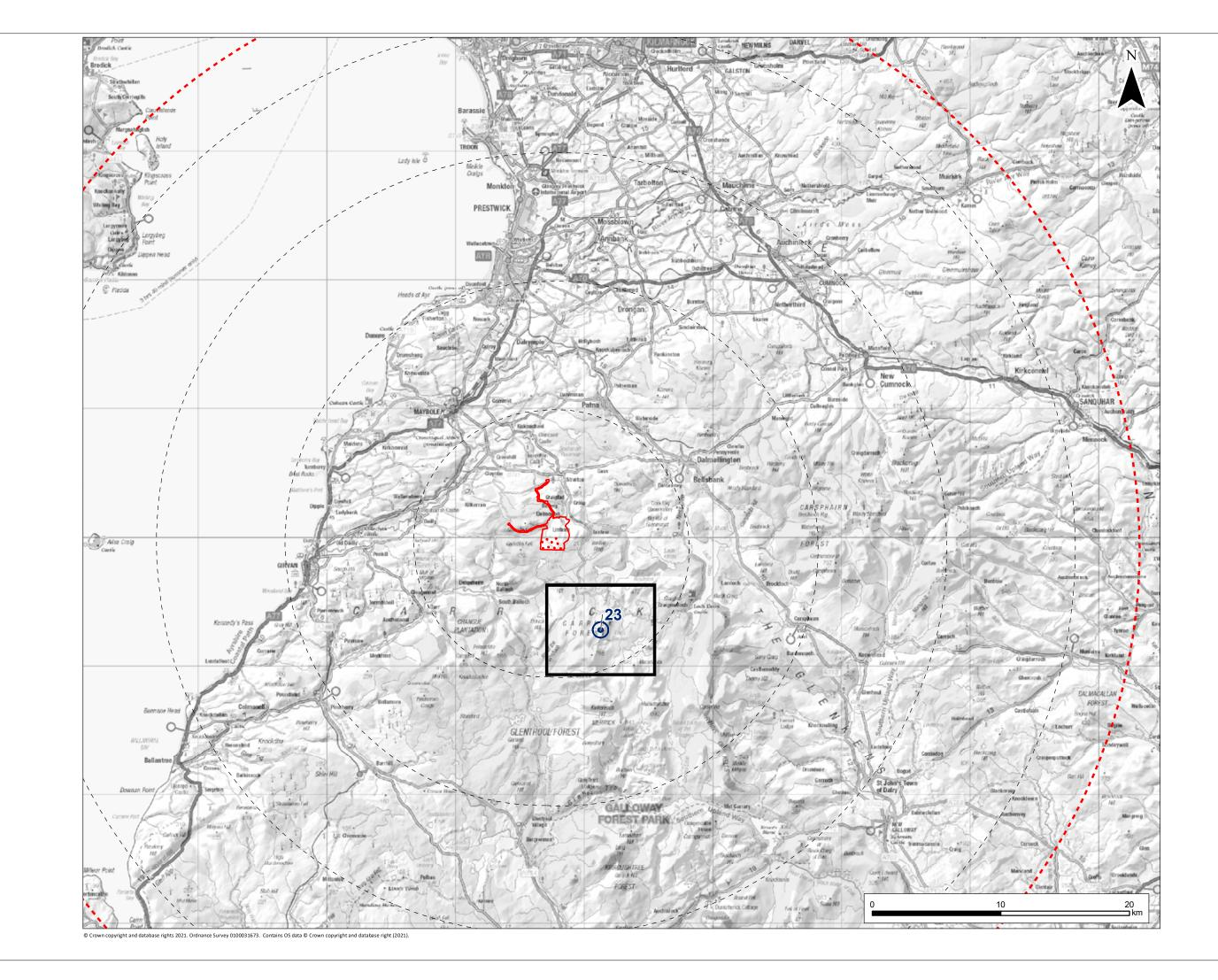
 Nearest turbine:
 9144 m

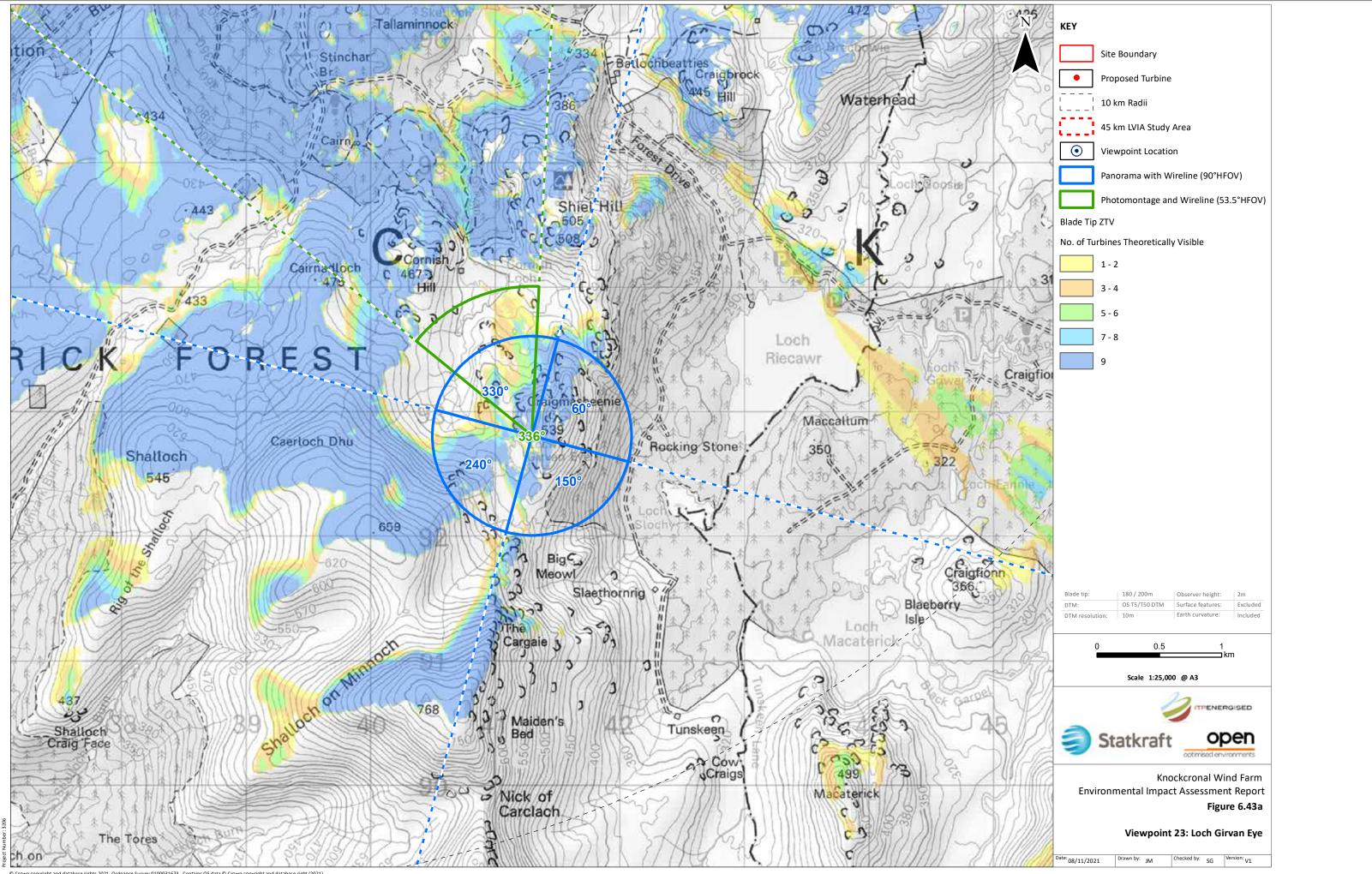
Horizontal field of view: 53.5° (planar projection) Principal distance: Paper size: Correct printed image size: 820 x 260 mm

812.5 mm 841 x 297 mm (half A1)


Canon EOS 5D Camera: Lens: Canon EF 50mm f/1.5 Camera height: 1.5 m Date and time: 07/05/2021 15:20

Figure 6.42e Viewpoint 22: B7023 north of Gartlea Farm Knockcronal © Crown copyright, All rights reserved (2021). Licence number 0100031673





© Crown copyright and database rights 2021. Ordnance Survey 0100031673. Contains OS data © Crown copyright and database right (2021).



OS reference: 241294 E 592807 N Eye level: Direction of view: 330° Nearest turbine: 7040 m

494.5 mAOD

Horizontal field of view: 90° (cylindrical projection) Principal distance: Paper size: Correct printed image size: 820 x 130 mm

522 mm 841 x 297 mm (half A1)

Canon EOS 6D Camera: Lens: Canon EF 50mm f/1.6 Camera height: 5 m Date and time: 27/08/2021 14:30

Figure 6.43b Viewpoint 23: Loch Girvan Eye Knockcronal © Crown copyright, All rights reserved (2021). Licence number 0100031673

	The Aller
	All The states of the
	THE PARTY OF THE PARTY OF
	States and the second second
Contraction of the second states and	
	the second s
Baseline photograph	
Wireline drawing	

 OS reference:
 241294 E 592807 N

 Eye level:
 494.5 mAOD

 Direction of view:
 60°


 Nearest turbine:
 7040 m

Horizontal field of view:90° (cylindrical projection)Principal distance:522 mmPaper size:841 x 297 mm (half A1) Correct printed image size: 820 x 130 mm

Camera:Canon EOS 6DLens:Canon EF 50mm f/1.6Camera height:5 mDate and time:27/08/2021 14:30



Figure 6.43c Viewpoint 23: Loch Girvan Eye Knockcronal © Crown copyright, All rights reserved (2021). Licence number 0100031673



 OS reference:
 241294 E 592807 N

 Eye level:
 494.5 mAOD

 Direction of view:
 150°

 Nearest turbine:
 7040 m

Horizontal field of view:90° (cylindrical projection)Principal distance:522 mmPaper size:841 x 297 mm (half A1) Correct printed image size: 820 x 130 mm

Camera:Canon EOS 6DLens:Canon EF 50mm f/1.6Camera height:5 mDate and time:27/08/2021 14:30



 OS reference:
 241294 E 592807 N

 Eye level:
 494.5 mAOD

 Direction of view:
 240°

 Nearest turbine:
 7040 m

Horizontal field of view:90° (cylindrical projection)Principal distance:522 mmPaper size:841 x 297 mm (half A1) Correct printed image size: 820 x 130 mm

Camera:Canon EOS 6DLens:Canon EF 50mm f/1.6Camera height:5 mDate and time:27/08/2021 14:30

Figure 6.43e Viewpoint 23: Loch Girvan Eye Knockcronal © Crown copyright, All rights reserved (2021). Licence number 0100031673

		* * *

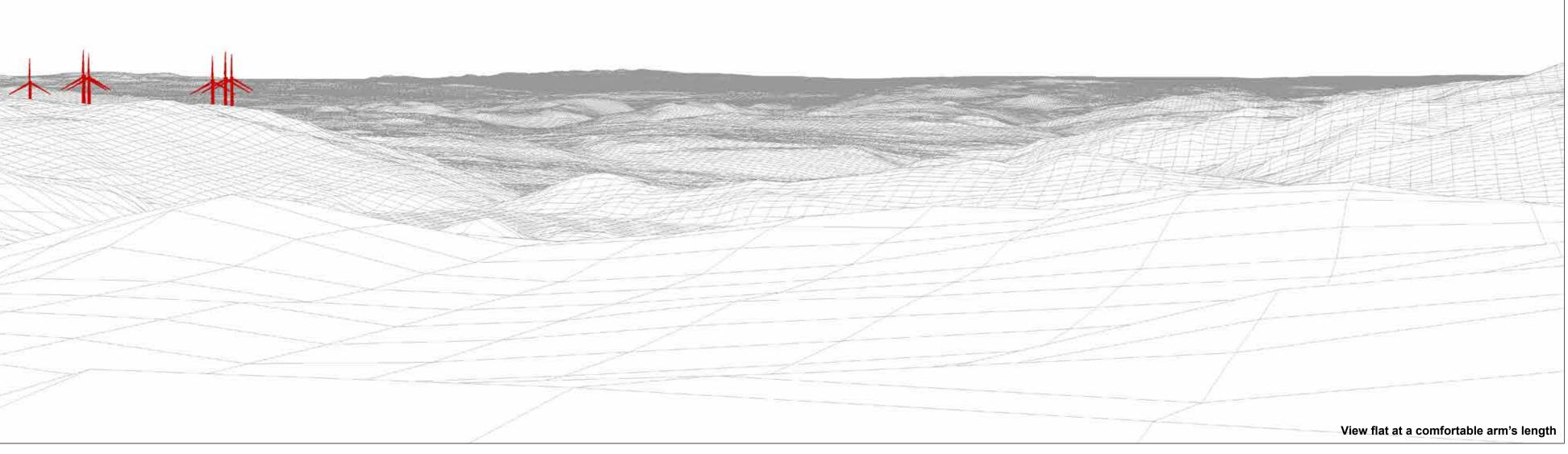


Figure 6.43f Viewpoint 23: Loch Girvan Eye Knockcronal © Crown copyright, All rights reserved (2021). Licence number 0100031673



 OS reference:
 241294 E 592807 N

 Eye level:
 494.5 mAOD

 Direction of view:
 336°

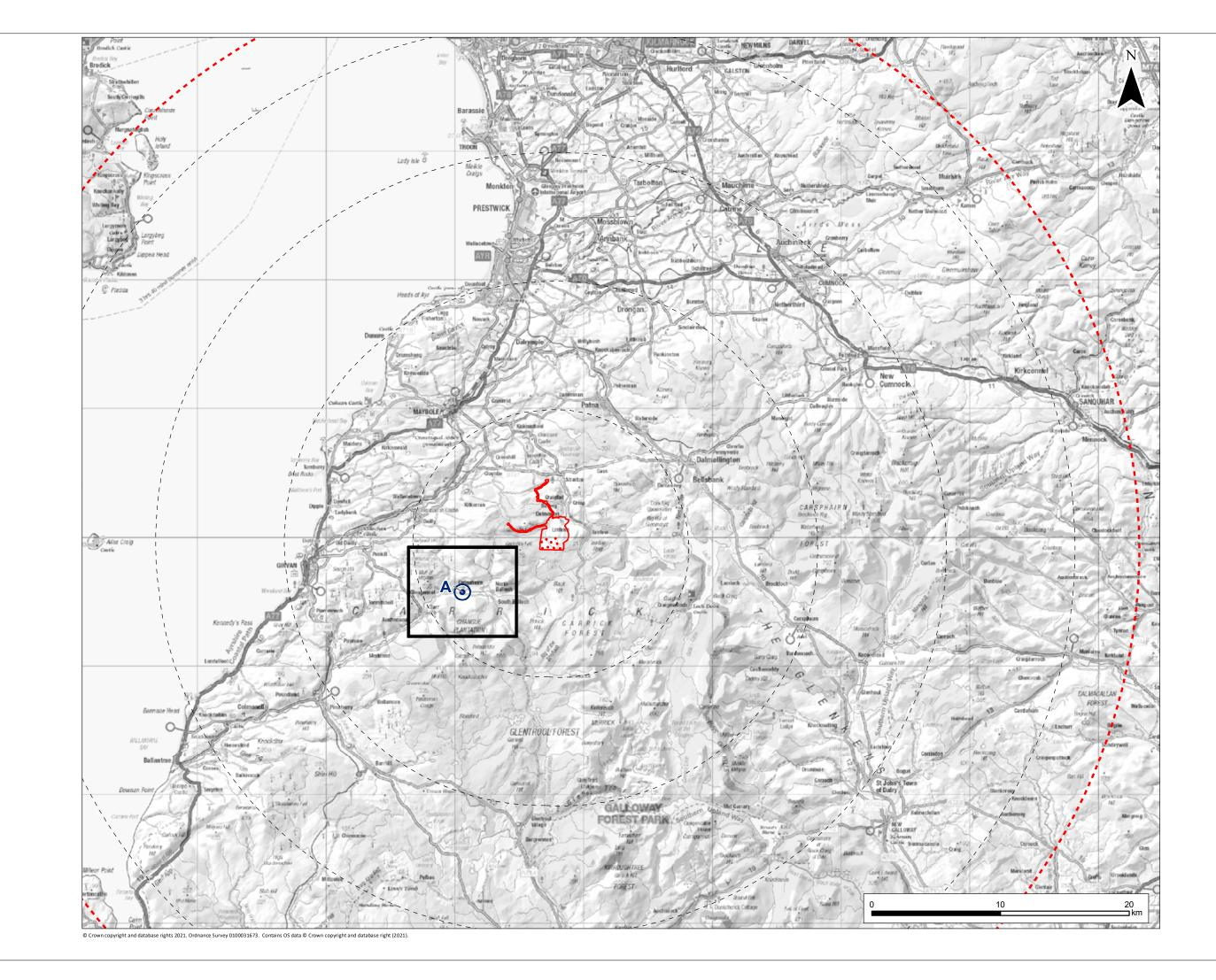
 Nearest turbine:
 7040 m

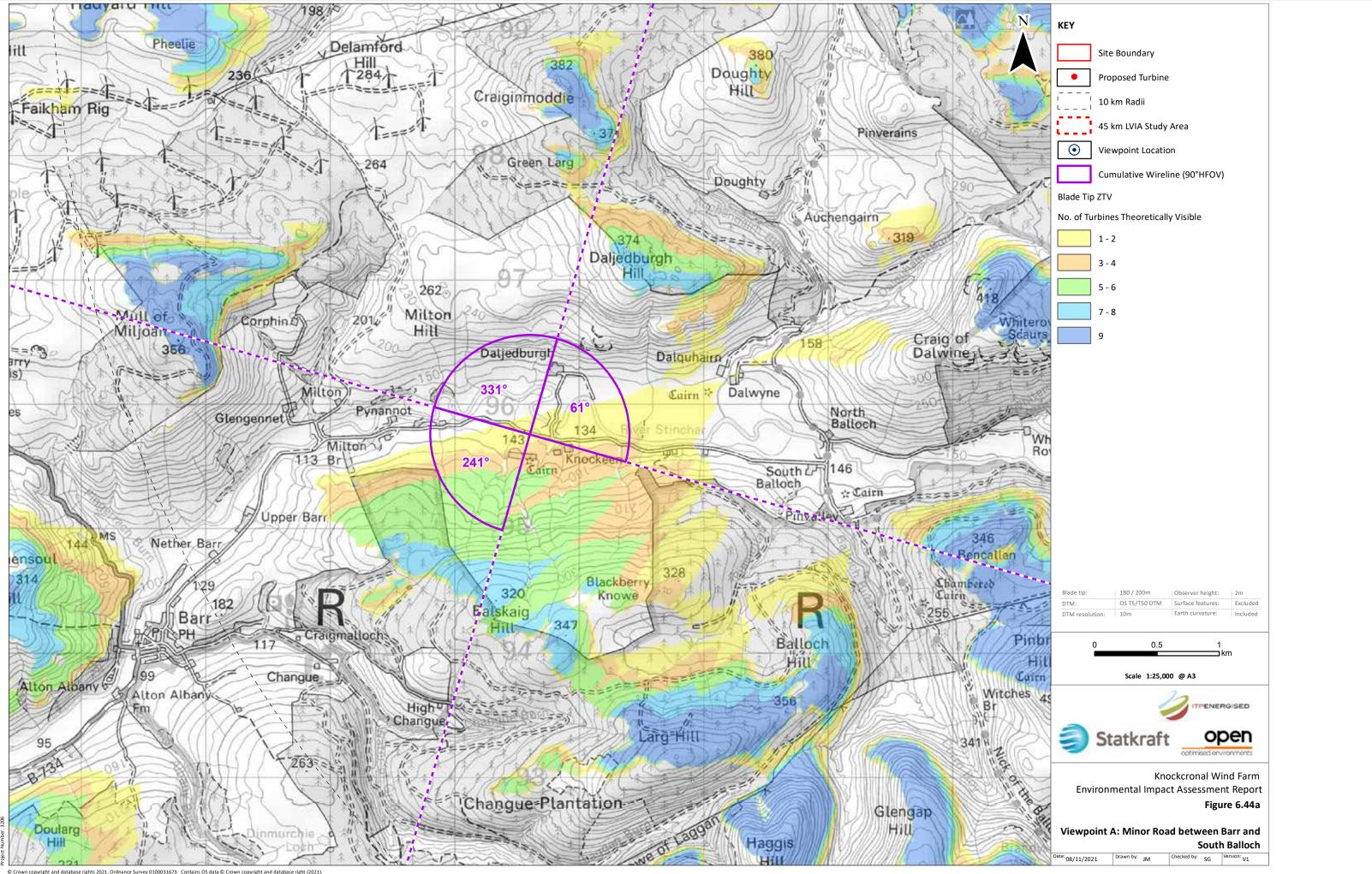
Horizontal field of view:53.5° (planar projection)Principal distance:812.5 mmPaper size:841 x 297 mm (half A1) Principal distance:812.5 mmPaper size:841 x 297 mm (half A1)Correct printed image size:820 x 260 mm

Camera:Canon EOS 6DLens:Canon EF 50mm f/1.6Camera height:5 mDate and time:27/08/2021 14:30

View off-centered to show Dersalloch Wind Farm

Figure 6.43g Viewpoint 23: Loch Girvan Eye Knockcronal © Crown copyright, All rights reserved (2021). Licence number 0100031673





© Crown copyright and database rights 2021. Ordnance Survey 0100031673. Contains OS data © Crown copyright and database right (2021).

Wireline drawing	
5	

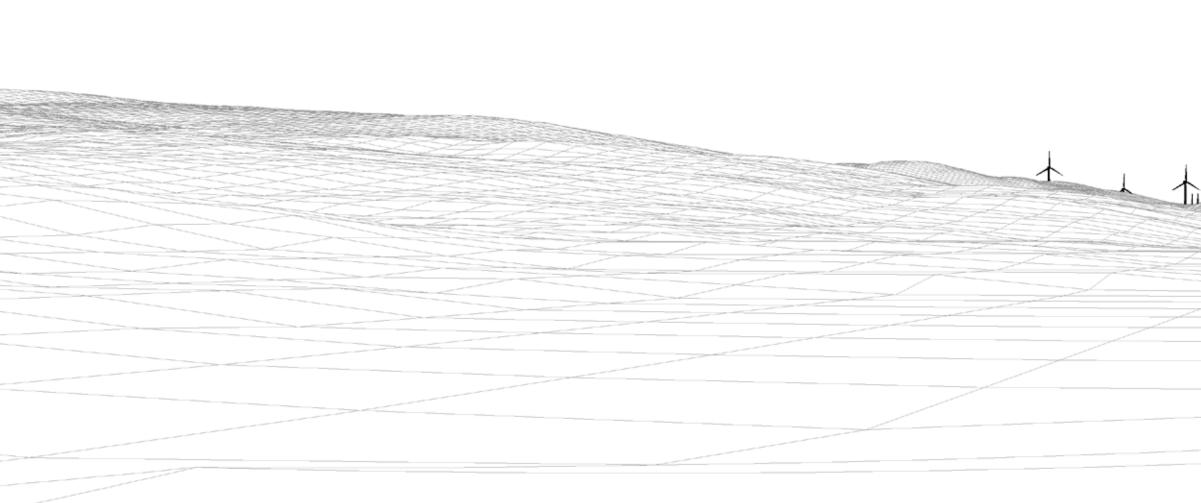
 OS reference:
 230603 E 595759 N

 Eye level:
 144.3 mAOD

 Direction of view:
 241°

 Nearest turbine:
 7088 m

Horizontal field of view:90° (cylindrical projection)Principal distance:522 mmPaper size:841 x 297 mm (half A1)Correct printed image size:820 x 130 mm



Hadyard Hill (2.6km)

Figure 6.44b Viewpoint A: Minor Road between Barr and South Balloch Knockcronal

Hadyard Hill (2.6km) Wireline drawing

 OS reference:
 230603 E 595759 N

 Eye level:
 144.3 mAOD

 Direction of view:
 331°

 Nearest turbine:
 7088 m

Horizontal field of view:90° (cylindrical projection)Principal distance:522 mmPaper size:841 x 297 mm (half A1)Correct printed image size:820 x 130 mm

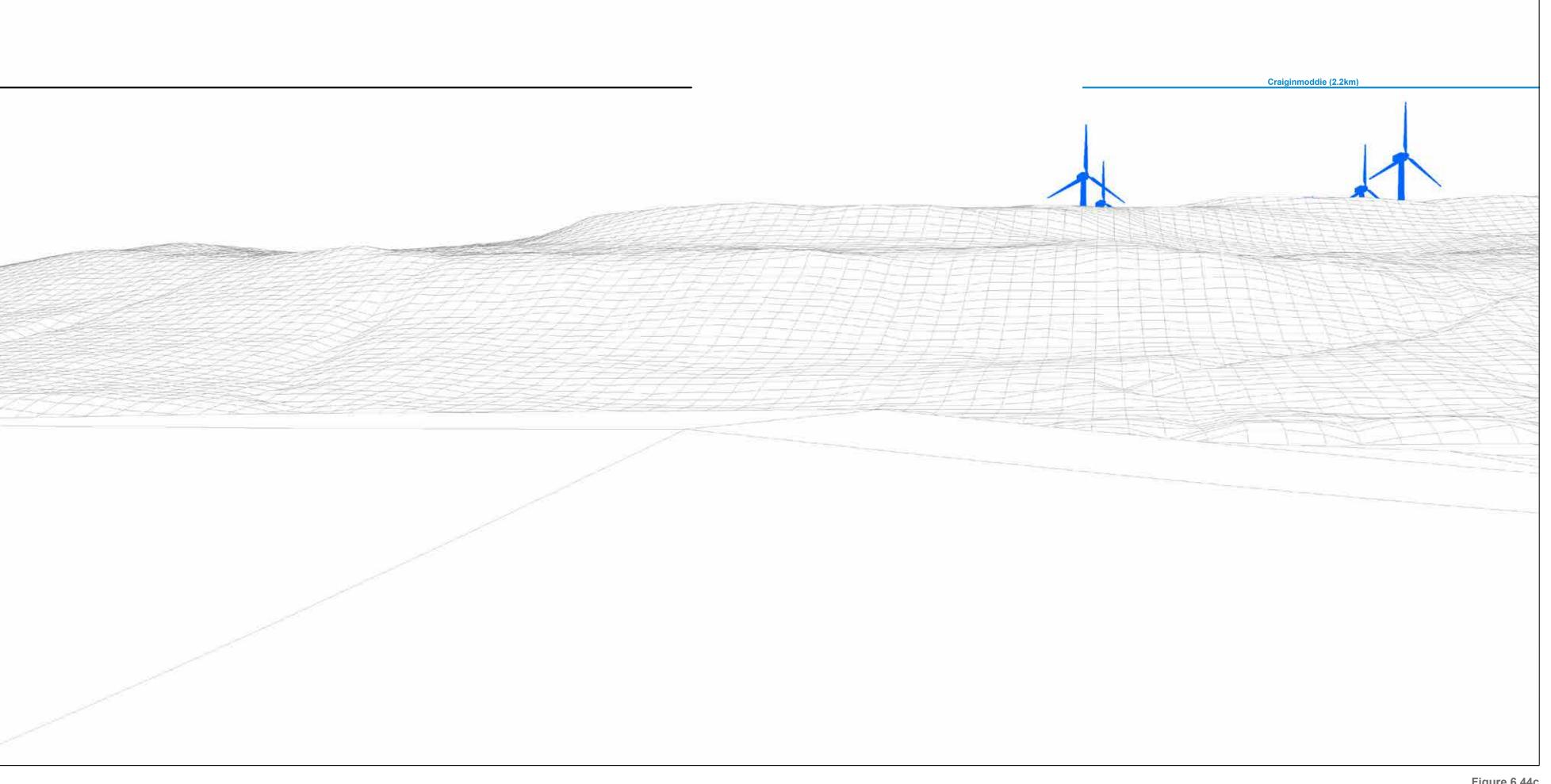


Figure 6.44c Viewpoint A: Minor Road between Barr and South Balloch Craiginmoddie (2.2km)

and the second second

Wireline drawing

 OS reference:
 230603 E 595759 N

 Eye level:
 144.3 mAOD

 Direction of view:
 61°

 Nearest turbine:
 7088m

Horizontal field of view:90° (cylindrical projection)Principal distance:522 mmPaper size:841 x 297 mm (half A1)Correct printed image size:820 x 130 mm




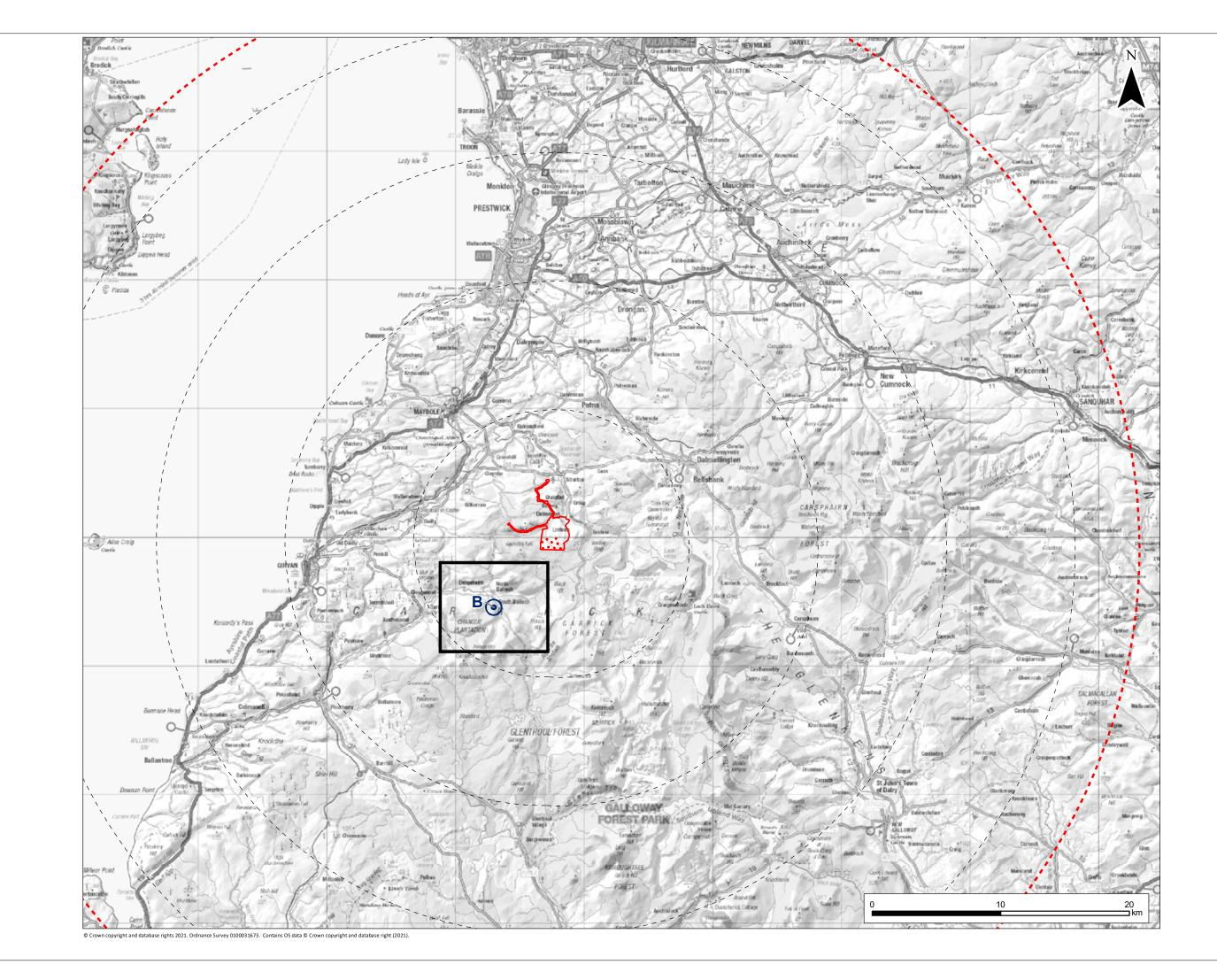
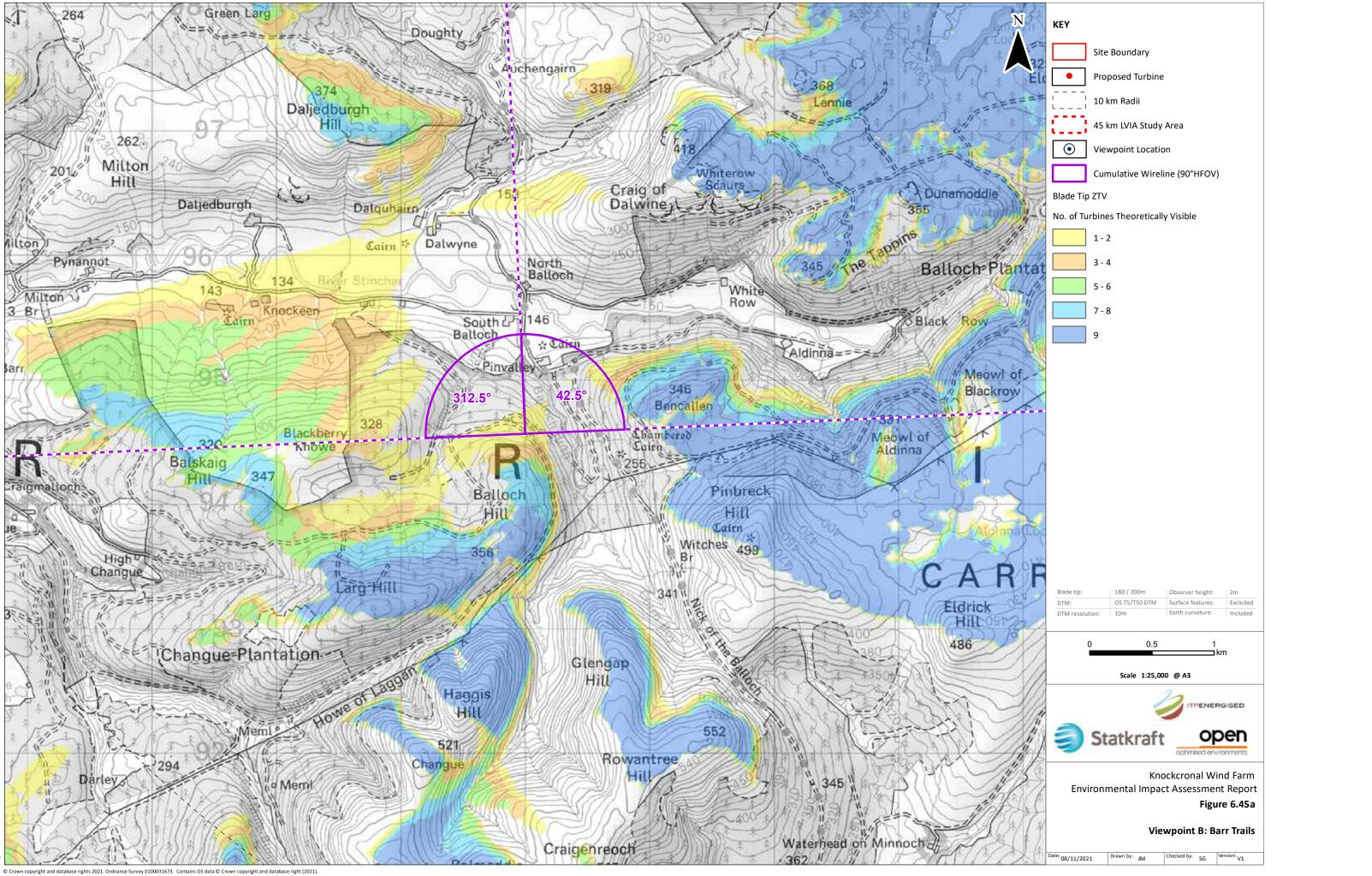


Figure 6.44d Viewpoint A: Minor Road between Barr and South Balloch Knockcronal





Hadyard Hill (4.9km) Wireline drawing

OS reference: 232999 E 594568 N Eye level: 255.5 mAOD

Direction of view: 312.5° Nearest turbine: 5977 m

Horizontal field of view: 90° (cylindrical projection) 522 mm 841 x 297 mm (half A1) Principal distance: Paper size: Correct printed image size: 820 x 130 mm

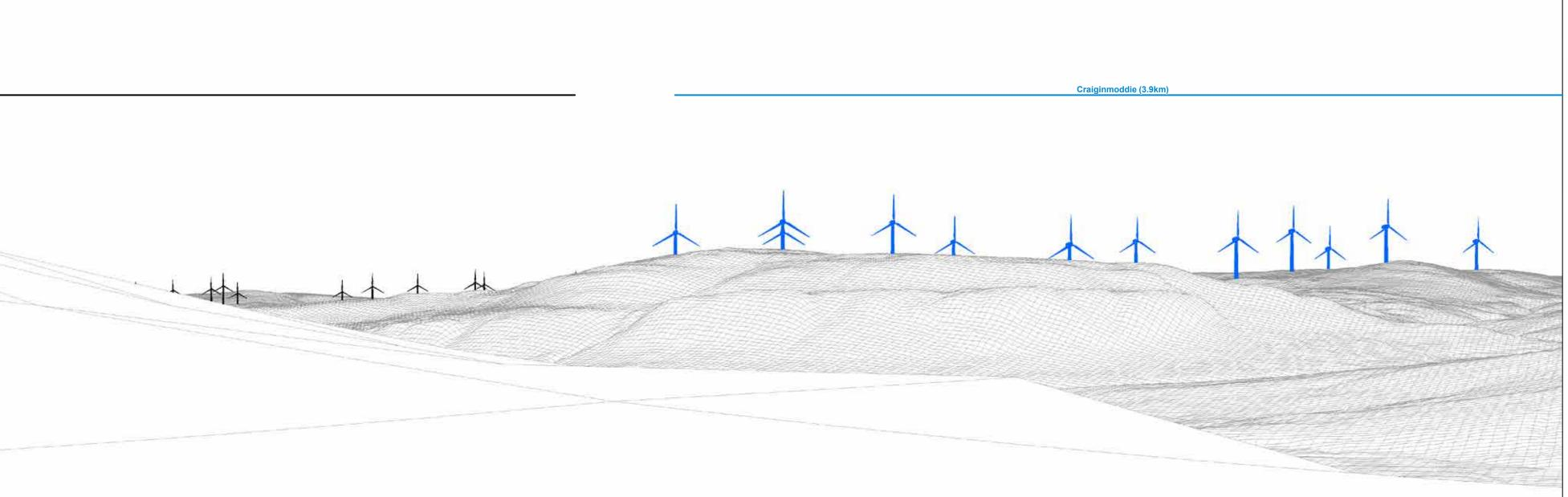



Figure 6.45b Viewpoint B: Barr Trails Knockcronal © Crown copyright, All rights reserved (2021). Licence number 0100031673



 OS reference:
 232999 E 594568 N

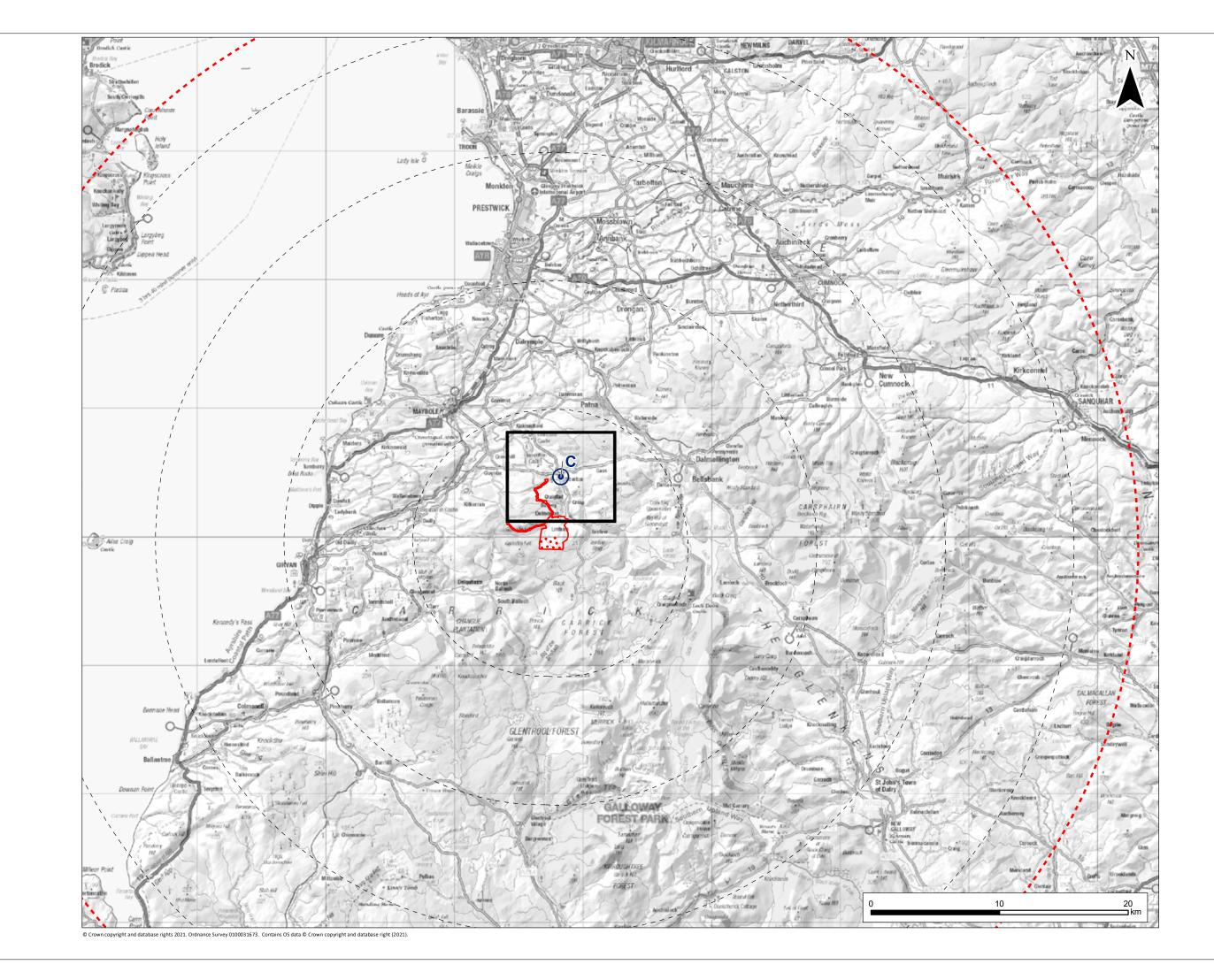
 Eye level:
 255.5 mAOD

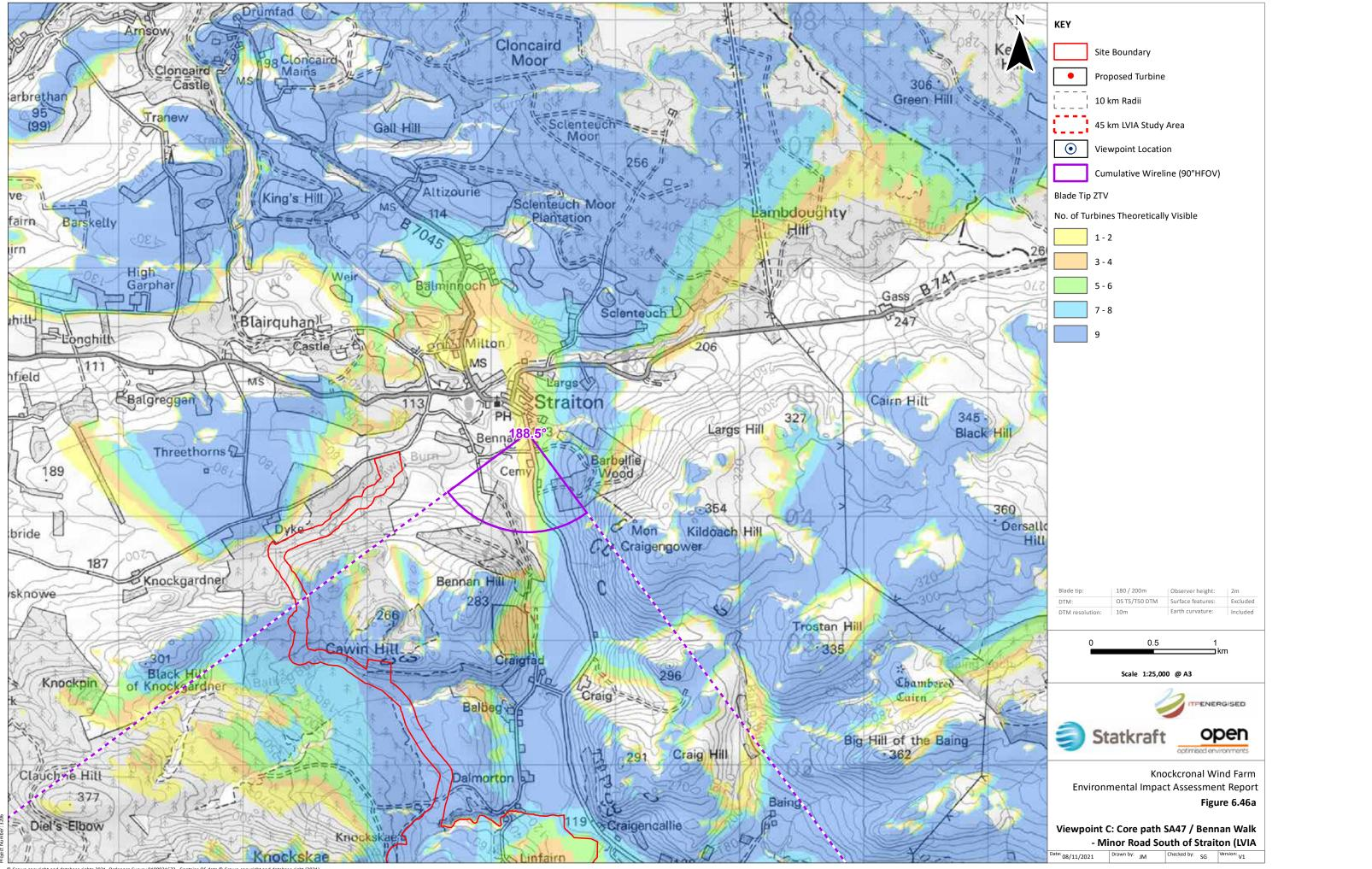
 Direction of view:
 42.5°

 Nearest turbine:
 5977 m

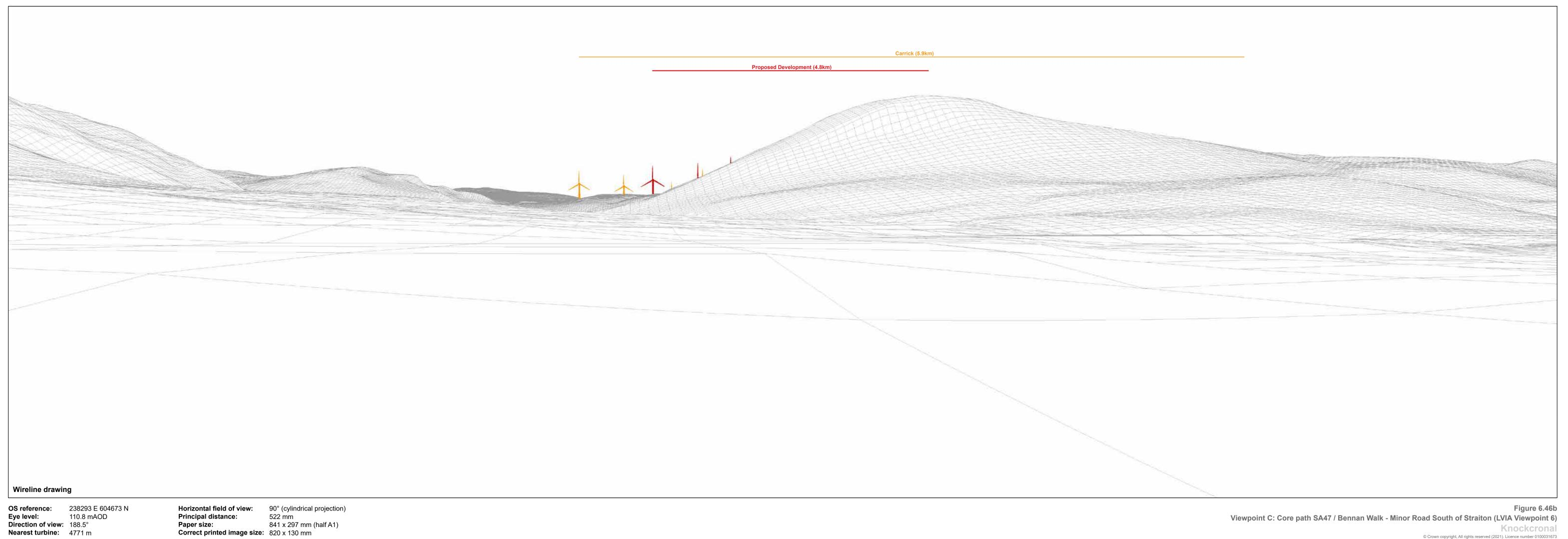
Horizontal field of view:90° (cylindrical projection)Principal distance:522 mmPaper size:841 x 297 mm (half A1)Correct printed image size:820 x 130 mm

Knockcronal © Crown copyright, All rights reserved (2021). Licence number 0100031673

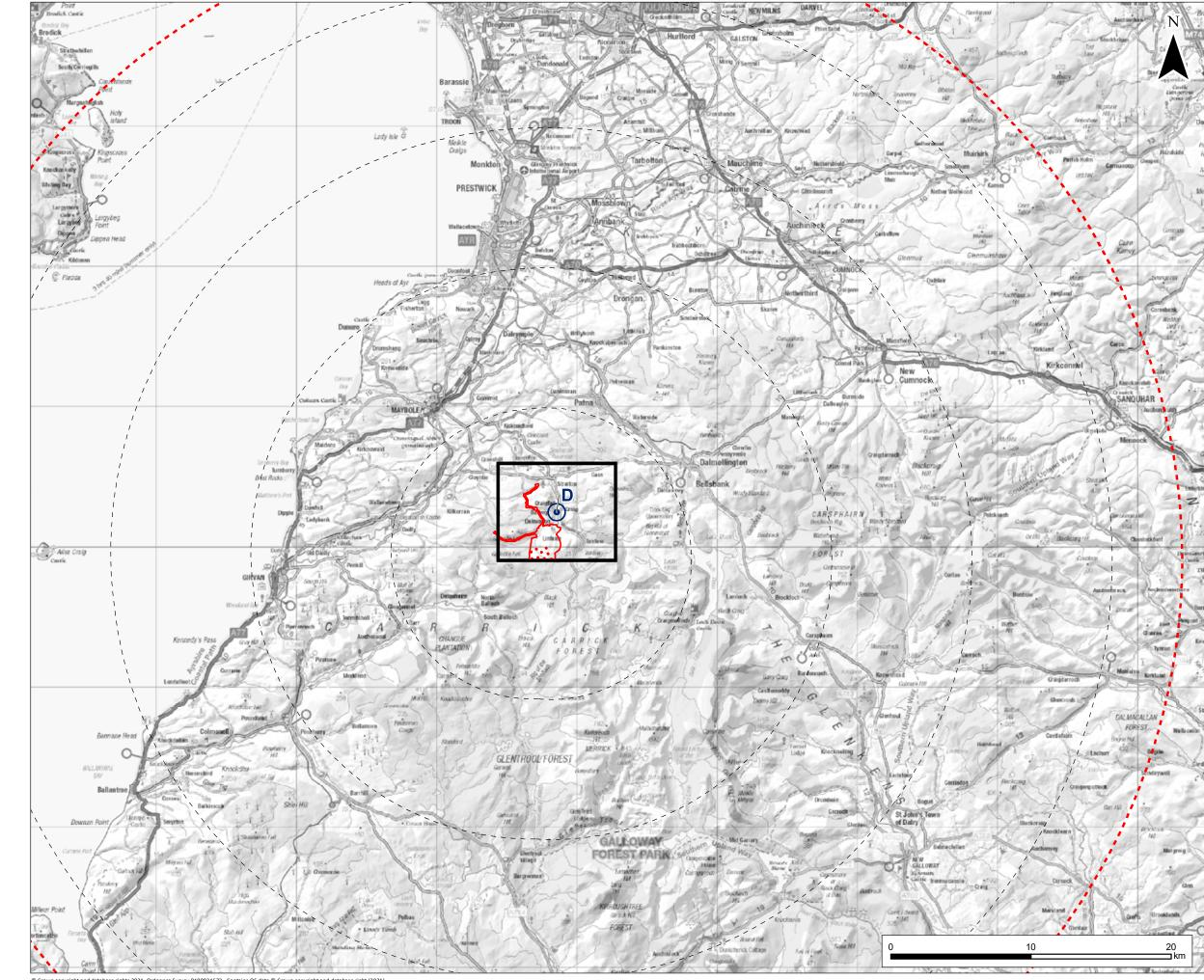




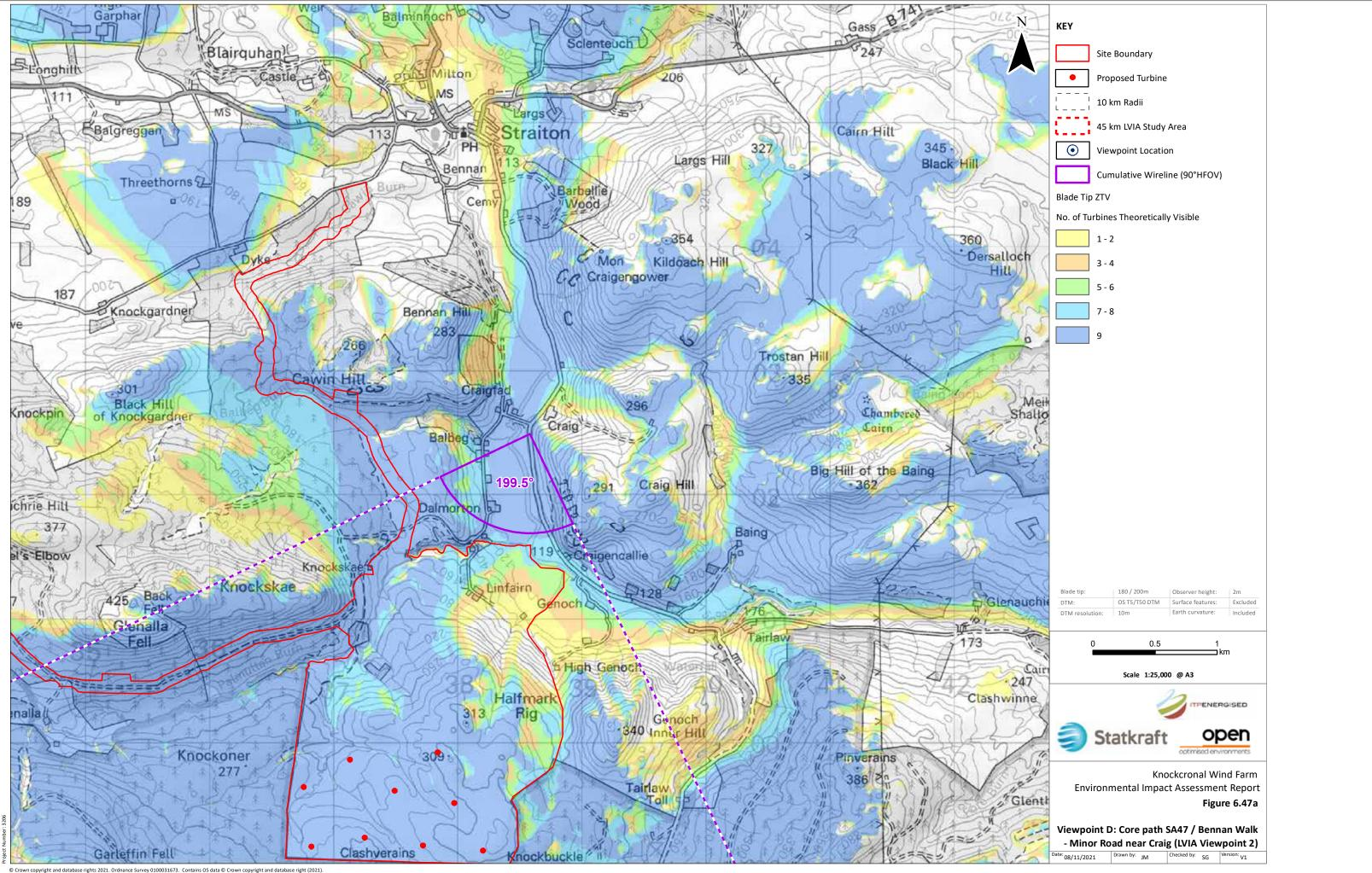
[©] Crown copyright and database rights 2021. Ordnance Survey 0100031673. Contains OS data © Crown copyright and database right (2021).




Horizontal field of view:90° (cylindrical projection)Principal distance:522 mmPaper size:841 x 297 mm (half A1)Correct printed image size:820 x 130 mm



© Crown copyright and database rights 2021. Ordnance Survey 0100031673. Contains OS data © Crown copyright and database right (2021).





 OS reference:
 238581 E 602491 N

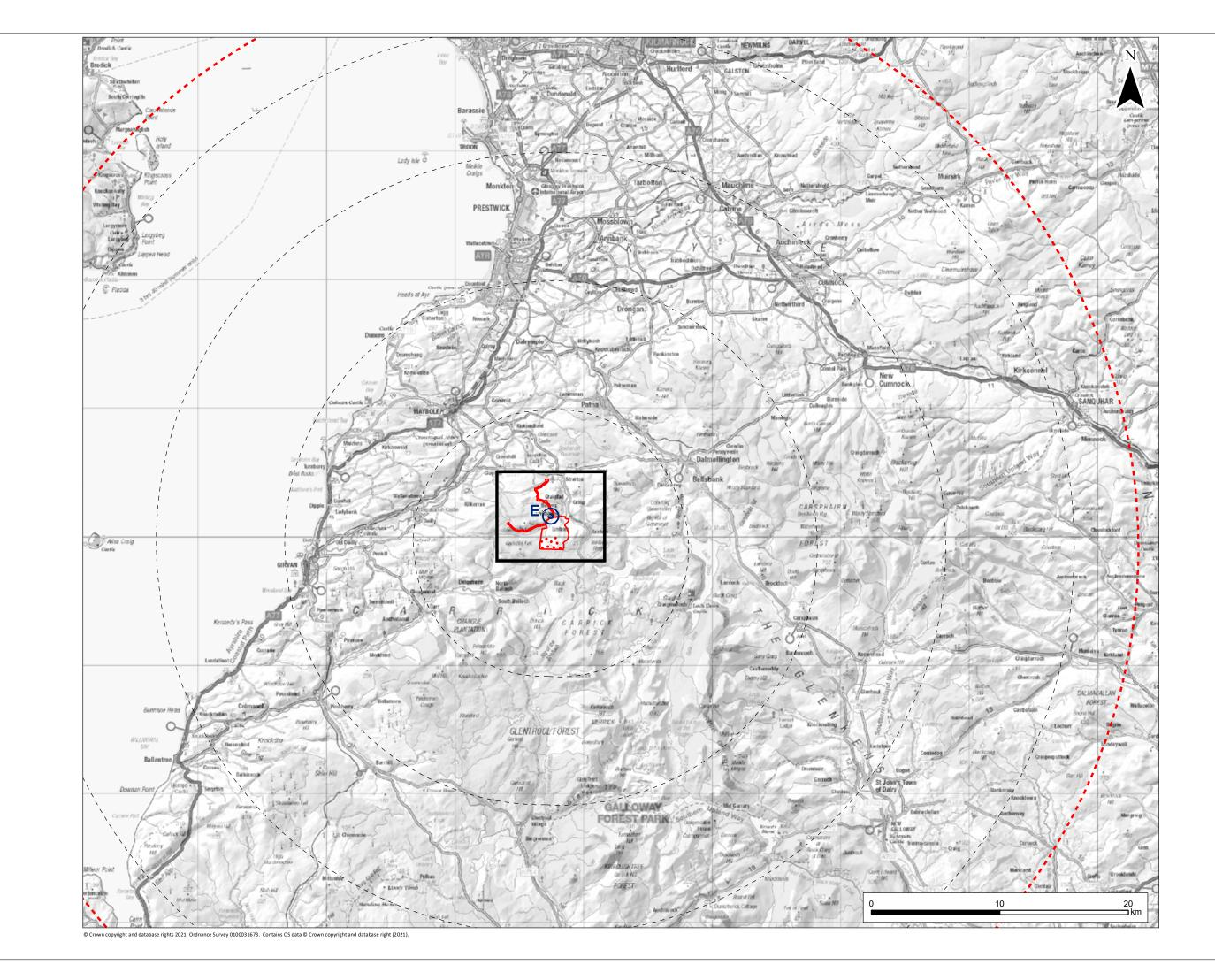
 Eye level:
 126.4 mAOD

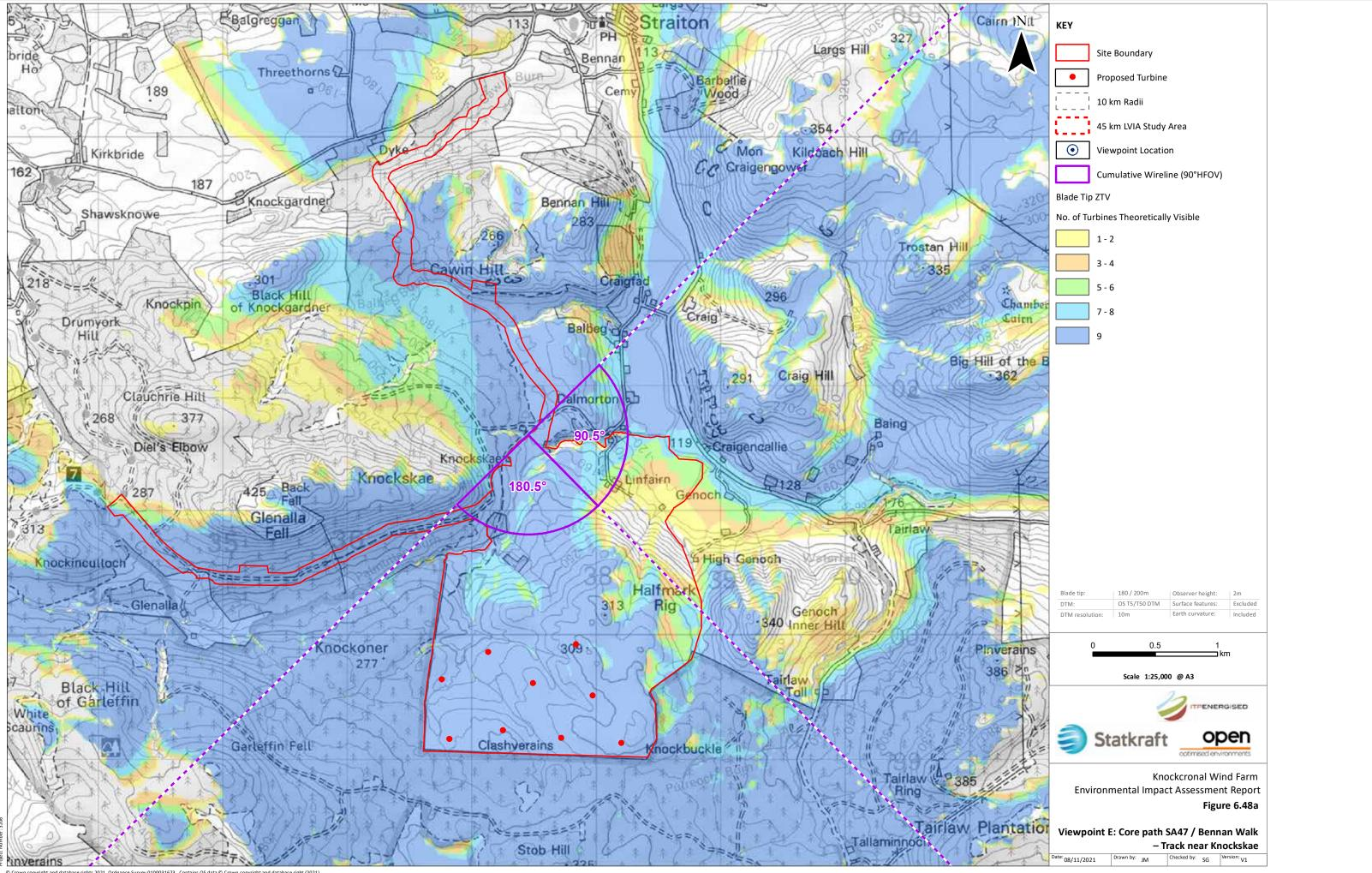
 Direction of view:
 199.5°

 Nearest turbine:
 2673 m

Horizontal field of view:90° (cylindrical projection)Principal distance:522 mmPaper size:841 x 297 mm (half A1) Correct printed image size: 820 x 130 mm

Figure 6.47b Viewpoint D: Core path SA47 / Bennan Walk - Minor Road near Craig (LVIA Viewpoint 2)





© Crown copyright and database rights 2021. Ordnance Survey 0100031673. Contains OS data © Crown copyright and database right (2021).

Dersalloch (3.5km) Wireline drawing

 OS reference:
 237453 E 601607 N

 Eye level:
 171.6 mAOD

 Direction of view:
 90.5°

 Nearest turbine:
 1727 m

Horizontal field of view:90° (cylindrical projection)Principal distance:522 mmPaper size:841 x 297 mm (half A1)Correct printed image size:820 x 130 mm





Figure 6.48b Viewpoint E: Core path SA47 / Bennan Walk – Track near Knockskae



 OS reference:
 237453 E 601607 N

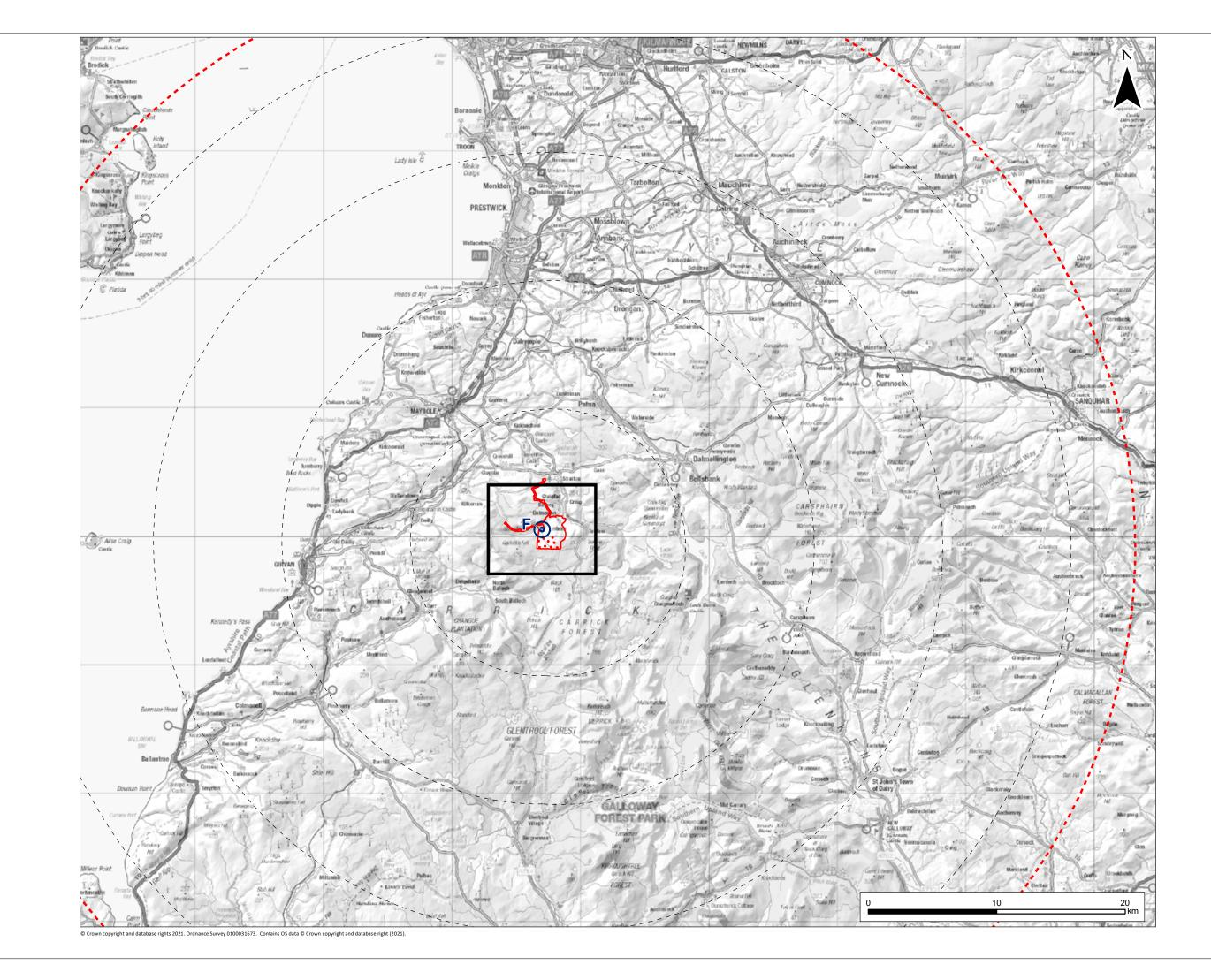
 Eye level:
 171.6 mAOD

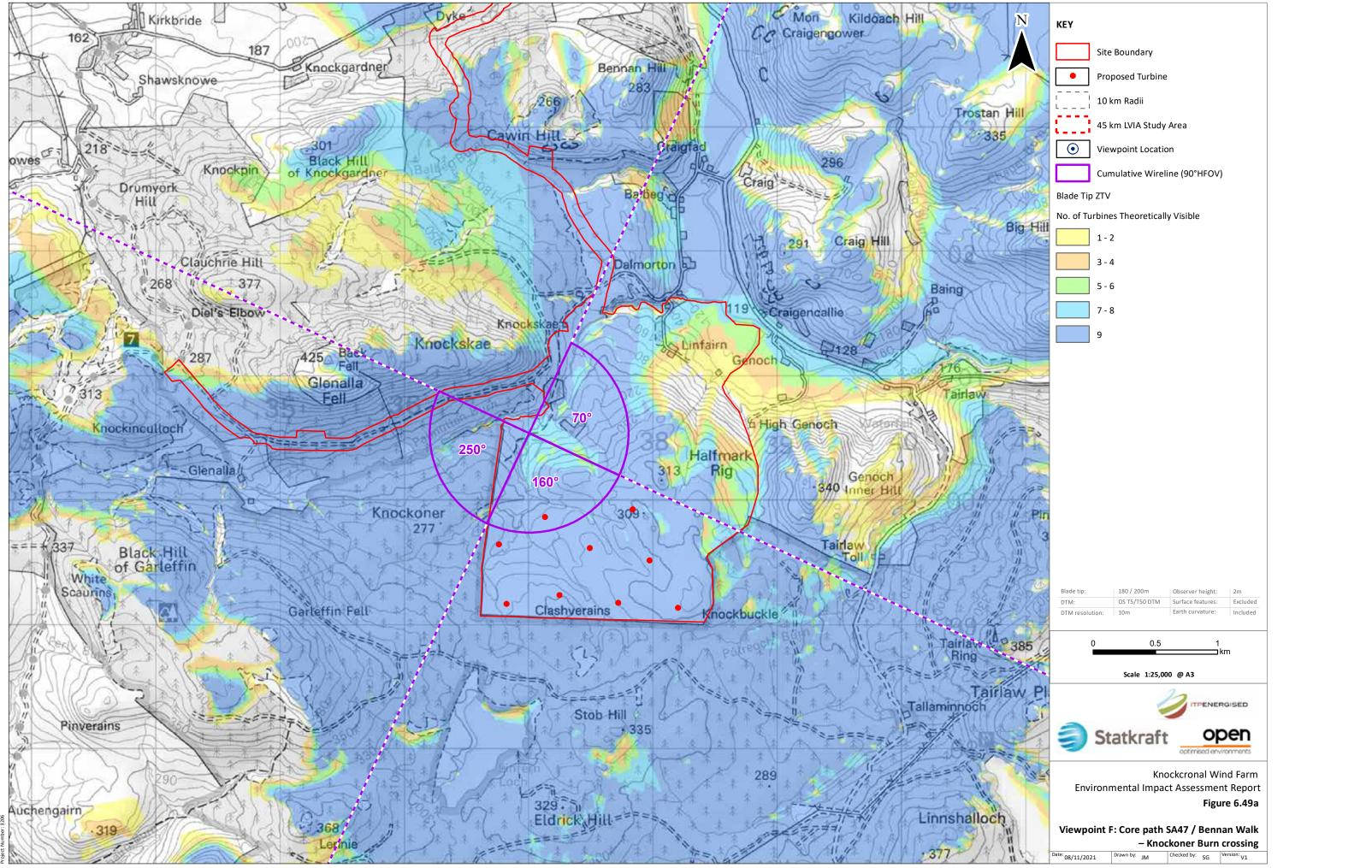
 Direction of view:
 180.5°

 Nearest turbine:
 1727 m


Horizontal field of view:90° (cylindrical projection)Principal distance:522 mmPaper size:841 x 297 mm (half A1) Correct printed image size: 820 x 130 mm

Figure 6.48c Viewpoint E: Core path SA47 / Bennan Walk – Track near Knockskae Knockcronal © Crown copyright, All rights reserved (2021). Licence number 0100031673





[©] Crown copyright and database rights 2021. Ordnance Survey 0100031673. Contains OS data © Crown copyright and database right (2021).



 OS reference:
 237003 E 600538 N


 Eye level:
 204.2 mAOD

 Direction of view:
 70°

 Nearest turbine:
 687 m

Horizontal field of view:90° (cylindrical projection)Principal distance:522 mmPaper size:841 x 297 mm (half A1)Correct printed image size:820 x 130 mm

Figure 6.49b Viewpoint F: Core path SA47 / Bennan Walk – Knockoner Burn crossing Knockcronal



 OS reference:
 237003 E 600538 N

 Eye level:
 204.2 mAOD

 Direction of view:
 160°

 Nearest turbine:
 687 m

Horizontal field of view:90° (cylindrical projection)Principal distance:522 mmPaper size:841 x 297 mm (half A1)Correct printed image size:820 x 130 mm

Viewpoint F: Core path SA47 / Bennan Walk – Knockoner Burn crossing Knockcronal

