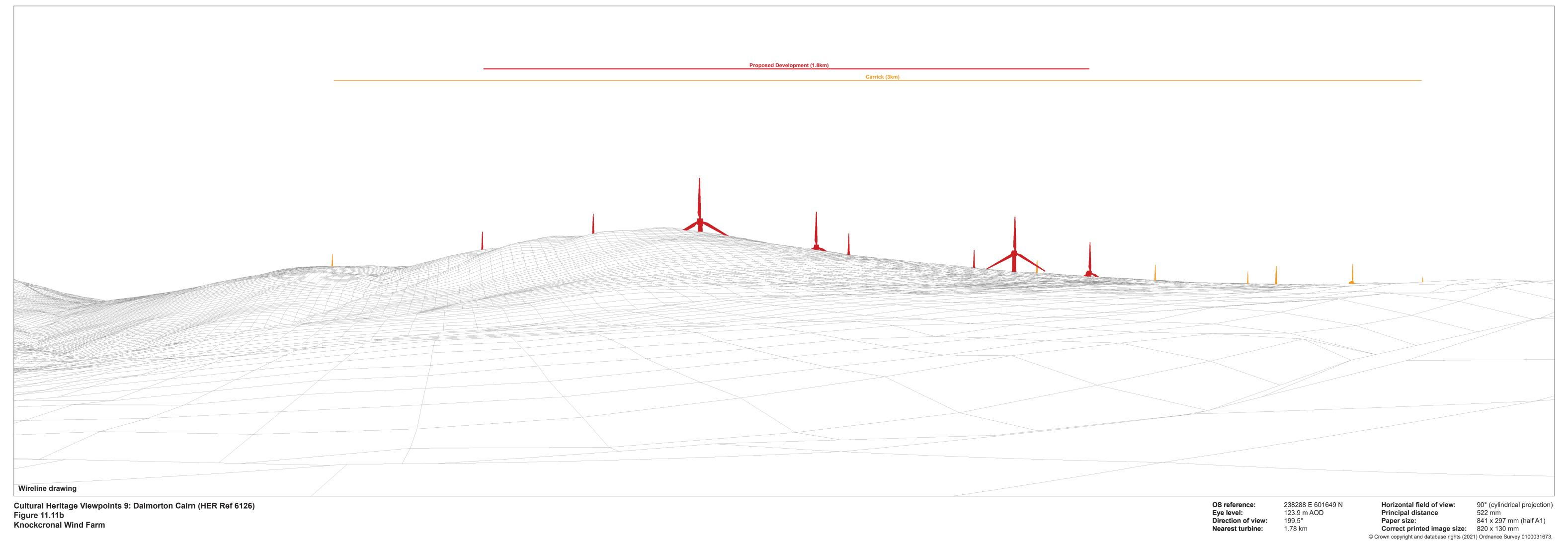


Cultural Heritage Viewpoints 9: Dalmorton Cairn (HER Ref 6126) Figure 11.11a Knockcronal Wind Farm


OS reference: 238288 E 6
Eye level: 123.9 m A6
Direction of view: 199.5°
Nearest turbine: 1.78 km

238288 E 601649 N 123.9 m AOD


Horizontal field of view: 53.5° (planar projection)
Principal distance 812.5 mm
Paper size: 841 x 297 mm (half A1)
Correct printed image size: 820 x 260 mm
© Crown copyright and database rights (2021) Ordnance Survey 0100031673.



Knockcronal Wind Farm



Cultural Heritage Viewpoints 9: Dalmorton Cairn (HER Ref 6126) Figure 11.11c Knockcronal Wind Farm




Cultural Heritage Viewpoints 9: Dalmorton Cairn (HER Ref 6126) Figure 11.11d Knockcronal Wind Farm

OS reference: 238288 E 6
Eye level: 123.9 m A6
Direction of view: 19.5°
Nearest turbine: 1.78 km

238288 E 601649 N 123.9 m AOD

Horizontal field of view: 90° (cylindrical projection)
Principal distance 522 mm
Paper size: 841 x 297 mm (half A1)
Correct printed image size: 820 x 130 mm
© Crown copyright and database rights (2021) Ordnance Survey 0100031673.



Cultural Heritage Viewpoints 9: Dalmorton Cairn (HER Ref 6126) Figure 11.11e Knockcronal Wind Farm

OS reference: 238288 E 6
Eye level: 123.9 m A6
Direction of view: 109.5°
Nearest turbine: 1.78 km

238288 E 601649 N 123.9 m AOD

Horizontal field of view: 90° (cylindrical projection)
Principal distance 522 mm
Paper size: 841 x 297 mm (half A1)
Correct printed image size: 820 x 130 mm
© Crown copyright and database rights (2021) Ordnance Survey 0100031673.