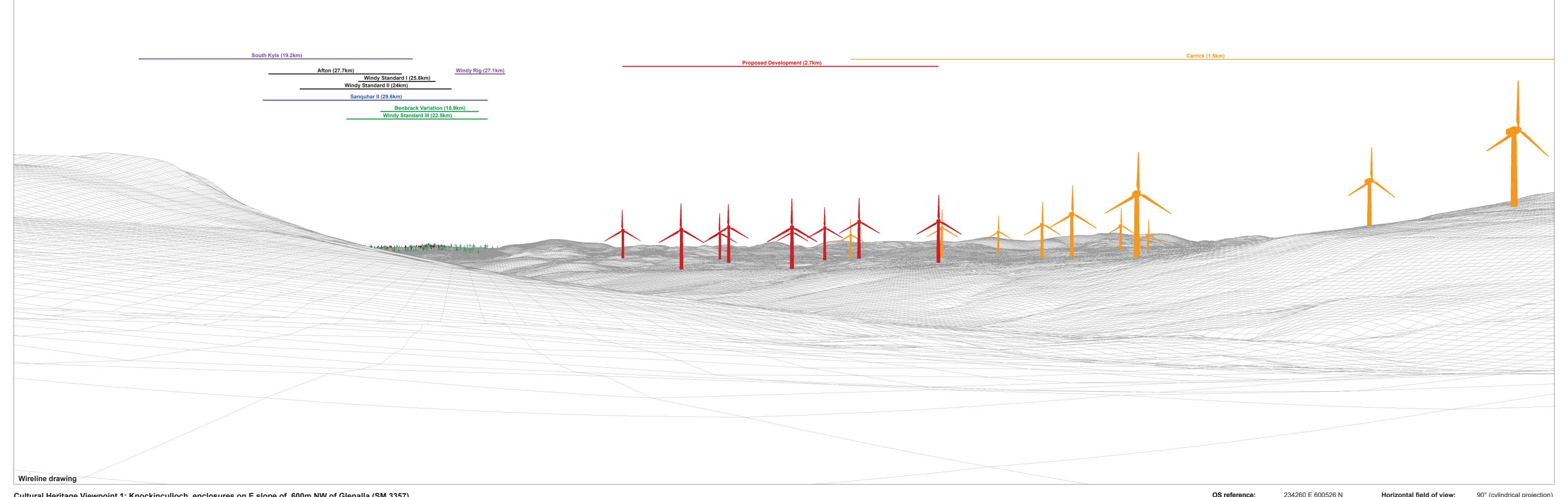


Cultural Heritage Viewpoint 1: Knockinculloch, enclosures on E slope of, 600m NW of Glenalla (SM 3357) Figure 11.3a Knockcronal Wind Farm

OS reference: 234260 E
Eye level: 301.1 m A
Direction of view: 109.0°
Nearest turbine: 2.7 km

234260 E 600526 N 301.1 m AOD

Horizontal field of view: 53.5° (planar projection)
Principal distance 812.5 mm
Paper size: 841 x 297 mm (half A1)
Correct printed image size: 820 x 260 mm
© Crown copyright and database rights (2021) Ordnance Survey 0100031673.




Cultural Heritage Viewpoint 1: Knockinculloch, enclosures on E slope of, 600m NW of Glenalla (SM 3357) Figure 11.3b Knockcronal Wind Farm

OS reference: 234260 E
Eye level: 301.1 m/
Direction of view: 109.0°
Nearest turbine: 2.7 km

234260 E 600526 N 301.1 m AOD 109.0° Horizontal field of view: 90° (cylindrical projection)
Principal distance 522 mm
Paper size: 841 x 297 mm (half A1)

Correct printed image size: 820 x 130 mm © Crown copyright and database rights (2021) Ordnance Survey 0100031673.




Cultural Heritage Viewpoint 1: Knockinculloch, enclosures on E slope of, 600m NW of Glenalla (SM 3357) Figure 11.3c Knockcronal Wind Farm

OS reference: 234260 E
Eye level: 301.1 m /
Direction of view: 199.0°
Nearest turbine: 2.7 km


234260 E 600526 N 301.1 m AOD

Horizontal field of view: 90° (cylindrical projection)
Principal distance 522 mm
Paper size: 841 x 297 mm (half A1)
Correct printed image size: 820 x 130 mm
© Crown copyright and database rights (2021) Ordnance Survey 0100031673.



Cultural Heritage Viewpoint 1: Knockinculloch, enclosures on E slope of, 600m NW of Glenalla (SM 3357) Figure 11.3d Knockcronal Wind Farm

Horizontal field of view: 90° (cylindrical projection)
Principal distance 522 mm
Paper size: 841 x 297 mm (half A1)
Correct printed image size: 820 x 130 mm
© Crown copyright and database rights (2021) Ordnance Survey 0100031673.



Cultural Heritage Viewpoint 1: Knockinculloch, enclosures on E slope of, 600m NW of Glenalla (SM 3357) Figure 11.3e Knockcronal Wind Farm

Horizontal field of view: 90° (cylindrical projection)
Principal distance 522 mm
Paper size: 841 x 297 mm (half A1)
Correct printed image size: 820 x 130 mm
© Crown copyright and database rights (2021) Ordnance Survey 0100031673.