	^
	6
	L
H-L+-FILLE	
K - + + + + + + + + + + + + + + + + + +	
Wireline drawing	

 OS reference:
 239016 E

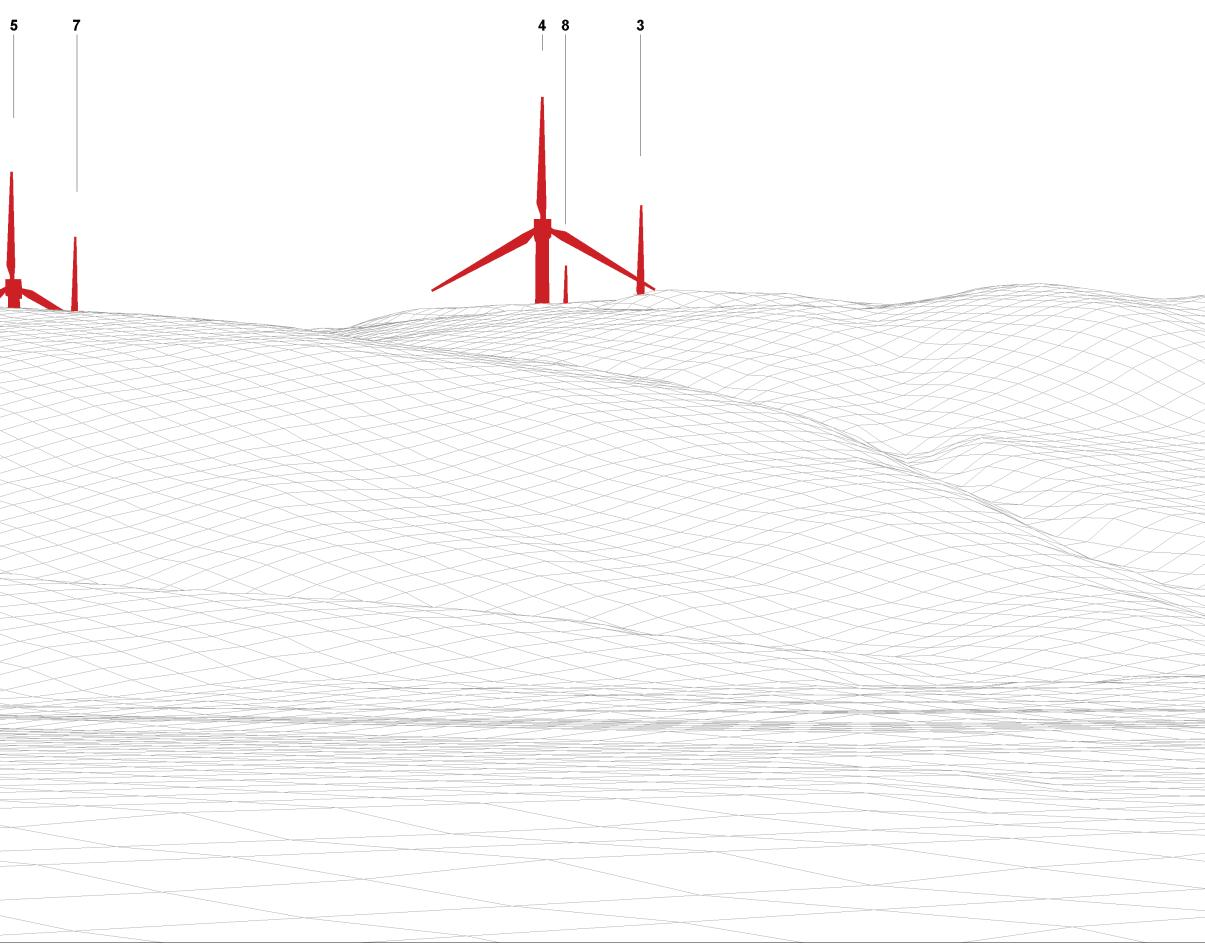
 Eye level:
 129.7 m A

 Direction of view:
 216.5°

 Nearest turbine:
 1.86 km

239016 E 601365 N 129.7 m AOD

Horizontal field of view:53.5° (planar projection)Principal distance812.5 mmPaper size:841 x 297 mmCorrect printed image size:820 x 260 mm

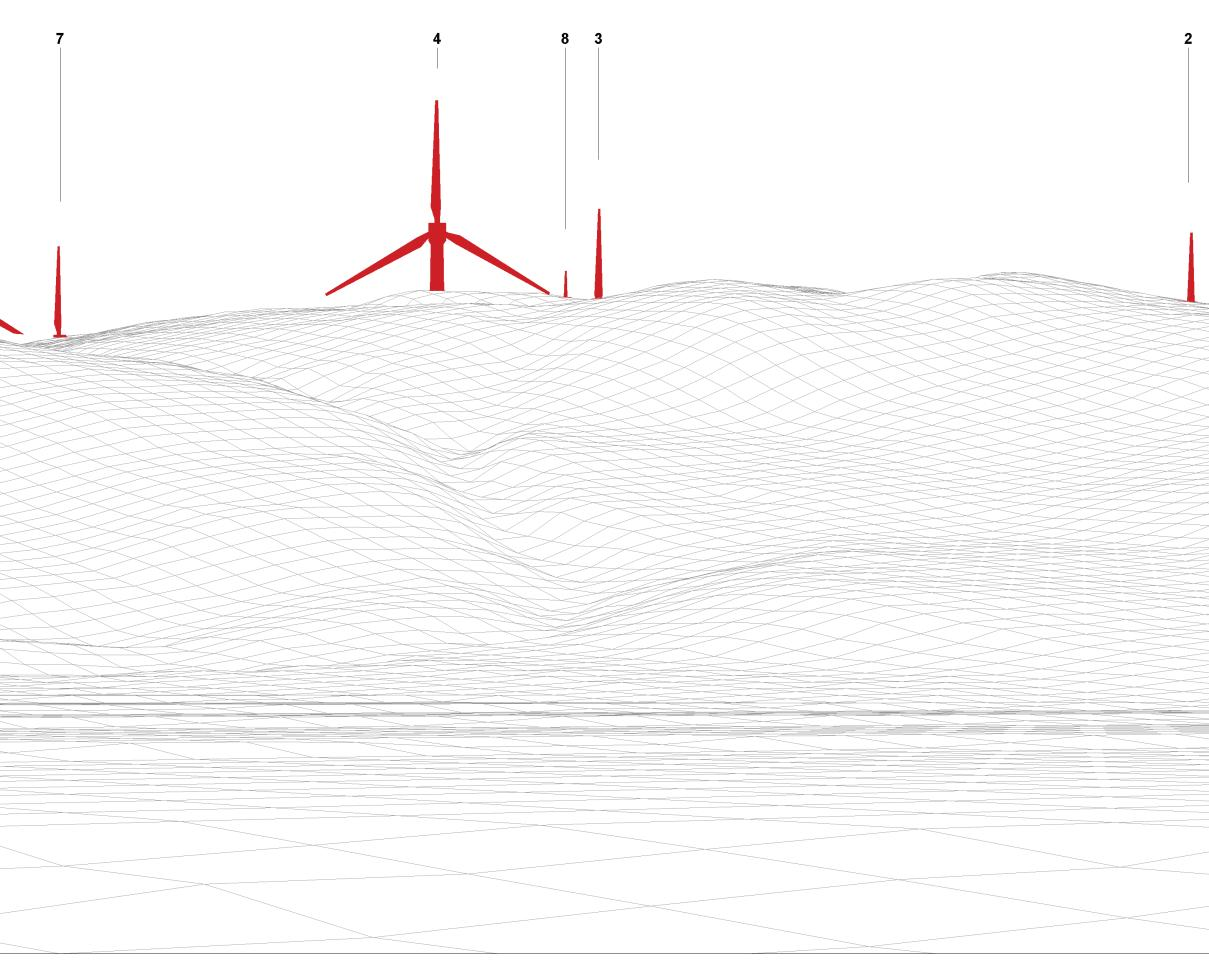


2

View flat at a comfortable arm's length

Figure: 6.3.3 RVAA Viewpoint 1: Craigard Knockcronal © Crown copyright, All rights reserved (2021). Licence number 0100031673

Wireline drawing			
	T T T		



View flat at a comfortable arm's length

Figure: 6.3.4 RVAA Viewpoint 2: Craigencallie Cottage

 OS reference:
 238251 E

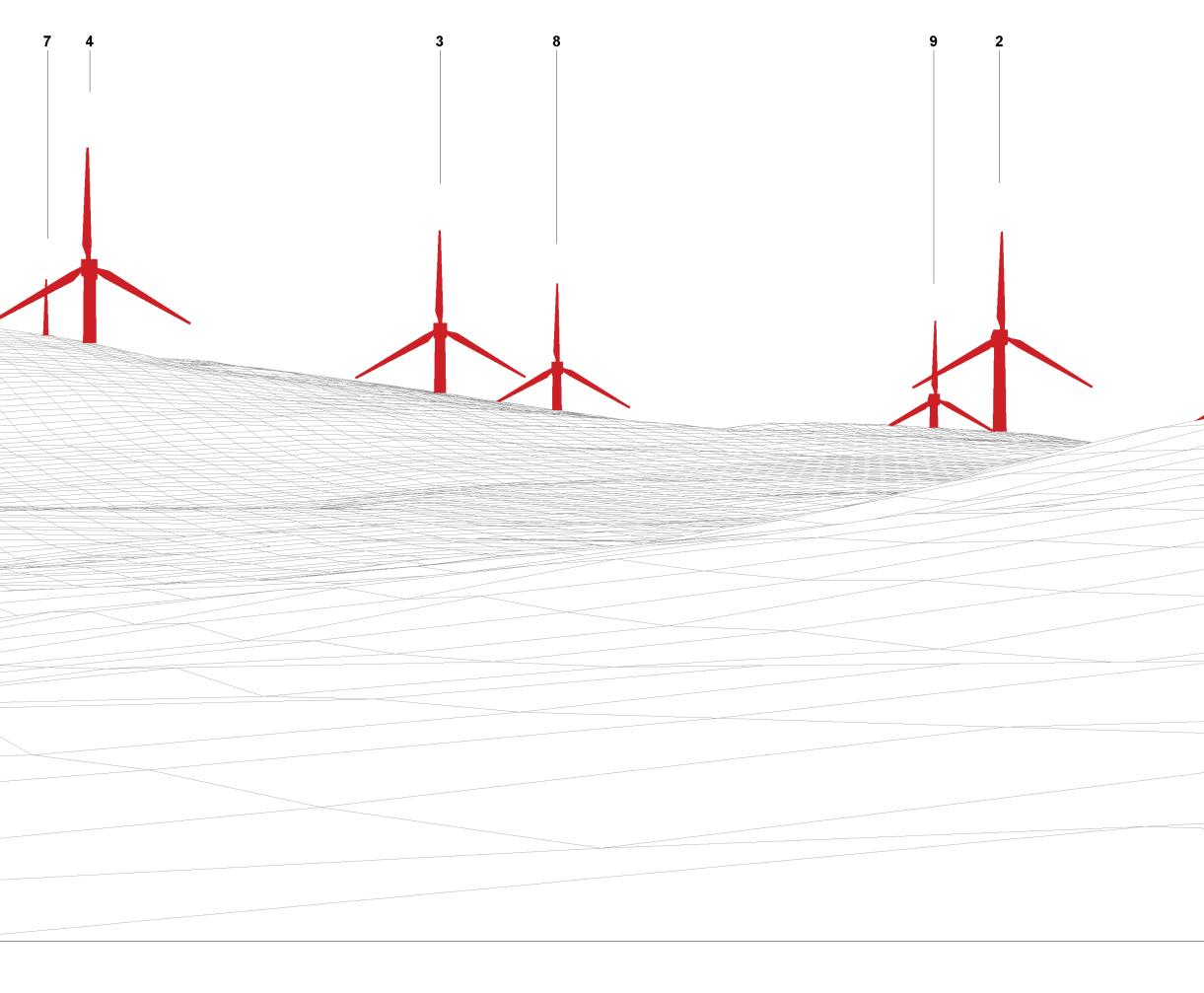
 Eye level:
 127 m AOI

 Direction of view:
 197.5°

 Nearest turbine:
 2.02 km

238251 E 599611 N 127 m AOD

Horizontal field of view:53.5° (planar projection)Principal distance812.5 mmPaper size:841 x 297 mmCorrect printed image size:820 x 260 mm



View flat at a comfortable arm's length

Figure: 6.3.5 RVAA Viewpoint 3: Dalmorton Farm

 OS reference:
 238251 E

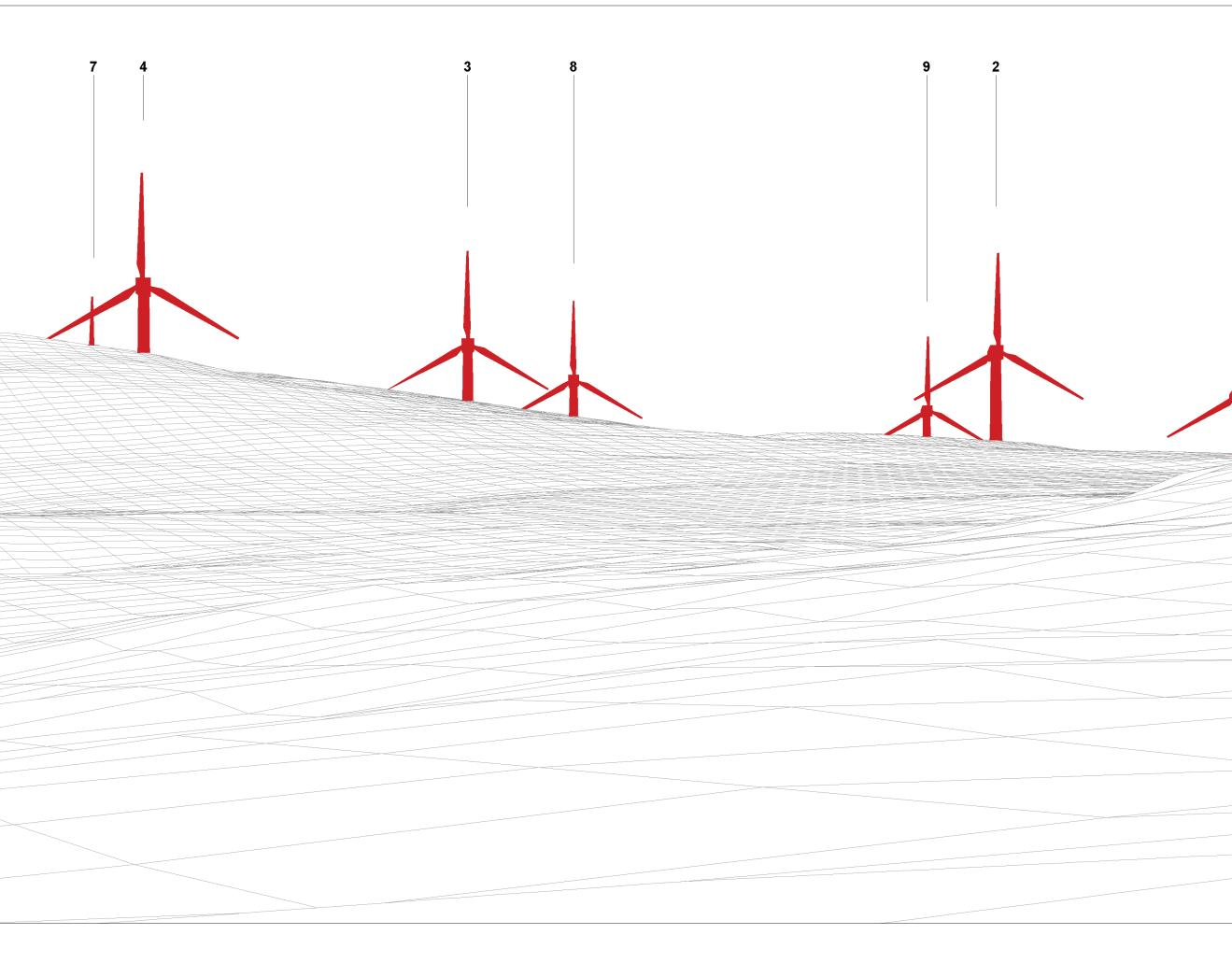
 Eye level:
 125.8 m A

 Direction of view:
 198°

 Nearest turbine:
 2.03 km

238251 E 601901 N 125.8 m AOD

Horizontal field of view:53.5° (planar projection)Principal distance812.5 mmPaper size:841 x 297 mmCorrect printed image size:820 x 260 mm



View flat at a comfortable arm's length

Figure: 6.3.6 RVAA Viewpoint 4: Dalmorton House

Wireline drawing

 OS reference:
 238250 E

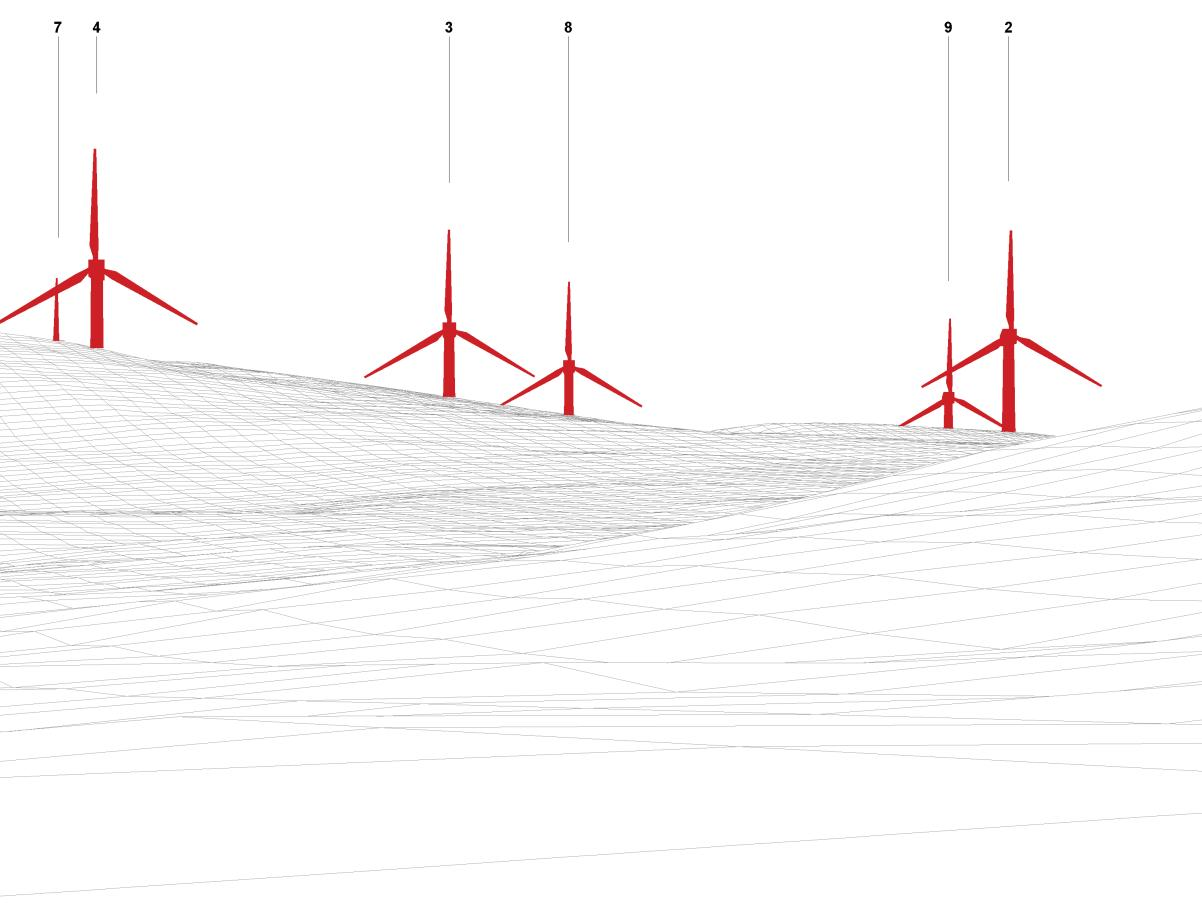
 Eye level:
 126.6 m A

 Direction of view:
 197°

 Nearest turbine:
 2.06 km

238250 E 601933 N 126.6 m AOD

Horizontal field of view:53.5° (planar projection)Principal distance812.5 mmPaper size:841 x 297 mmCorrect printed image size:820 x 260 mm



1	
	-
	7
	3
	_
	7
	1
	1
	-
	_
	-
	2
	-
	7
	1
	1 11

View flat at a comfortable arm's length

Figure: 6.3.7 RVAA Viewpoint 5: 2 Dalmorton Cottage Knockcronal

6

 OS reference:
 239040

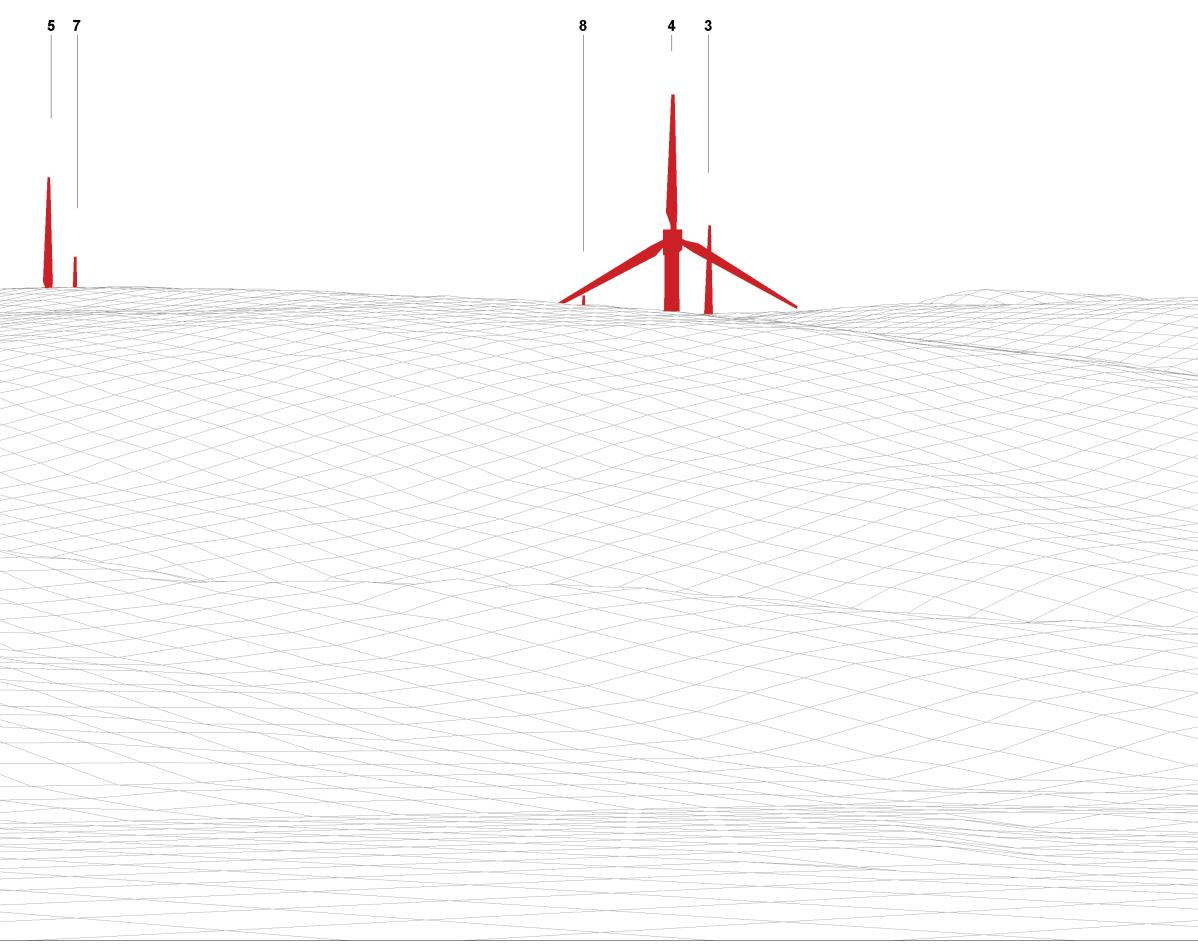
 Eye level:
 129.7 r

 Direction of view:
 220°

 Nearest turbine:
 1.69 km

239040 E 601113 N 129.7 m AOD 1.69 km

Horizontal field of view:53.5° (planar projection)Principal distance812.5 mmPaper size:841 x 297 mmCorrect printed image size:820 x 260 mm



View flat at a comfortable arm's length

2

Figure: 6.3.8 RVAA Viewpoint 6: Genoch Knockcronal © Crown copyright, All rights reserved (2021). Licence number 0100031673

 OS reference:
 239052 E


 Eye level:
 138.4 m A

 Direction of view:
 226°

 Nearest turbine:
 1.49 km

239052 E 600792 N 138.4 m AOD

Horizontal field of view:53.5° (planar projection)Principal distance812.5 mmPaper size:841 x 297 mmCorrect printed image size:820 x 260 mm



\prec \prec \prec \prec	
\checkmark \checkmark \checkmark \checkmark \land	\prec \checkmark \checkmark \land
	\prec \prec \checkmark \checkmark
	View flat at a comfortable arm's length
	-
	Figure: 6.3.9

RVAA Viewpoint 7: Genoch Cottage

6 5 7

 OS reference:
 23812

 Eye level:
 141.4

 Direction of view:
 197°

 Nearest turbine:
 1.66 km

238126 E 601555 N 141.4 m AOD 1.66 km

Horizontal field of view:53.5° (planar projection)Principal distance812.5 mmPaper size:841 x 297 mmCorrect printed image size:820 x 260 mm

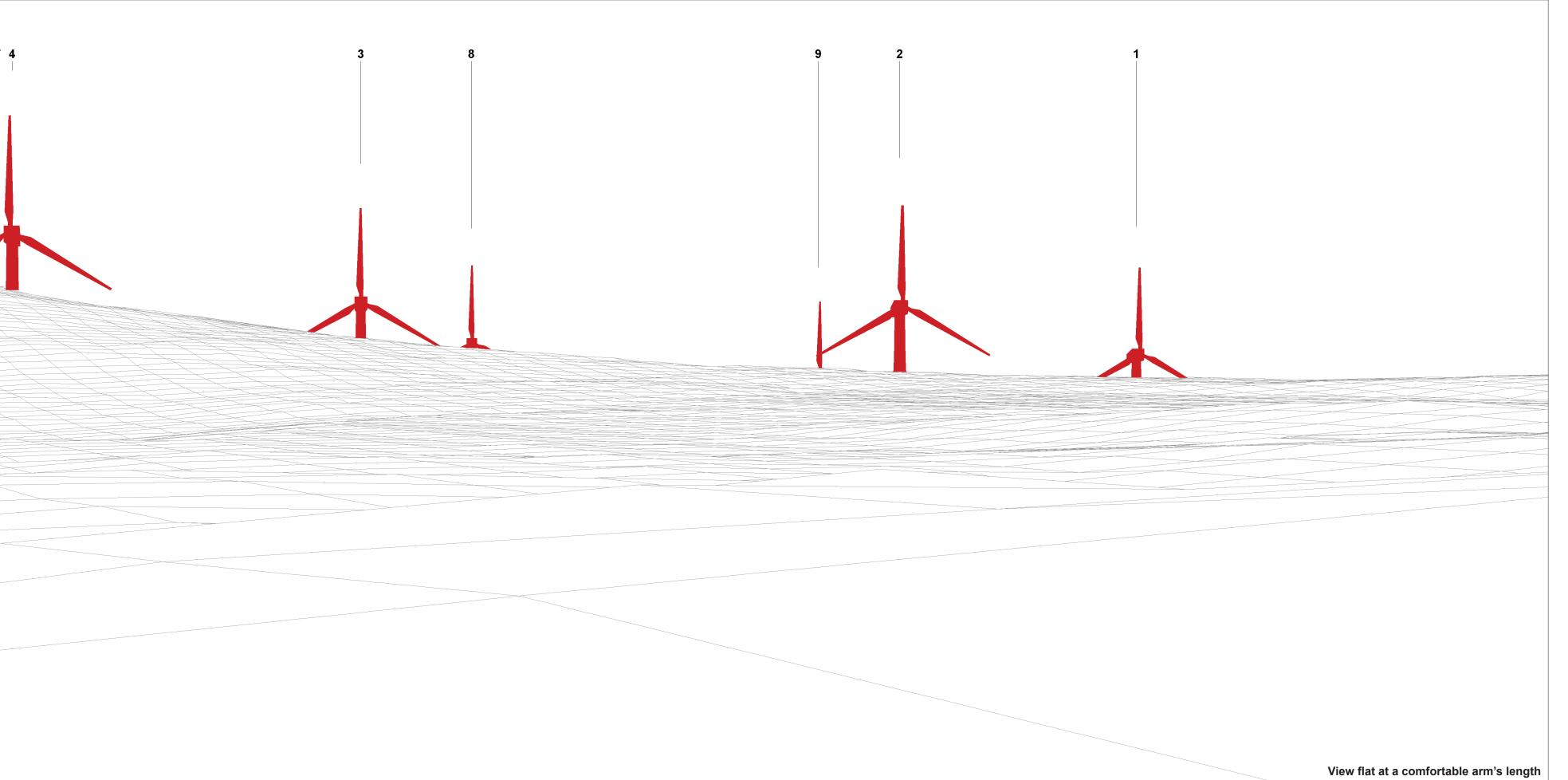


Figure: 6.3.10 RVAA Viewpoint 8: Glenlinn Cottage

Knockcronal © Crown copyright, All rights reserved (2021). Licence number 0100031673

6 4 5	7
Wireline drawing	

OS reference: 237281 Eye level: 192.9 r Direction of view: 177° Nearest turbine: 1.53 km

237281 E 601390 N 192.9 m AOD 1.53 km

Horizontal field of view:53.5° (planar projection)Principal distance812.5 mmPaper size:841 x 297 mmCorrect printed image size:820 x 260 mm

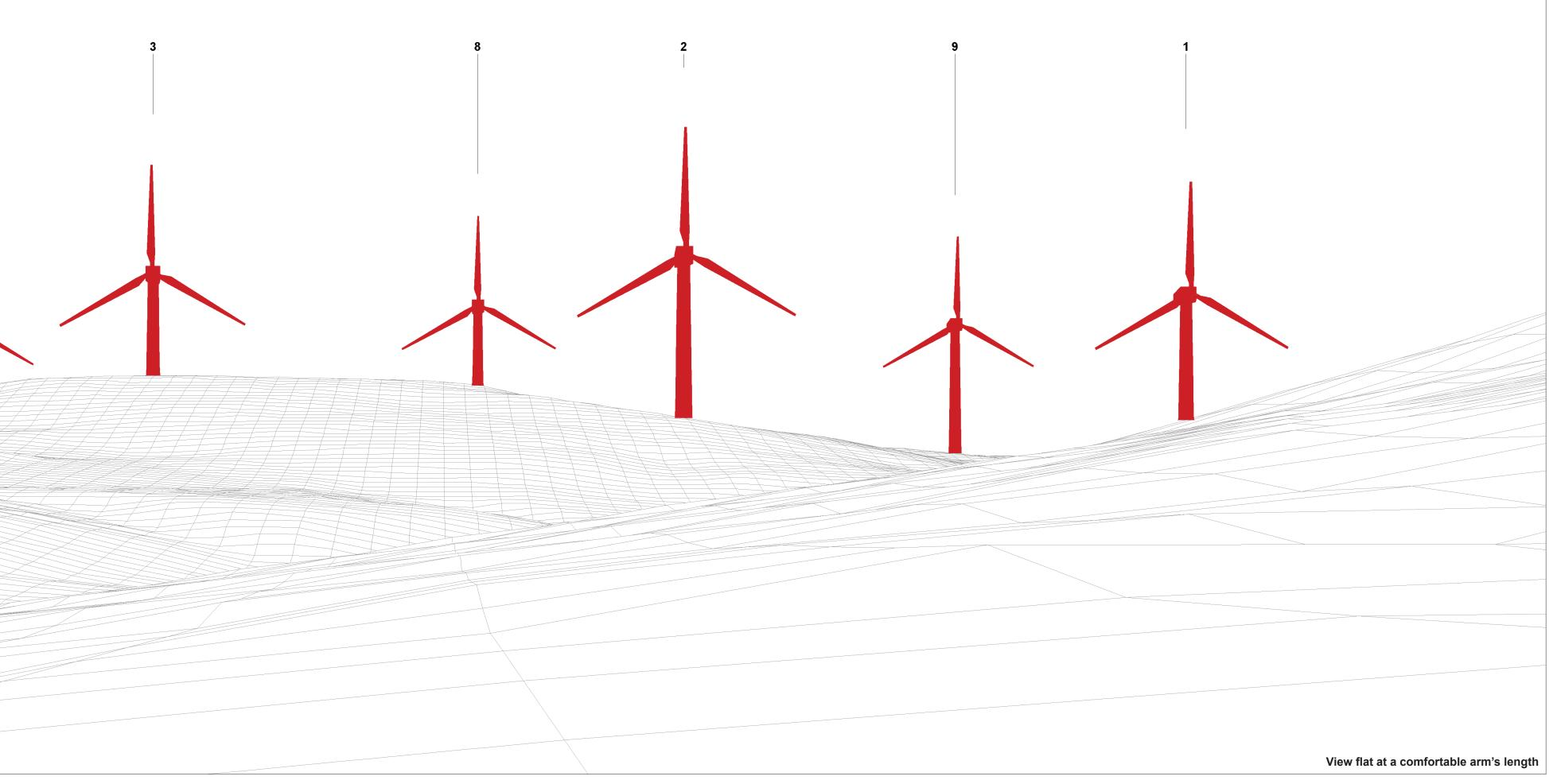


Figure: 6.3.11 RVAA Viewpoint 9: Knockskae

Knockcronal

 OS reference:
 238158 E


 Eye level:
 165.5 m A

 Direction of view:
 200.5°

 Nearest turbine:
 1.32 km

238158 E 601208 N 165.5 m AOD


Horizontal field of view:53.5° (planar projection)Principal distance812.5 mmPaper size:841 x 297 mmCorrect printed image size:820 x 260 mm



View flat at a comfortable arm's length

Figure: 6.3.12 RVAA Viewpoint 10: Linfairn Knockcronal © Crown copyright, All rights reserved (2021). Licence number 0100031673

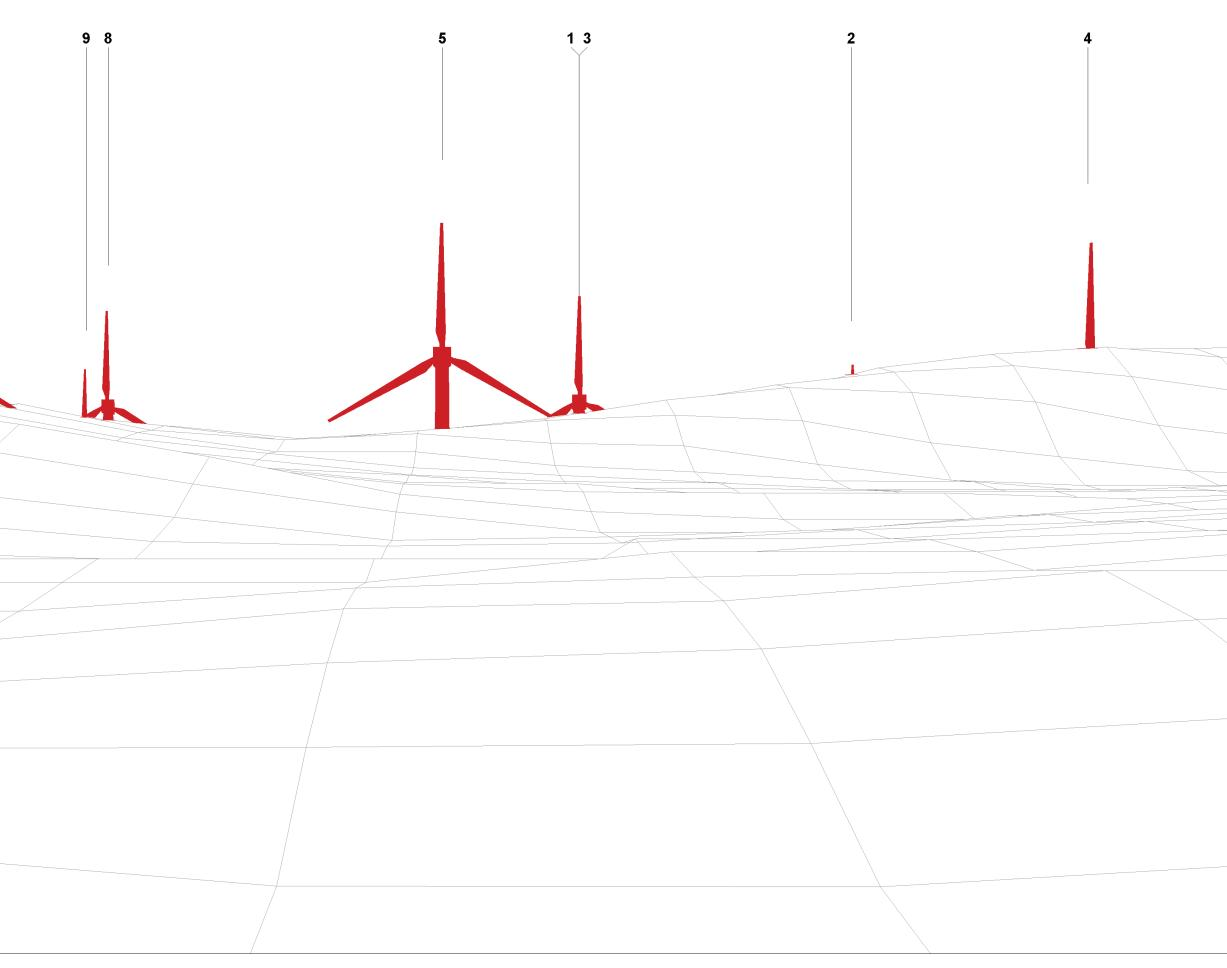
OS reference:	238183 E 601658 N	Horizontal field of view:	53.5° (planar projection) 812.5 mm	
Wireline drawing				
	/			
		/		
	1111	TTTTT		
1411	THAT			
	HAR			
	~			
			1	
			0	j j



View flat at a comfortable arm's length

Figure: 6.3.13 RVAA Viewpoint 1: Pullmullan Cottage

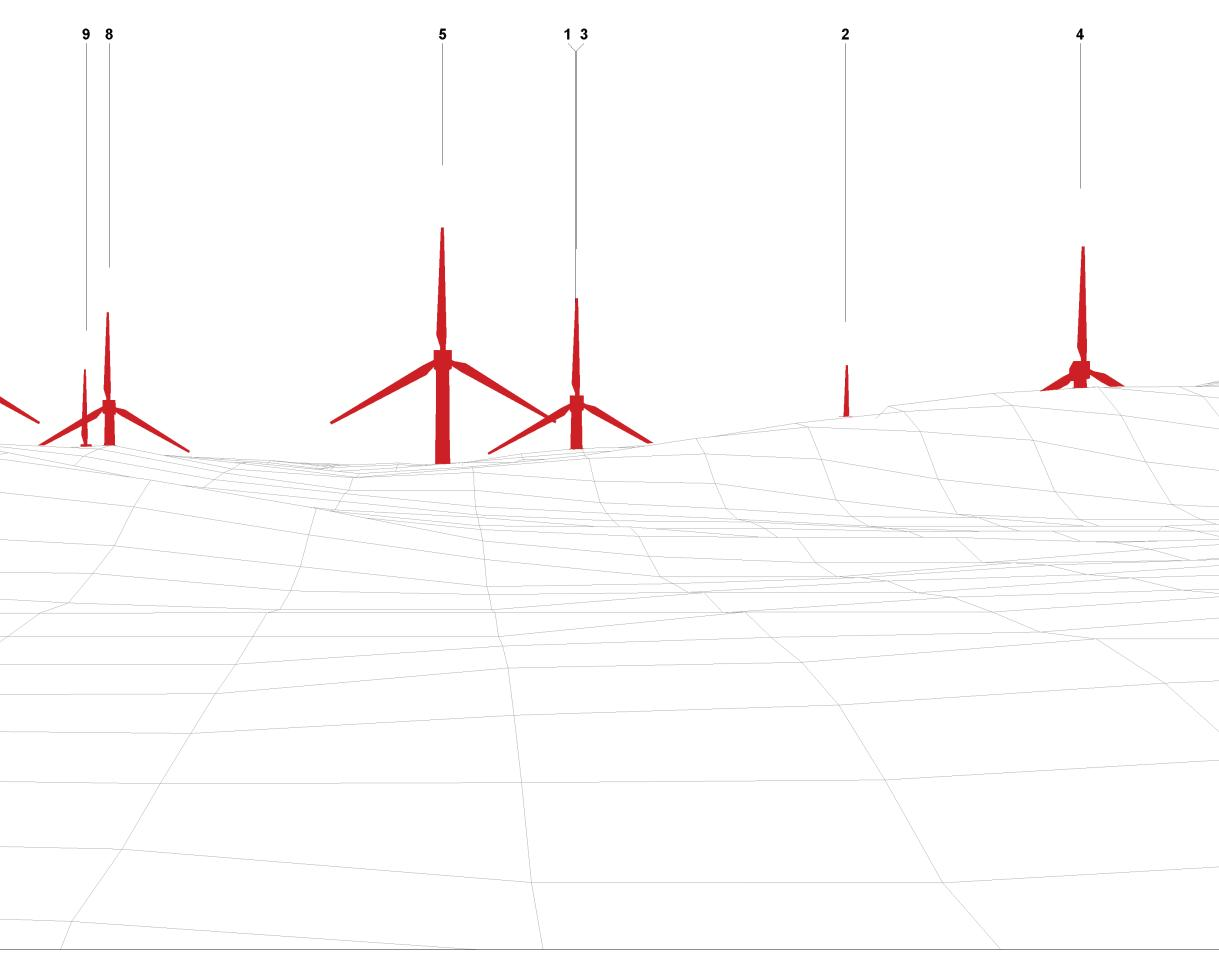
			6 	7
			I	
			1 C C C C C C C C C C C C C C C C C C C	
				1
			L	
				/
ireline drawing				
reference: 239791 E 599523 N e level: 233.4 m AOD	Horizontal field of view:53.5° (planalPrincipal distance812.5 mm	r projection)		
ection of view: 269°	Paper size: 841 x 297 m	m		
arest turbine: 1.64 km	Correct printed image size: 820 x 260 m	m		



View flat at a comfortable arm's length

Figure: 6.3.14 RVAA Viewpoint 12: Tairlaw Toll Cottage

					_
				6	7
				1	
					1
					1
				/	
Wireline drawing					
OS reference:	239815 E 599518 N	Horizontal field of view:	53.5° (planar projection)		
Eye level:	235.6 m AOD	Principal distance	53.5° (planar projection) 812.5 mm		
Direction of view:	269° 1.66 km	Paper size: Correct printed image size:	841 x 297 mm		
Nearest turbine:	1.00 KIII	Correct printed image size:	820 x 260 mm		



View flat at a comfortable arm's length

Figure: 6.3.15 RVAA Viewpoint 13: Tairlaw Toll House

	9

 OS reference:
 240023 E


 Eye level:
 269.1 m A

 Direction of view:
 296.5°

 Nearest turbine:
 2.02 km

240023 E 598251 N 269.1 m AOD

Horizontal field of view:53.5° (planar projection)Principal distance812.5 mmPaper size:841 x 297 mmCorrect printed image size:820 x 260 mm



View flat at a	comfortable	arm's	length
view mat at a	0011110110010		longui

Figure: 6.3.16 RVAA Viewpoint 14: Tallyminnoch Knockcronal