

Loch Liath Wind Farm for Loch Liath Wind Farm Ltd



Figure: 6.15 VP2: Meall Fuar-mhonaidh

Site boundary

Turbine

Viewpoint

27° Field of View

39.6° Field of View

65.5° Field of View

AOD: 697 m E: 245705 N: 822209 Nearest Loch Liath Turbine: 4 Distance to nearest turbine: 7.11 km

The viewpoint is located on the western cairn of Meall Fuar-mhonaidh and can be accessed from the minor road leading from the A82 to Bunloit. From the car park at the end of the road, follow the footpath south-west, west, then south-west to the summit.



Extent of 50mm single frame used to construct panorama



OS reference: Distance to nearest turbine: 7.11 km

245705E 822209N

Camera:

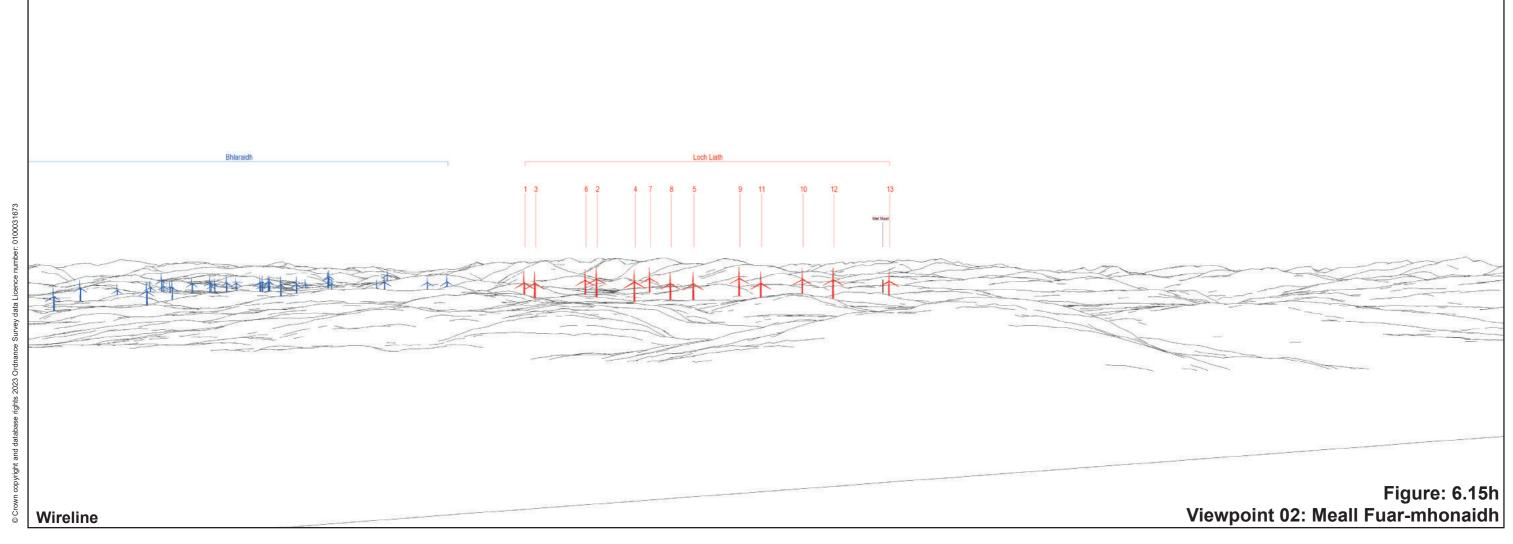
Nikon D750

Focal Length: 50mm Camera height: 1.5m 50mm vertical (27°) x 28mm horizontal (65.5°)

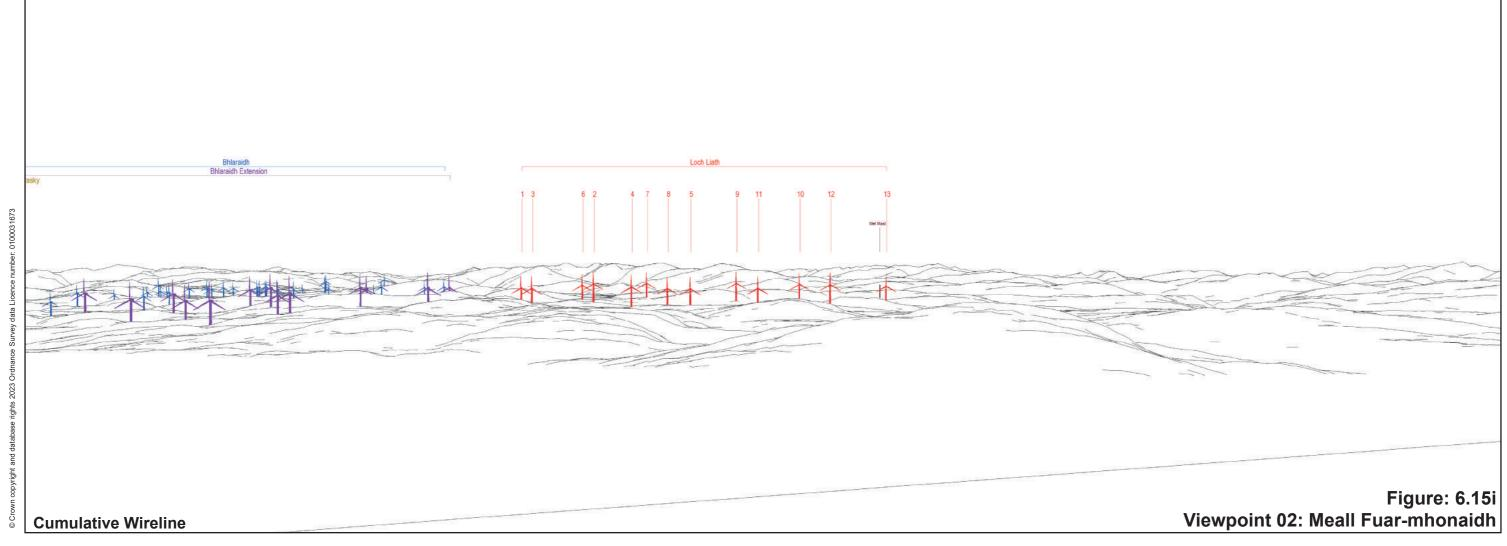
Photography Date: 30/10/2019 Photography Time: 13:32:00

The images contained on this page and the following page are not representative of scale and distance from the actual viewpoint and show the wind farm development in its wider landscape context only.









## IMAGE FOR VISUAL IMPACT ASSESSMENT



OS reference: 245705E 822209N Distance to nearest turbine: 7.11 km

Camera: Focal Length: 50mm Camera height: 1.5m

Nikon D750

Photography Date: 30/10/2019 Photography Time: 13:32:00

Loch Liath Wind Farm Figure: 6.15j Viewpoint 02: Meall Fuar-mhonaidh

## IMAGE FOR VISUAL IMPACT ASSESSMENT




OS reference: 245705l Distance to nearest turbine: 7.11 km

245705E 822209N

Camera: Nikon D750 Focal Length: 75mm Camera height: 1.5m Photography Date: 30/10/2019 Photography Time: 13:32:00 Loch Liath Wind Farm Figure: 6.15k Viewpoint 02: Meall Fuar-mhonaidh

## IMAGE FOR VISUAL IMPACT ASSESSMENT



OS reference: 245705E 822209N Distance to nearest turbine: 7.11 km

Camera: Nikon D750 Focal Length: 75mm Camera height: 1.5m Photography Date: 30/10/2019 Photography Time: 13:32:00 Loch Liath Wind Farm
Figure: 6.151
Fuar-mhonaidh