

Loch Liath Wind Farm for Loch Liath Wind Farm Ltd



Figure: 6.23 VP10: Creag Dhubh

Site boundary

Turbine

Dusk viewpoint

/ 27° Field of View

39.6° Field of View

\/ 6

65.5° Field of View

AOD: 535 m E: 222497 N: 821647 Nearest Loch Liath Turbine: 7

Distance to nearest turbine: 15.09 km

The viewpoint is located on the secondary summit approximately 250m to east of primary hill summit (539m AOD). The viewpoint can be accessed from the south-east, via the track which passes west from Cougie. Follow the track for approximately 2.1km west from Cougie. Pass north and north-east across the ascending moorland towards the hill summit in the break between blocks of forestry to the north of the track.



Extent of 50mm single frame used to construct panorama



OS reference: Distance to nearest turbine: 15.09 km

222497E 821647N

Nikon D750

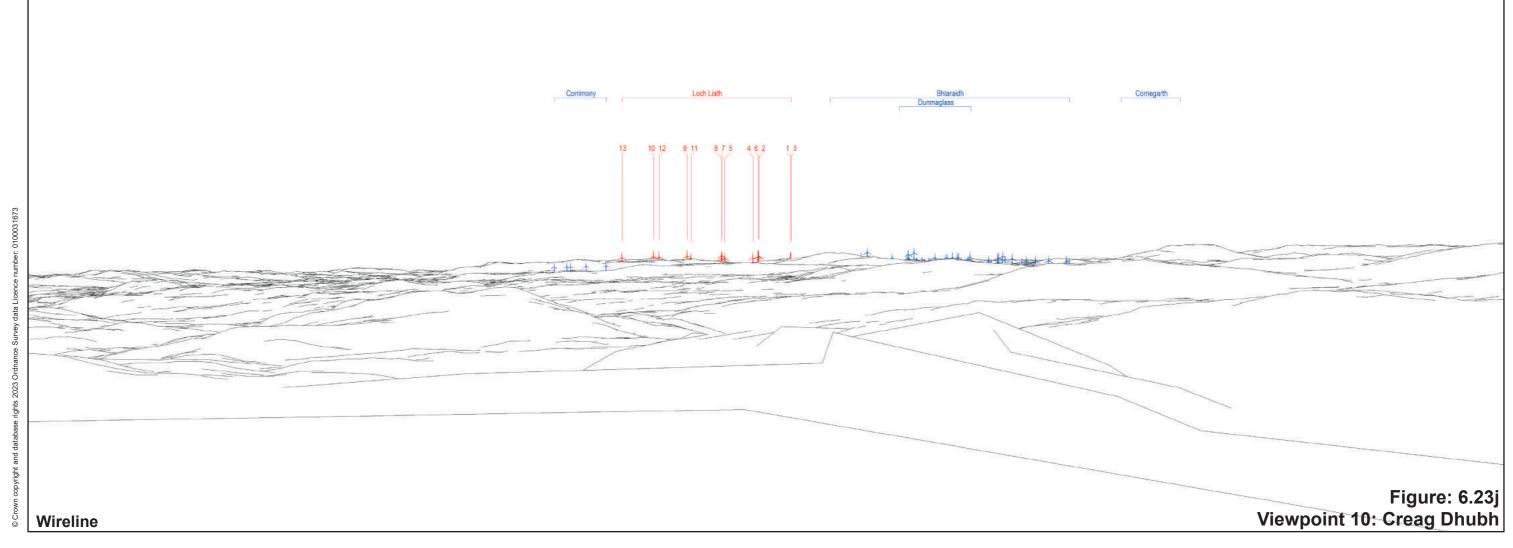
Camera: Nikon Focal Length: 50mm Camera height: 1.5m 50mm vertical (27°) x 28mm horizontal (65.5°)

Photography Date: 07/03/2022 Photography Time: 17:04:00

The images contained on this page and the following page are not representative of scale and distance from the actual viewpoint and show the wind farm development in its wider landscape context only.









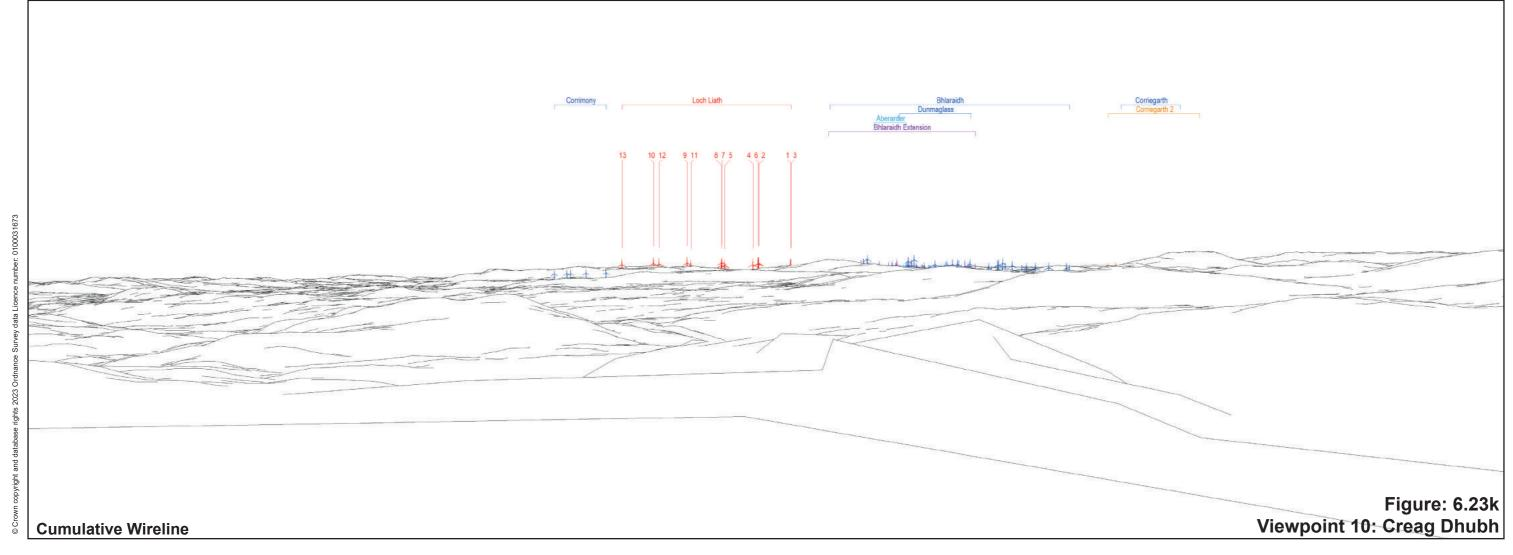


IMAGE FOR VISUAL IMPACT ASSESSMENT



OS reference: Distance to nearest turbine: 15.09 km

222497E 821647N

Camera: Focal Length: 50mm Camera height: 1.5m

Nikon D750

Photography Date: 07/03/2022 Photography Time: 17:04:00

Loch Liath Wind Farm Figure: 6.23I Viewpoint 10: Creag Dhubh

IMAGE FOR VISUAL IMPACT ASSESSMENT




OS reference: 222497E 821647N Distance to nearest turbine: 15.09 km

Camera: Nikon D750 Focal Length: 75mm Camera height: 1.5m

Photography Date: 07/03/2022 Photography Time: 17:04:00 Loch Liath Wind Farm Figure: 6.23m Viewpoint 10: Creag Dhubh

IMAGE FOR VISUAL IMPACT ASSESSMENT



OS reference: 222497E 821647N Distance to nearest turbine: 15.09 km

Camera: Nikon D750 Focal Length: 75mm Camera height: 1.5m

Photography Date: 07/03/2022 Photography Time: 17:04:00