Loch Liath Wind Farm for Loch Liath Wind Farm Ltd



Figure: 6.24 **VP11: Carn na Leitire**

Site boundary

Turbine

Viewpoint

27° Field of View

39.6° Field of View

65.5° Field of View

AOD: 430 m E: 254693 N: 834470

Nearest Loch Liath Turbine: 13 Distance to nearest turbine: 18.88 km

The viewpoint is located on the secondary summit approximately 100m to the south-east of the primary hill summit (434 m AOD). The viewpoint can be accessed from the west, north-west through the Abriachan Forest trails. From the car park at the Abriachan Forest Trust, continue approximately 300m south south-west on the track through forestry before turning south-east onto a forest path. Continue on path to summit.



Extent of 50mm single frame used to construct panorama



OS reference: Distance to nearest turbine:

254693E 834470N 18.88 km

Camera: Nikon Focal Length: 50mm Camera height: 1.5m

Nikon D750

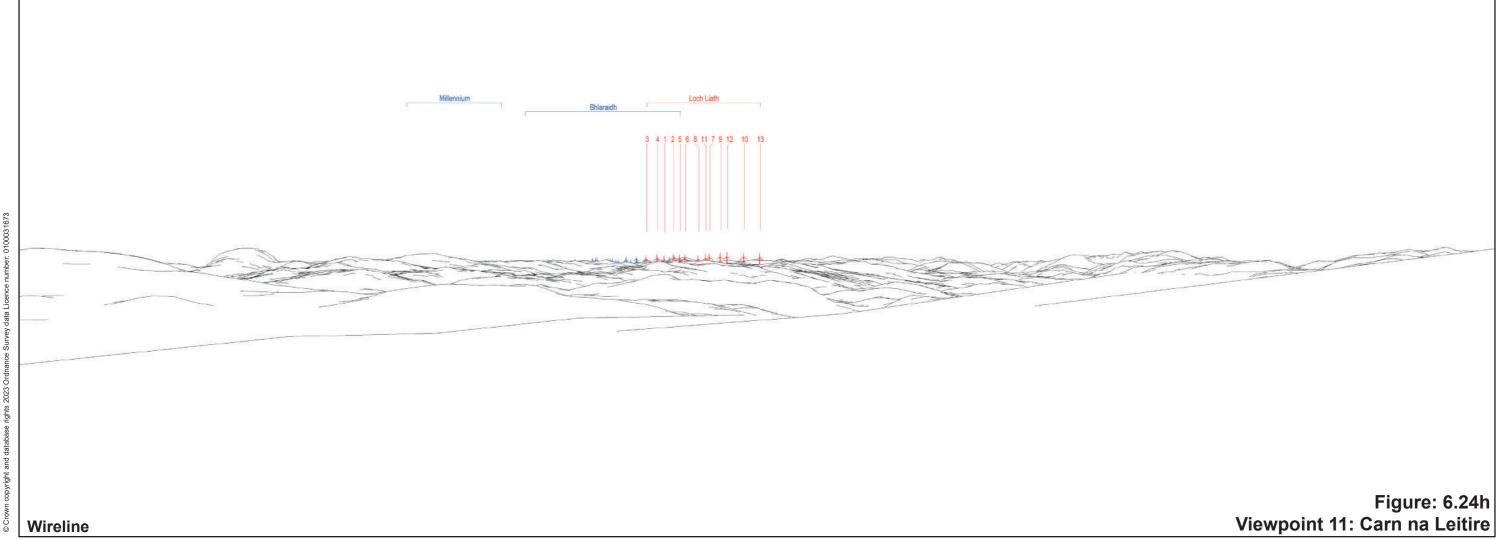
50mm vertical (27°) x 28mm horizontal (65.5°)

Photography Date: 14/04/2021 Photography Time: 08:37:00

The images contained on this page and the following page are not representative of scale and distance from the actual viewpoint and show the wind farm development in its wider landscape context only.












IMAGE FOR VISUAL IMPACT ASSESSMENT



OS reference: Distance to nearest turbine:

254693E 834470N 18.88 km

Camera: Focal Length:

Nikon D750 50mm Camera height: 1.5m

Photography Date: 14/04/2021 Photography Time: 08:37:00

Loch Liath Wind Farm Figure: 6.24j Viewpoint 11: Carn na Leitire

IMAGE FOR VISUAL IMPACT ASSESSMENT




OS reference: Distance to nearest turbine:

254693E 834470N 18.88 km Camera: Nikon Focal Length: 75mm Camera height: 1.5m

Nikon D750 75mm Photography Date: 14/04/2021 Photography Time: 08:37:00 Loch Liath Wind Farm Figure: 6.24k
Viewpoint 11: Carn na Leitire

IMAGE FOR VISUAL IMPACT ASSESSMENT



OS reference: 254693E Distance to nearest turbine: 18.88 km

254693E 834470N

Camera: Nikon D750 Focal Length: 75mm Camera height: 1.5m Photography Date: 14/04/2021 Photography Time: 08:37:00 Loch Liath Wind Farm Figure: 6.24I Viewpoint 11: Carn na Leitire