

Viewpoints

Zone of Theoretical Visibility (ZTV)



1 - 3 tips visible

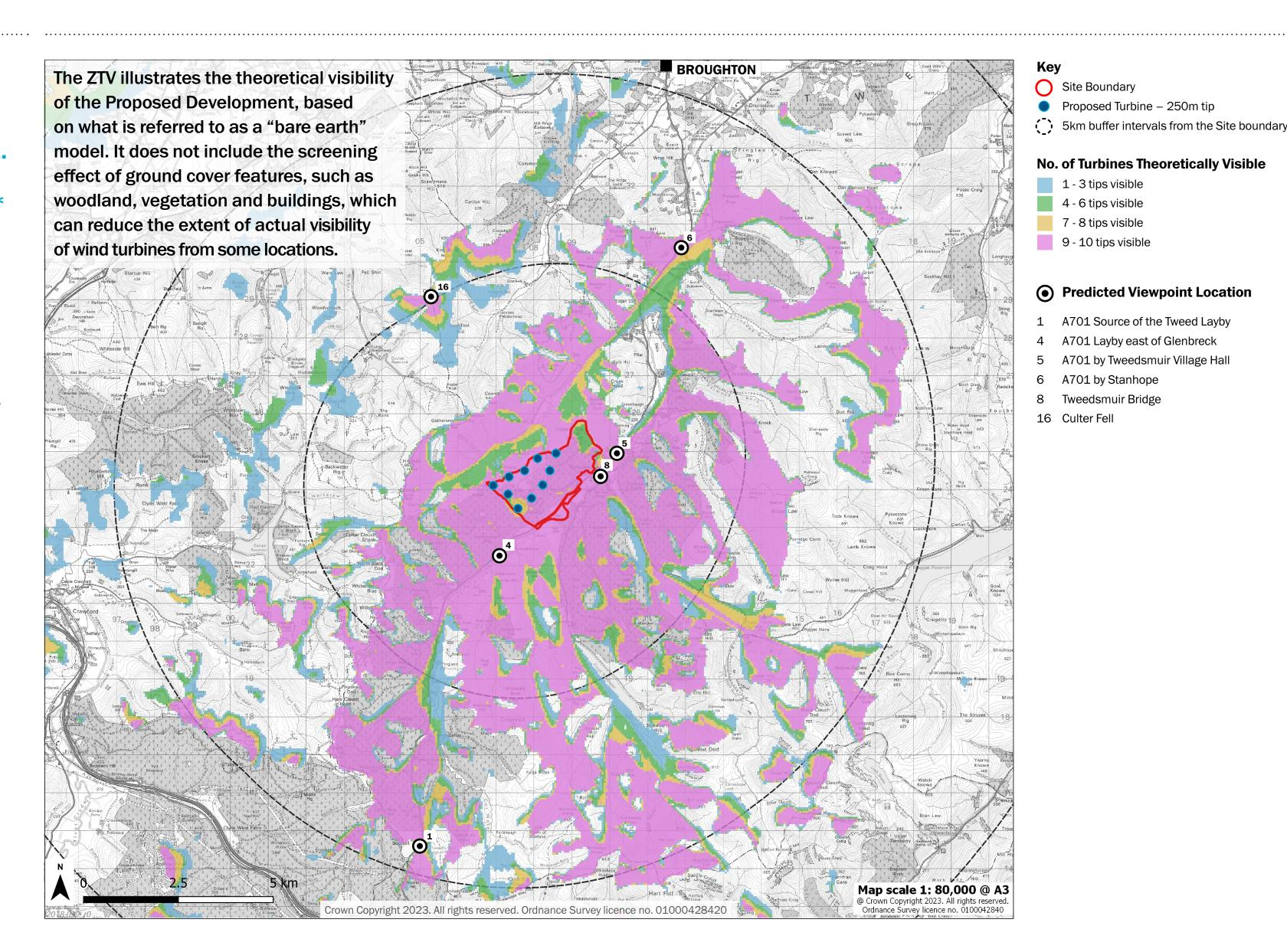
Six visualisations from local viewpoints have been provided to demonstrate how the proposed wind farm could look based on the current proposal of up to 10 turbines up to 250m to blade tip height. These illustrations provide a good representation of the current plans from several local viewpoints.*

We are in the process of agreeing representative viewpoint locations with Scottish Borders Council, Dumfries and Galloway Council, South Lanarkshire Council and NatureScot to ensure the most suitable locations are selected to illustrate any visual effects of the wind farm. As the turbines are over 150m to tip height and will require aviation lighting, night time viewpoint locations are also being agreed.

We will hold another exhibition later this year. We expect the viewpoint locations to be agreed prior to the second exhibition and there will be another opportunity to view a selection of visualisations at that time.

A full set of visualisations for each agreed viewpoint, which includes a baseline photo, a wireline and a photomontage of how the wind farm may look, will be provided as part of the Environmental Impact Assessment Report (EIAR) submitted as part of the application for the wind farm.

* These visualisations are based on photographs taken recently. For the EIAR, photographs will be taken during clear weather conditions as per requirements.



Viewpoint 1: A701 Source of the Tweed Layby



CURRENT VIEW



Viewpoint 1: A701 Source of the Tweed Layby



WIREFRAME

Oliver Forest

Glenkerie

†

Viewpoint 1: A701 Source of the Tweed Layby



PREDICTED VIEW



Viewpoint 4: A701 Layby east of Glenbreck



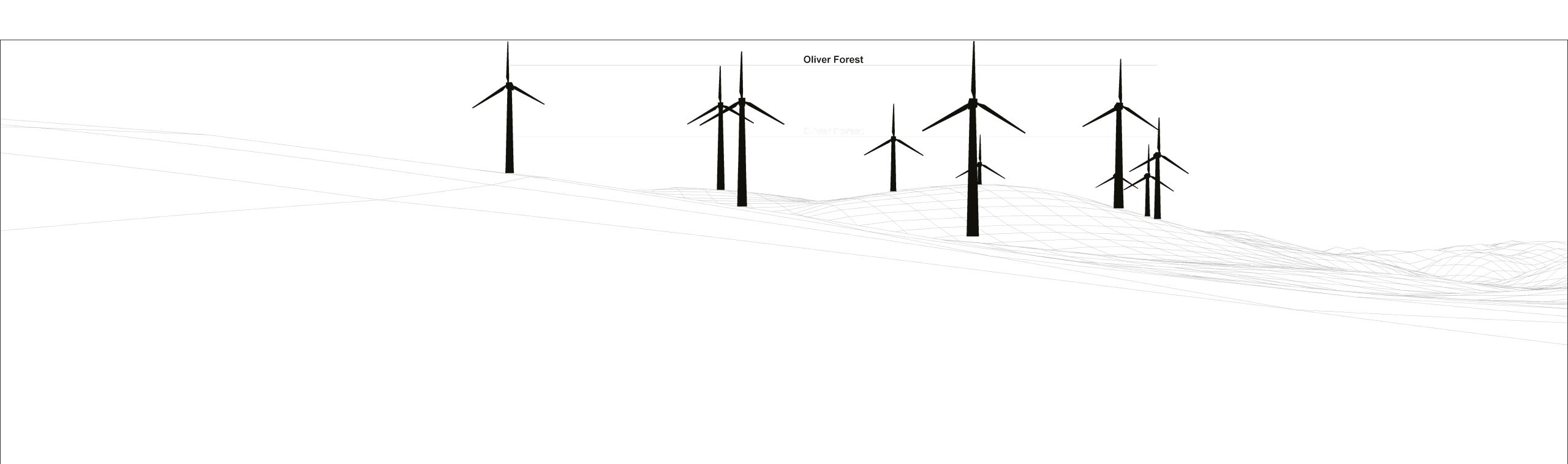
CURRENT VIEW



Viewpoint 4: A701 Layby east of Glenbreck



WIREFRAME



Viewpoint 4: A701 Layby east of Glenbreck




PREDICTED VIEW



Viewpoint 5: A701 by Tweedsmuir Village Hall



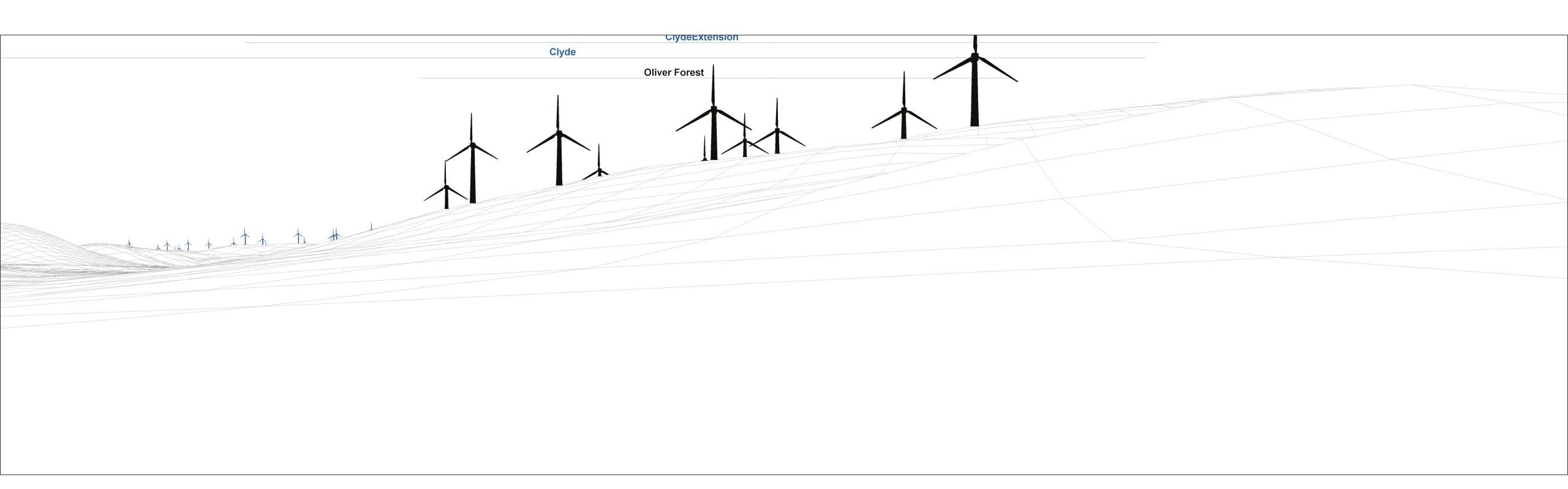
CURRENT VIEW



Viewpoint 5: A701 by Tweedsmuir Village Hall




WIREFRAME



Viewpoint 5: A701 by Tweedsmuir Village Hall



PREDICTED VIEW



Viewpoint 6: A701 by Stanhope



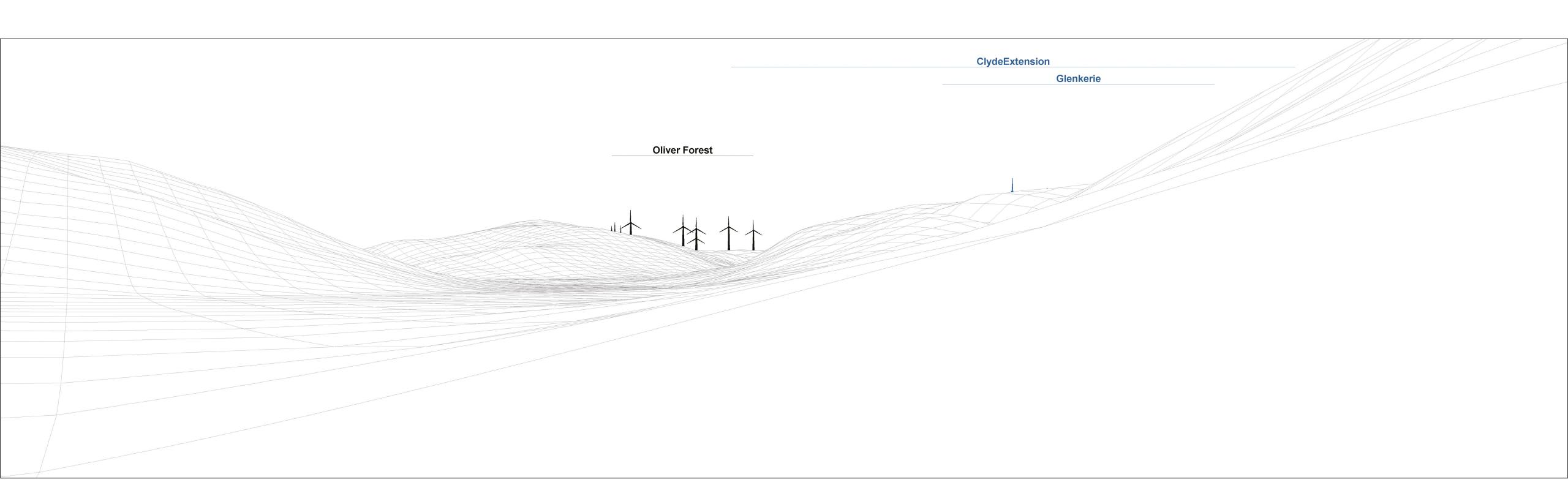
CURRENT VIEW



Viewpoint 6: A701 by Stanhope



WIREFRAME



Viewpoint 6: A701 by Stanhope



PREDICTED VIEW



Viewpoint 8: Tweedsmuir Bridge



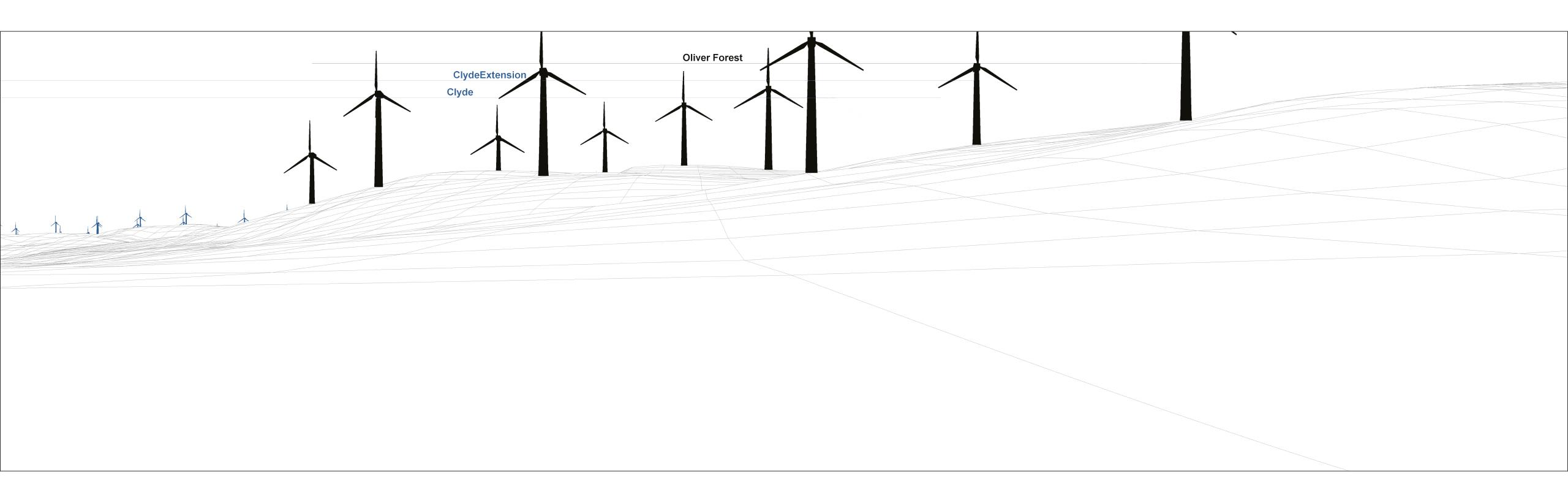
CURRENT VIEW



Viewpoint 8: Tweedsmuir Bridge



WIREFRAME



Viewpoint 8: Tweedsmuir Bridge



PREDICTED VIEW



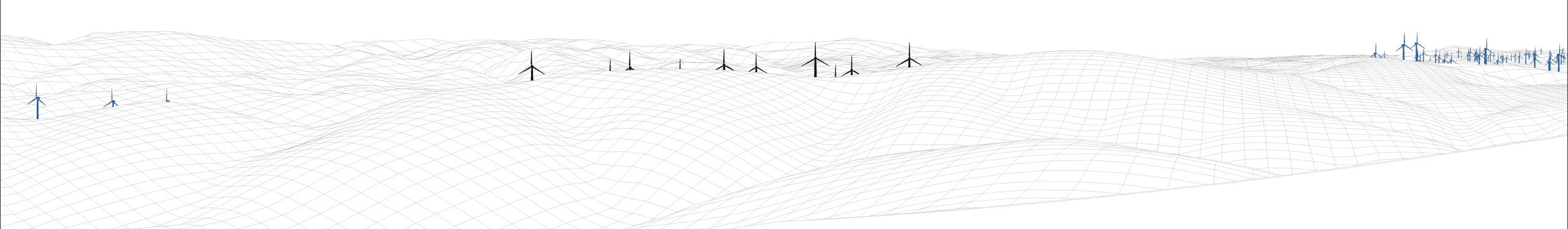
Viewpoint 16: Culter Fell



WIREFRAME*

Glenkerie Oliver Forest

ClydeExtension



^{*} A wireframe is only available from this viewpoint as weather conditions prevented photographs to be taken safely in time for the exhibition. A full set of visuals will be available at the next exhibition and for submission of any future application.