

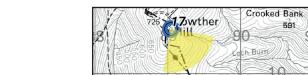


Daer

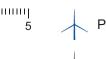
**Rivox** 

**Scoop Hill Community** 

Wireline Drawing







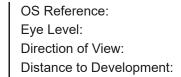












289040 610511 702.46m AOD 145° 22550 m

Horizontal field of view: Principal Distance: Paper Size: Correct printed image size: 820 x 130 mm

90° (cylindrical projection) 522mm 841 x 297 mm

Camera: Lens: Camera Height: Date and Time:


NIKON D610 50mm 1.5m AGL 5/9/2023 14:45 Figure: 7.29b Viewpoint 17: Lowther Hill

Clyde

**Clyde Extension** 


**Whitelaw Brae** 

3456271



Wireline Drawing







NIKON D610 50mm 1.5m AGL 5/9/2023 14:45

Figure: 7.29c Viewpoint 17: Lowther Hill

View flat at a comfortable arm's length







0cm 1 2 3 4 5 5cm guide for printing and viewing

Eye Level: Direction of View:

OS Reference: Distance to Development:

289040 610511 702.46m AOD 55° 22550 m

Horizontal field of view: Principal Distance: Paper Size: Correct printed image size: 820 x 260 mm

53.5° (planar projection) 812.5mm 841 x 297 mm

Camera: Lens: Camera Height: Date and Time:

NIKON D610 50mm 1.5m AGL 5/9/2023 14:45 Figure: 7.29d Viewpoint 17: Lowther Hill