



	Site Boundary	Peat Pro	be Depth (m
	Proposed Turbine Location	¢	0
	Proposed Access Location	÷	0 - 0.5
	Proposed New Access Track	¢	0.5 - 1
	Proposed Upgrade to Existing Track	÷	1 - 1.5
	Proposed Temporary Wind Farm Construction Compound	÷	1.5 - 2
	Proposed Temporary Satellite Construction Compound	÷	2 - 2.5
	Proposed Scottish Power Energy Network (SPEN) and Wind Farm Substation	+ +	2.5 - 3 > 3
	Proposed Scottish Power Energy Network (SPEN) Compound and location for Battery Energy Storage System (BESS)	Peat Dep	oth (m)
	Proposed Hardstanding		0
	Proposed Borrow Pit Search Area		0 - 0.5
Propose	d Recreational Heritage Trail		0.5 - 1
	New Path (Not Suitable for Wheelchairs)		1 - 1.5
	New Path (Wheelchair Accessible)		1.5 - 2
P	Proposed Recreational Heritage Trail Car Park		2 - 2.5
۲	Proposed Watercourse Crossing		2.5 - 3
			> 3

Note:

-Reference figure 10.1.1 for Infrastructure symbology -Turbine and access symbols are not to scale

500 on A3		
400	Metres 800	
М	Version: 1	
	Date: 17/06/2024	

Figure 10.2.5.1

Peat Depth Detailed

Oliver Forest Wind Farm




Ordnance Survey © Crown Copyright 2024. All rights reserved. License number 100034829. Aerial Imagery (2024):Service Layer Credits: Source: Esri, Maxar, Earthstar Geographics, and the GIS User Community



Statkraft





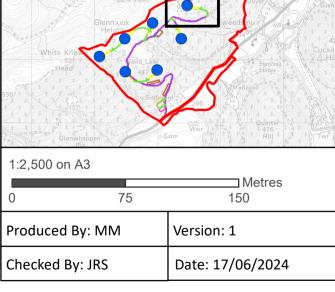
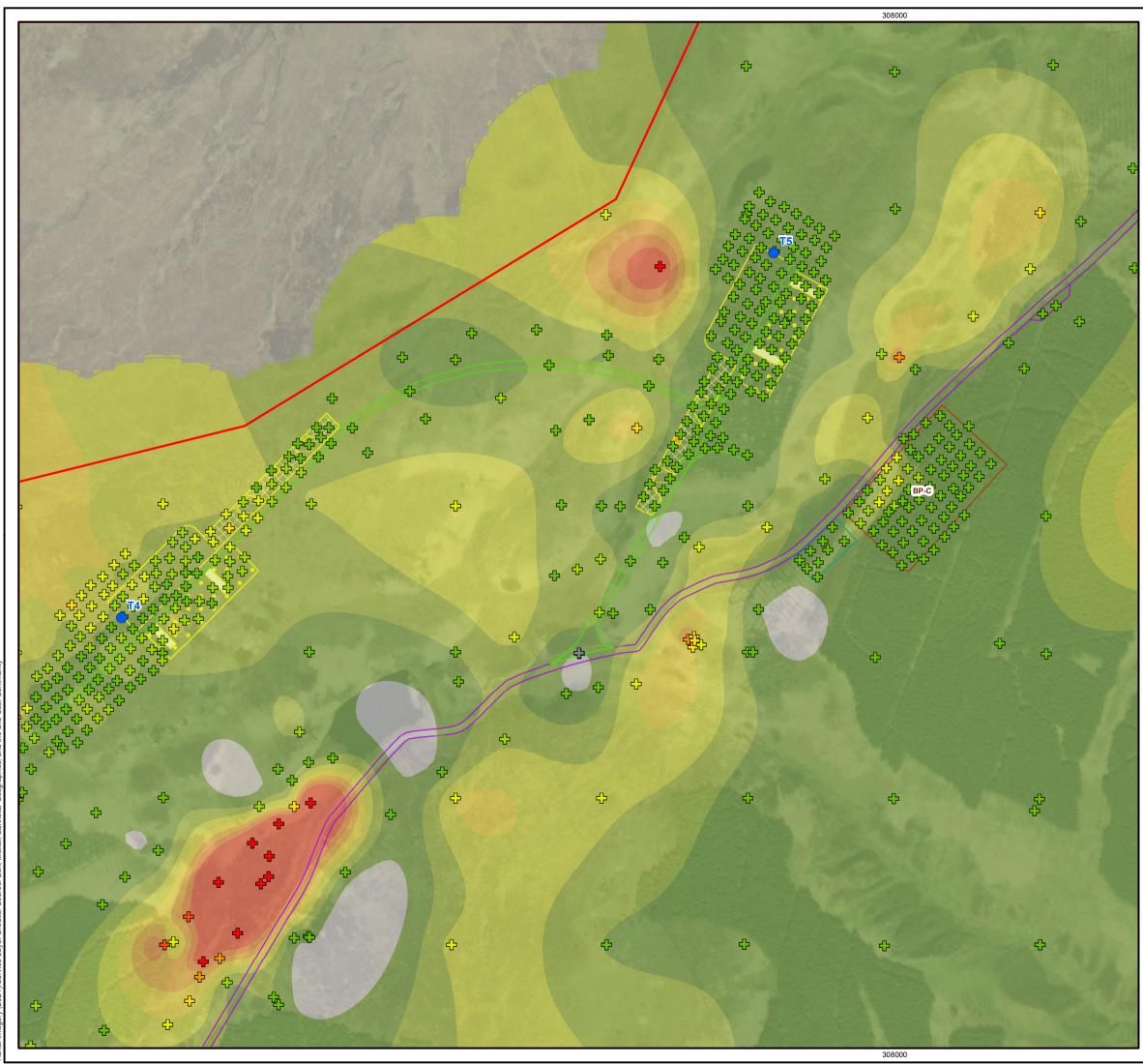


Figure 10.2.5.2

Peat Depth Detailed

Oliver Forest Wind Farm




Ordnance Survey © Crown Copyright 2024. All rights reserved. License number 100034829. Aerial Imagery (2024):Service Layer Credits: Source: Esri, Maxar, Earthstar Geographics, and the GIS User Community



Statkraft





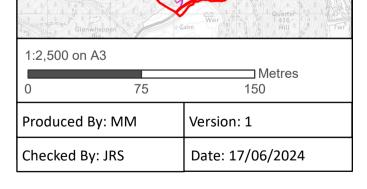
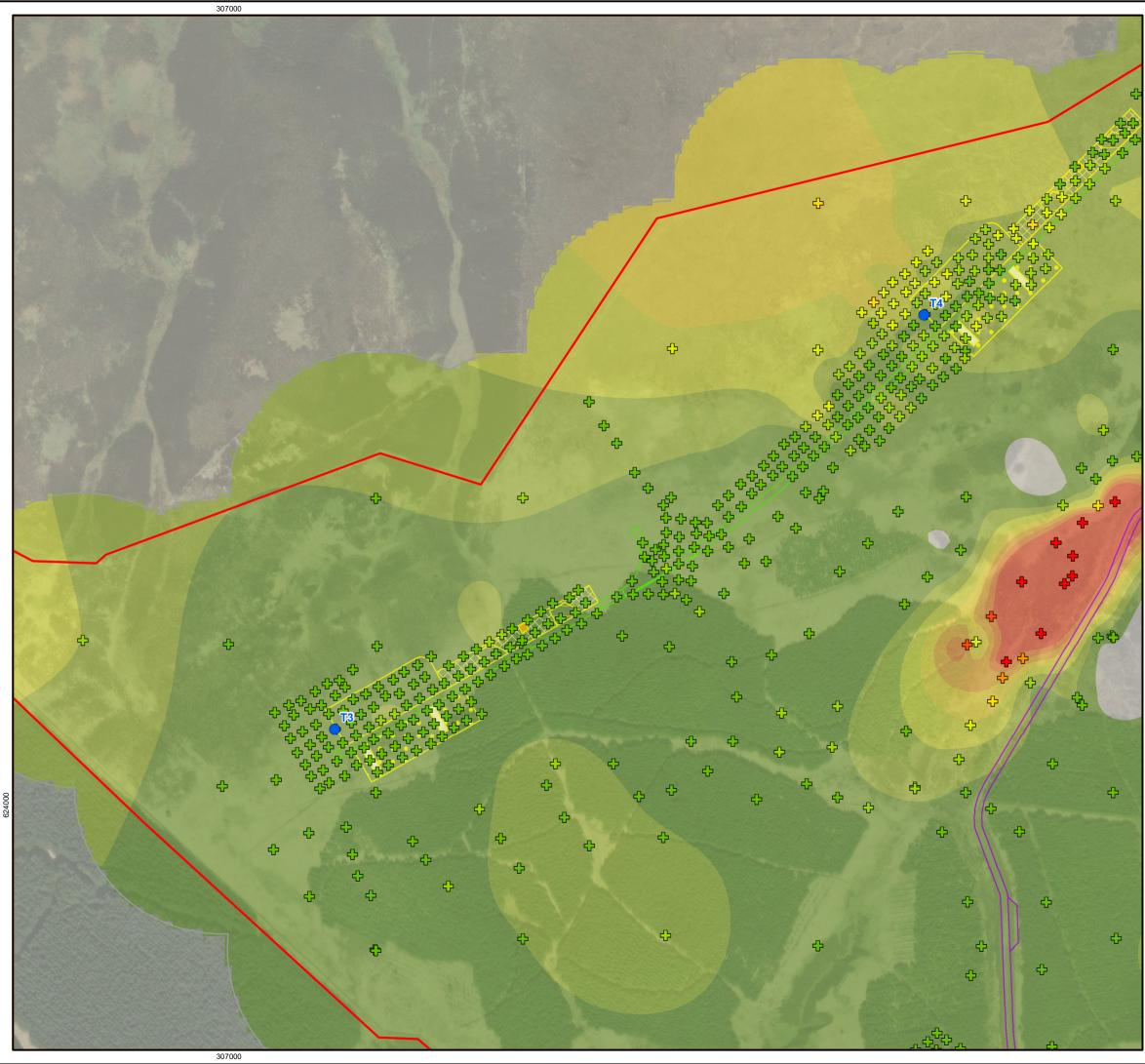


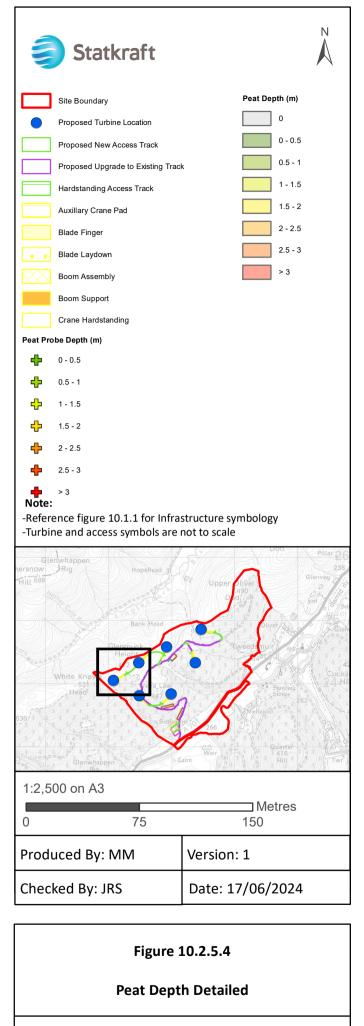
Figure 10.2.5.3

Peat Depth Detailed

Oliver Forest Wind Farm



Ordnance Survey © Crown Copyright 2024. All rights reserved. License number 100034829. Aerial Imagery (2024):Service Layer Credits: Source: Esri, Maxar, Earthstar Geographics, and the GIS User Communi



Oliver Forest Wind Farm

Environmental Impact Assessment Report

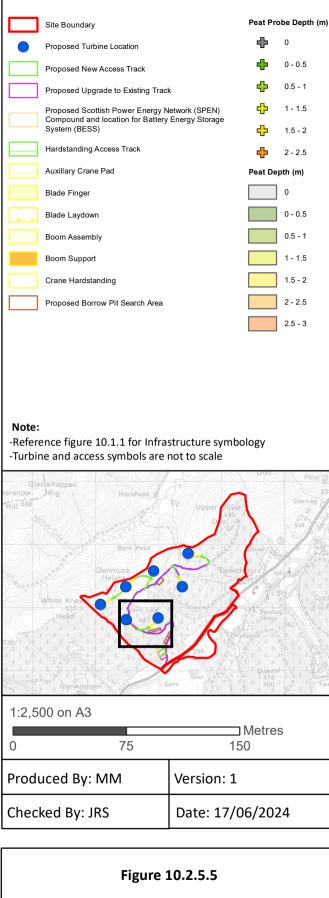
000



Ordnance Survey © Crown Copyright 2024. All rights reserved. License number 100034829. Aerial Imagery (2024);Service Layer Credits: Source: Esti, Maxar, Earthstar Geographics, and the GIS User Com







Peat Depth Detailed

Oliver Forest Wind Farm

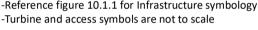




Statkraft







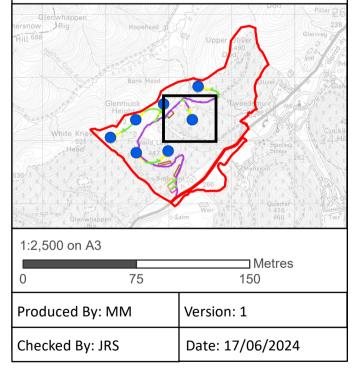
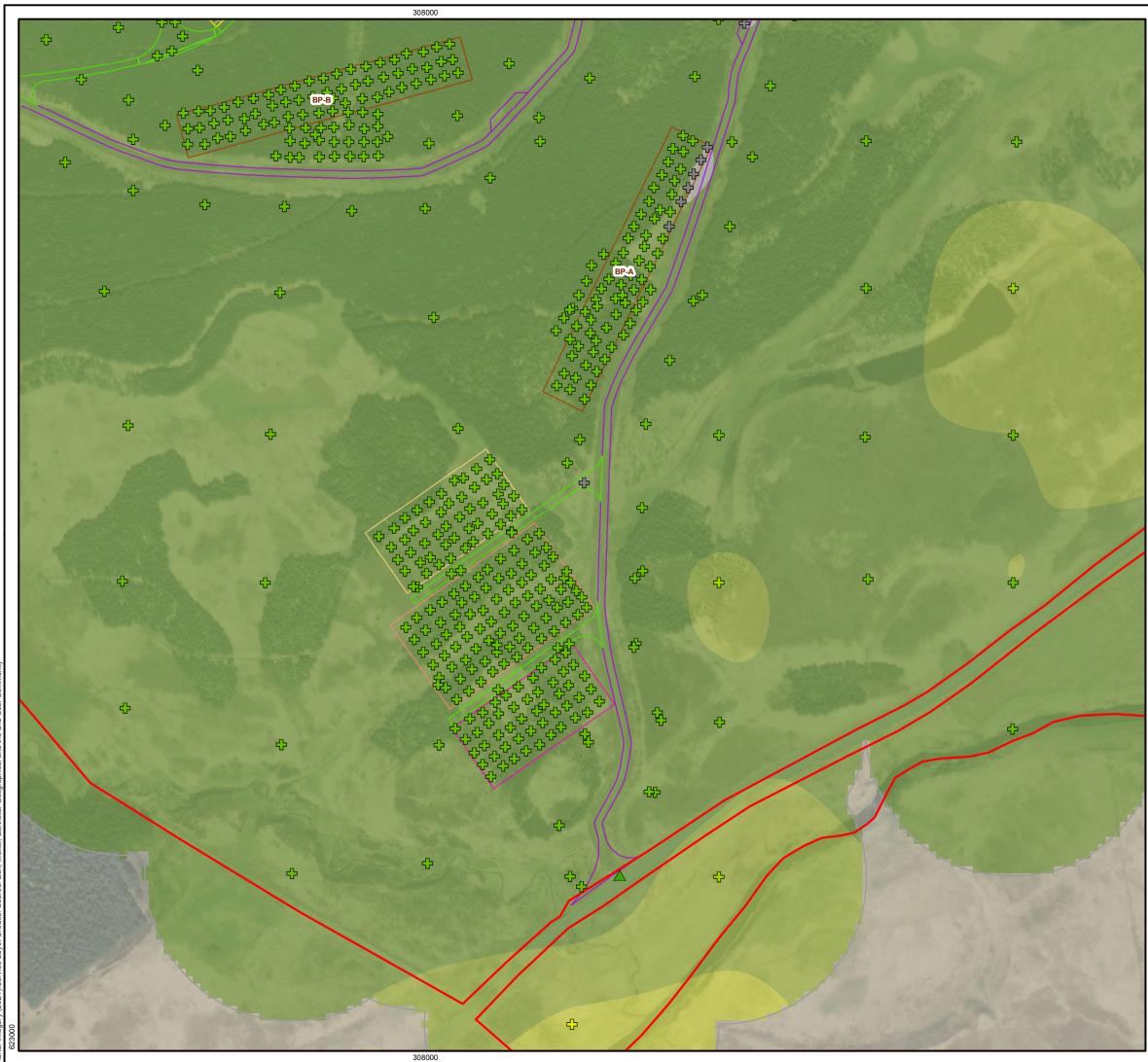


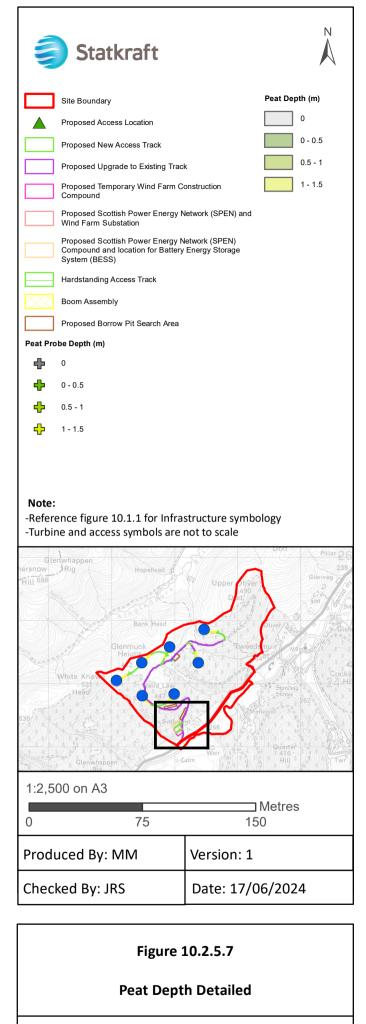
Figure 10.2.5.6

Peat Depth Detailed

Oliver Forest Wind Farm



Ordnance Survey © Crown Copyright 2024. All rights reserved. License number 100034829. Aerial Imagery (2024):Service Layer Credits: Source: Esri, Maxar, Earthstar Geographics, and the GIS User Commu



Oliver Forest Wind Farm